MEMORANDUM

COUNTY OF SAN MATEO PLANNING AND BUILDING DEPARTMENT

DATE: March 14, 2017

TO: Planning Commission

FROM: Camille Leung, Senior Planner

CC: Dennis Aquirre, Project Planner

SUBJECT: Update on Love Project (PLN2015-00152) in Miramar

The Love Project (PLN 2015-00152), which proposes a new single-family residence on 3rd Avenue in Miramar, was placed on the Regular Agenda for the March 8, 2017 Planning Commission meeting, which was subsequently cancelled due to the lack of a quorum. The project has been included on the Regular Agenda for the March 22, 2017 meeting.

Since the release of the staff report, Planning Staff has made minor changes to Condition Nos. 12 and 14. Condition No. 12 has been modified to require the applicant to submit a landscape plan for review and approval by the Community Development Director, prior to issuance of a building permit for the single-family residence. Condition No. 14 has been modified to correct the location of the required construction barrier from the limit of riparian vegetation to the edge of the 30-foot riparian buffer zone. Revised conditions (Attachment A) have been included in report materials sent to the Planning Commission.

Also, in order to confirm the proposed location of the residence relative to the edge of the 30-foot riparian buffer zone, Planning staff has requested the project biologist to mark the edge of the 30-foot riparian buffer zone for the location of this line by the project surveyor on the property survey. A revised survey will be provided to the Planning Commission prior to the March 22, 2017 meeting.

Please feel free to contact myself (650/363-1826; cleung@smcgov.org) or Dennis Aguirre (650/363-1867; daguirre@smcgov.org) if you have questions regarding this project update.

Thank you.

CL:pac - CMLBB0111_WPO.DOCX

COUNTY OF SAN MATEO PLANNING AND BUILDING DEPARTMENT

DATE: March 22, 2017

TO: Planning Commission

FROM: Planning Staff

SUBJECT: EXECUTIVE SUMMARY: Certification of a Re-circulated Initial

Study/Mitigated Negative Declaration (IS/MND) and consideration of a Coastal Development Permit and Design Review to allow construction of a new 1,724 sq. ft., two-story, single-family residence, plus a 400 sq. ft. attached two-car garage, and a 551 sq. ft. Second Unit, on an existing 6,150 sq. ft. legal parcel. The Second Unit requires a staff-level ministerial permit and is not the subject of this review. Arroyo de en Medio Creek is located on a southeast portion of the parcel. The project is appealable to

the California Coastal Commission.

County File Number: PLN 2015-00152 (Love)

PROPOSAL

The applicant, Edward Love, requests approval to construct a new 1,724 sq. ft., two-story, single-family residence, plus a 400 sq. ft. attached two-car garage, and a 551 sq. ft. second unit, on an existing 6,150 sq. ft. legal parcel. The parcel was legally created by a 2007 subdivision (PLN 2007-00533). The project consists of a new two-story residence with three bedrooms, two bathrooms, a two-car garage, and a rear deck, as well as a second unit above the proposed garage. The project site is a vacant lot located on 3rd Avenue, within a general area of developed parcels. The subject site is moderately sloped in topography with undeveloped ruderal uplands. A shallow intermittent stream, Arroyo de en Medio Creek is located on a southeast portion of the parcel. Cabrillo Highway northward, 3rd Avenue southward, and developed parcels to the west bound this parcel. The proposed landscaping consists of native, drought tolerant and non-invasive species.

RECOMMENDATION

That the Planning Commission certify the Re-circulated Initial Study/Mitigated Negative Declaration (IS/MND) and approve the Coastal Development Permit and Design Review, County File Number PLN 2015-00152, based on and subject to the required findings and conditions of approval listed in Attachment A.

SUMMARY

The project was originally scheduled for consideration at the May 25, 2016 Planning Commission meeting, but was continued to a future date upon request from the applicant since additional time was needed to submit an Archaeological Resources Report and address the comments received from the California Coastal Commission (CCC) and Midcoast Community Council (MCCC) relative to the original IS/MND released on May 4, 2016.

The project complies with applicable policies of the County's General Plan and the San Mateo County Local Coastal Program (LCP). Regarding water and wastewater supply, the project site is located in the unincorporated Miramar area where public facilities, services and utilities are available. The project would connect to the Coastside County Water District (CCWD) and the Granada Community Services District (GCSD) for water and wastewater supply, respectively, where both service providers have confirmed adequate capacity to serve the project.

Also, the project complies with LCP policies regarding sensitive habitats. According to a biological assessment prepared by WRA Environmental Consultants, dated January 25, 2016, the site is adjacent to areas of arroyo willow scrubs, which is considered riparian corridor, although no riparian or sensitive habitat exist on-site. The biological assessment recommends that development maintain a 30-foot creek setback which has been included as Mitigation Measure 1 of the IS/MND released on May 4, 2016. As proposed and conditioned, the project complies with riparian setback requirements. The 20-day public review closed on May 24, 2016. Based on comments received, the original IS/MND was revised and the Re-circulated IS/MND was released on January 31, 2017, in order to include the results of the Archaeological Resources Report and address potential issues raised by the California Coastal Commission and the Midcoast Community Council. Issues raised involved potential impacts related to flooding, geologic hazards such as liquefaction, shift in creek channel alignment, and dam failure. The 20-day public review closed on February 20, 2017. No comments were received. The Re-circulated IS/MND finds that the project, as proposed and mitigated, would not result in any significant impacts to the environment. Mitigation measures have been included as project conditions of approval in Attachment A of the staff report.

The Coastside Design Review Committee (CDRC) considered the project at the July 9, 2015 and August 13, 2015 meetings and determined that the project complies with applicable Design Review Standards and recommended project approval. The CDRC found that the project, as designed and conditioned, complements the dominant style of the neighborhood residences. Also, the CDRC determined that the project adequately protects neighbors' privacy and views; is well articulated; uses colors and materials that appear natural; incorporates drought-tolerant, native and non-invasive plant species; and uses downward-directed exterior lighting fixtures.

DPA:pac: DPABB0053 WPN.DOCX

COUNTY OF SAN MATEO PLANNING AND BUILDING DEPARTMENT

DATE: March 22, 2017

TO: Planning Commission

FROM: Planning Staff

SUBJECT: Certification of a Re-circulated Initial Study/Mitigated Negative Declaration

(IS/MND), pursuant to the California Environmental Quality Act (CEQA), and consideration of a Coastal Development Permit and Design Review, pursuant to Sections 6328.4 and 6565.3 of the San Mateo County Zoning Regulations, to allow construction of a new 1,724 sq. ft., two-story, single-family residence, plus a 400 sq. ft. attached two-car garage, and a 551 sq. ft. Second Unit, on an existing 5,080 sq. ft. legal parcel. The

551 sq. ft. Second Unit, on an existing 5,080 sq. ft. legal parcel. The Second Unit requires a staff-level ministerial permit and is not the subject of this review. Arroyo de en Medio Creek is located on a southeast portion of the parcel. The project is appealable to the California Coastal

Commission.

County File Number: PLN 2015-00152 (Love)

PROPOSAL

The applicant, Edward Love, requests approval to construct a new 1,724 sq. ft., two-story, single-family residence, plus a 400 sq. ft. attached two-car garage, and a 551 sq. ft. Second Unit, on an existing 6,150 sq. ft. legal parcel. The parcel was legally created by a 2007 subdivision (PLN 2007-00533). The proposed project consists of a new two-story residence with three bedrooms, two bathrooms, a two-car garage, and a rear deck, as well as a 551 sq. ft. Second Unit above the proposed garage. The project site is a vacant lot located on 3rd Avenue, within a general area of developed parcels. The subject site is moderately sloped in topography with undeveloped ruderal uplands. A shallow intermittent stream, Arroyo de en Medio Creek is located approximately 30 feet on a southeast portion of the parcel. Cabrillo Highway northward, 3rd Avenue southward, and developed parcels to the west bound this parcel. The proposed landscaping consists of native, drought tolerant and non-invasive species.

RECOMMENDATION

That the Planning Commission certify the Re-circulated IS/MND and approve the Coastal Development Permit and Design Review, County File Number

PLN 2015-00152, based on and subject to the required findings and conditions of approval listed in Attachment A.

BACKGROUND

Report Prepared By: Dennis P. Aguirre, Project Planner, Telephone 650/363-1867

Applicant: Edward Love

Owner: Frank Vella and Steve Semprevivo

Location: 3rd Avenue, Miramar

APN: 048-042-280

Parcel Size: 6,150 sq. ft.

Parcel Legality: Recorded subdivision dated October 26, 2007 (PLN 2002-00533).

Existing Zoning: R-1/S-17/DR/CD (Single-Family Residential District/S-17 Combining District with 5,000 sq. ft. minimum parcel size/Design Review/Coastal Development)

General Plan Designation: Medium-Low Density Residential (2.1 to 6.0 dwelling units/acre)

units/acrej

Sphere-of-Influence: City of Half Moon Bay

Existing Land Use: Residential

Water Service: Coastside County Water District

Sewer Service: Granada Community Services District

Flood Zone: Zone X (areas of minimal flooding), Community Panel No. 060311 0225 C, map revised October 16, 2012. Per the State of California, County of San Mateo, Tsunami Inundation Map for Emergency Planning, dated June 15, 2009, the site is not located in a tsunami inundation area.

Environmental Evaluation: The original IS/MND was published with a review period of May 4, 2016 to May 24, 2016. Planning staff revised the IS/MND and released a Re-circulated IS/MND with a review period of January 31, 2017 to February 20, 2017.

Setting: The project site is a vacant lot located on 3rd Avenue, within a general area of developed parcels. The subject site is moderately sloped in topography with undeveloped ruderal uplands. A shallow intermittent stream, Arroyo de en Medio Creek

is located approximately 30 feet southeast of the parcel. Cabrillo Highway northward, 3rd Avenue southward, and developed parcels to the west bound this parcel.

Chronology:

<u>Date</u>		<u>Action</u>	
October 26, 2007	-	Recordation of approved subdivision (PLN 2002-00533)	
April 15, 2015	-	Application submitted.	
July 9, 2015	-	Coastside Design Review Committee continues review of the proposal, recommending redesign of the residence to bring the design into conformance with applicable design standards and to address neighbors' concerns.	
August 13, 2015	-	Coastside Design Review Committee recommends approval of the revised design.	
January 27, 2016	-	Submittal of Biological Assessment Report	
May 4, 2016	-	Release of the original IS/MND and start of 20-day public review period	
May 24, 2016	-	Close of original IS/MND public review period.	
May 25, 2016	-	Planning Commission public hearing. Applicant requests continuance to a future date in order to address comments from the California Coastal Commission and the Midcoast Community Council.	
January 31, 2016	-	Release of Re-circulated IS/MND and start of 20-day public review period	
February 20, 2017	-	Close of Re-circulated IS/MND public review period	
March 22, 2017	-	Planning Commission public hearing.	

DISCUSSION

A. KEY ISSUES

1. Conformance with the County General Plan

Upon review of the applicable provisions of the General Plan, staff has determined that the project complies with all General Plan Policies, including the following:

Historical and Archaeological Resources Policy 5.20 (Site Survey) requires that sites proposed for new development be investigated to determine whether archaeological/paleontological resources are contained on-site. The policy requires a mitigation plan prepared by a qualified professional which includes adequate measures to protect the resource which are to be reviewed by the County and implemented as part of the project, prior to approval of development for these sites.

An archaeological report (Archaeological Report) was prepared by Michael Newland, Staff Archaeologist, Anthropological Studies Center, Sonoma State University, dated August 2016 (see Attachment D of the IS/MND). The Archaeological Report concludes that the records and literature search identified no previously recorded cultural resources in the Project Area (project site). While the background research indicates sensitivity for prehistoric archaeological resources within the Project Area, no evidence of archaeological deposits were found on the surface in the pedestrian survey, in the sidewalls of a trench adjacent to the Project Area, in a cleared natural cut within the Project Site, or in any of the auger-testing units. The entire parcel appears to consist of alluvial deposits mixed with local fill. The Archaeological Report states that, in sum, while the corridor on either side of the Arroyo de en Medio in general should be considered sensitive for archaeological resources, the current Project Area does not appear to contain any such resources. Local geomorphology suggests that buried archaeological resources are unlikely to be present in the upper portions of the deposits in these parcels.

As discussed in the Re-circulated IS/MND, Mitigation Measures 5 through 8 (see Attachment F) have been added to ensure that potential impacts to cultural resources are mitigated to a less than significant level in the event that archaeological and/or cultural resources are encountered during grading or construction activities. Mitigation Measure 5 requires that, if concentrations of prehistoric or historic-era materials are encountered during project activities, all work in the immediate vicinity must stop until a qualified archaeologist can evaluate the finds and make recommendations. Mitigation Measure 6 requires the project applicant or archaeologist to immediately notify the Current Planning Section of any discoveries made

and provide the Current Planning Section with a copy of the archaeologist's report and recommendations prior to any further grading or construction activity in the vicinity of the find. Mitigation Measure 7 requires that a discovery of a paleontological specimen during any phase of the project shall result in a work stoppage in the vicinity of the find until it can be evaluated by a professional paleontologist. Mitigation Measure 8 requires that the property owner, applicant, and contractors be prepared to carry out the requirements of California State law with regard to the discovery of human remains during construction, whether historic or prehistoric.

Water Supply Policy 10.10 (*Water Suppliers in Urban Areas*) requires consideration of water systems as the preferred method of water supply in urban areas. The Coastside County Water District, as the service provider for this urban area, has confirmed that water service connection is available for this site.

Wastewater Policy 11.5 (*Wastewater Management in Urban Areas*) requires consideration of sewerage systems as the appropriate method of wastewater management in urban areas. The Granada Community Services District, as the service provider for this urban area, has confirmed that there is a sewer mainline facility available for connection for the subject parcel.

2. Conformance with the Local Coastal Program

Based on the parcel's location in proximity to Arroyo de en Medio Creek, a Coastal Development Permit is required pursuant to Section 6328.4 of the County Zoning Regulations for development in the Coastal Development (CD) District. Staff has determined that the project is in compliance with applicable Local Coastal Program (LCP) Policies, elaborated as follows:

a. <u>Locating and Planning New Development Component</u>

LCP Policy 1.18 (*Location of New Development*) directs new development to existing urban areas in order to discourage urban sprawl and maximize the efficiency of public facilities, services and utilities. Also, new development should be concentrated in urban areas by requiring the "infilling" of existing residential subdivisions. Policy 1.19 (*Definition of Infill*) defines infill as the development of vacant land in urban areas that is subdivided and zoned for development at densities greater than one dwelling unit per 5 acres, and/or served by sewer and water. The project complies with these policies as the subject property was created via a 2007 subdivision (PLN 2007-00533) and is within the urban area of Miramar, in an area designated for Medium to Low Density Residential (2.1 to 6.0 dwelling units/acre), where public facilities, services and utilities are available.

LCP Policy 1.23 (*Timing of New Housing Development in the Midcoast*) limits the maximum number of new dwelling units built in the urban Midcoast to 40 units per calendar year so that roads, public services and facilities and community infrastructure are not overburdened by impacts of new residential development. Staff anticipates that the building permits to be issued for the 2017 calendar year will not exceed this limit, based on the current year estimated and applications for building permits received for 2016.

b. Sensitive Habitats Component

LCP Policy 7.1 (Definition of Sensitive Habitats) defines sensitive habitats as any area in which plant or animal life or their habitats are either rare or especially valuable to include, in part, intermittent streams or riparian corridors. As discussed in the Re-circulated IS/MND (see Attachment F), a Biological Constraints and Environmentally Sensitive Habitat Areas Assessment (Biological Report), dated January 25, 2016, was prepared by WRA Environmental Consultants. The Biological Report examines the project site as well as areas around it within a designated "study area." The Biological Report finds that the study area consists of undeveloped ruderal uplands and Arroyo de en Medio Creek, an intermittent stream located in a southeasterly portion of the site. The Biological Report also indicates that the study area includes arroyo willow scrub, which is considered riparian corridor. However, a majority of Arroyo de en Medio Creek in the study area does not contain riparian vegetation and in these areas the buffer is extended 30-feet from the midpoint of the creek. The 30-feet riparian setback for development on the project site is shown in Figure 2 of the Biological Report. The Biological Report also finds that one specialstatus and several non-special-status bird species have potential to nest within the study area. No special-status plant species have potential to be present. The following mitigation measures, which are recommendations of the Biological Report, have been included as Mitigation Measures in the Re-circulated IS/MND and help to ensure that potential impacts to both special-status and non-special-status bird species are mitigated to a less than significant level:

Mitigation Measure 1: Any proposed grading and/or construction or project related activities shall occur outside of the 30-foot buffer zone setback as required by the Local Coastal Program (LCP). The applicant shall install a chain-link fence along the edge of the buffer zone to prevent use or disturbance of the area during grading and construction.

Mitigation Measure 2: Requires initiation of project grading or construction or proposed trimming or removal of trees or shrubs to occur only during bird non-nesting season (September 1 - February 14).

Mitigation Measure 3: In the event of initiation of project grading or construction or trimming or removal of trees or shrubs during the nesting season (February 15 - August 31), the applicant shall submit a pre-construction nesting bird survey prepared by a biologist.

Mitigation Measure 4: Requires that, In the event that active nests are observed within the project site, suitable buffers shall be established, as determined by a qualified biologist, depending on the types of species observed, location of nests, and project construction activities conducted and may range from 25 to 75-foot buffers for passerine birds and up to 250-foot buffers for raptors.

LCP Policy 7.11 (*Establishment of Buffer Zones*) requires a buffer zone at least 30 feet outward from the limit of riparian vegetation for intermittent streams. Since the Biological report concludes that no riparian vegetation exists on-site, this policy requires that the minimum buffer of 30 feet shall be established and measured from the midpoint of this intermittent stream. The project complies with this policy, as shown in the proposed site plan that shows a 30-foot setback from the centerline of the stream to the closest exterior wall of the structure, and is in compliance with above Mitigation Measure 1. Condition Nos. 6 and 12 further protect the creek and riparian vegetation over the life of the project by requiring compliance with performance standards in the buffer zone and biologist review of landscaping in the buffer area, removal of invasive plants, and monitoring of the riparian area and buffer zone.

LCP Policy 7.34 (*Rare and Endangered Species – Permit Conditions*) requires submittal of a biological report that assesses the presence or potential presence of rare and endangered species in areas that are in/near sensitive habitats, including riparian corridors. As previously discussed, the Biological Report finds that one special-status and several non-special-status bird species have potential to nest within the study area. Project compliance with Mitigation Measures 2 through 4 would reduce potential project impact to less than significant and achieve compliance with LCP requirements.

c. Visual Resources Component

LCP Policy 8.12(a) (*General Regulations*) applies the Design Review Zoning District to urbanized areas of the Coastal Zone, which includes

Miramar. The project is, therefore, subject to Section 6565.20 of the Zoning Regulations. The Coastside Design Review Committee (CDRC) considered this project at the regularly scheduled CDRC meetings on July 9 and August 13, 2015, and determined the report is in compliance with applicable Design Review Standards, and recommended project approval.

LCP Policy 8.13 (*Special Design Guidelines for Coastal Communities*) establishes design guidelines for Montara, Moss Beach, El Granada, and Miramar. The proposed residence complies with these guidelines as follows:

- (1) On-site grading is not extensive and only limited to standard construction activity.
- (2) The proposed residence uses materials with a natural appearance such as hardiplank siding, stone and composition shingles.
- (3) The proposed residence uses hip roofs for the project, utilizing non-reflective, composition roof shingles, as the primary roof material.
- (4) The enhanced facade articulation brings the proposed structure to a scale compatible with the homes in the neighborhood.

d. <u>Shoreline Access Component</u>

LCP Policy 10.1 (*Permit Conditions for Shoreline Access*) requires some shoreline access provision as a condition of granting development permits for any public or private development between the sea and the nearest road. The subject site is located between the Pacific Ocean on the west and Cabrillo Highway on the east and is therefore subject to this policy; Cabrillo Highway is the first through road to the east of the subject parcel.

LCP Policy 10.12(a) (*Residential Areas*) requires that vertical access be provided at the ends of streets perpendicular to the shoreline. The project complies with this policy based on the existing vertical access to the shoreline via Medio Avenue located approximately 400 feet to the northwest of the parcel. Unobstructed scenic vistas to the Pacific Ocean are available at the end of this access thoroughfare. The existence of this access point also complies with the requirement, pursuant to Section 30212 of the California Coastal Act that no additional access points are required.

3. <u>Conformance with the Half Moon Bay Airport Land Use Compatibility Plan</u> (HAF ALUCP)

Upon review of the provisions of the HAF ALUCP for the environs of Half Moon Bay Airport, as adopted by the City/County Association of Governments (C/CAG) on October 9, 2014, staff has determined that the project site is located outside Zone 7 – Airport Influence Area (AIA) where the airport accident risk level is considered low, and also outside of the aircraft noise exposure contours.

4. Conformance with Zoning Regulations

a. <u>Conformance with S-17 District Development Standards</u>

The proposal complies with the property's R-1/S-17/DR/CD zoning designation, as indicated in the following table:

	S-17 Development Standards	Proposed
Building Site Area	5,000 sq. ft.	6,150 sq. ft. (existing)
Building Site Width	50 ft.	50 ft.
Maximum Building Site Coverage	(35%) 2,152 sq. ft.	(25%) 1,527 sq. ft.
Maximum Floor Area	(48%) 2,400 sq. ft.	(43%) 2,675 sq. ft.
Minimum Front Setback	20 ft.	43 ft.
Minimum Rear Setback	20 ft.	22 ft.
Minimum Right Side Setback	10 ft.	10 ft.
Minimum Left Side Setback	5 ft.	5 ft.
Maximum Building Height	28 ft.	27 ft 6 in.
Minimum Parking Spaces	2	2
Facade Articulation	Finding by CDRC	Complies

The proposed two-story structure meets the zoning district height standards, and includes a design, scale and size compatible with other residences located in the vicinity by virtue of the proposed overall lot coverage of 25% (1,527 sq. ft.) of total lot size, where 35% (2,152 sq. ft.) is the maximum allowed. Additionally, the total floor area proposed is 43% (2,675 sq. ft.) of total lot size, where 48% (2,400 sq. ft.) is the maximum allowed.

b. <u>Conformance with Design Review District Standards</u>

The Coastside Design Review Committee (CDRC) considered the project at its regularly scheduled meetings of July 9 and August 13, 2015, and adopted the following findings to recommend project approval, pursuant to the Design Review Standards for One-Family and Two-Family Residential Development in the Midcoast, Section 6565.20 of the San Mateo County Zoning Regulations, specifically elaborated as follows:

- (1) The proposed design steps down the hillside in the same direction as the topography to conform with existing grade (Section 6565.20(D)1e).
- (2) The proposed architectural style, Contemporary Craftsman, enhances the predominant style of the neighborhood homes (Section 6565.20(D)2a).
- (3) As proposed and conditioned, the proposed materials, such as hardiplank siding, stone and composition shingles, including earth tone colors as the project's color scheme of choice, make the project compatible with various architectural styles of the neighborhood. Condition No. 4.a requires the use of stone on the front risers (Section 6565.20(D)4).
- (4) As proposed and conditioned, the proposed landscaping layout that includes drought tolerant, native and non-invasive species prevents adverse impacts to the site and surrounding areas while at the same time maintaining the visual integrity of the home. Condition No. 4.b requires the removal of all vinca major ground cover to be substituted with any other grass or ground cover called out in the landscape plan. Condition No. 4.c requires pruning of the existing cypress tree to maintain its health, shape and form (Section 6565.20(F)1).

B. ENVIRONMENTAL REVIEW

Due to the subject site's proximity to the intermittent creek, an IS/MND was prepared for the project, pursuant to the California Environmental Quality Act (CEQA). The original IS/MND (see Attachment E) was published on May 4, 2016, with a review period ending on May 24, 2016. Comments were received from the California Coastal Commission (CCC) and Midcoast Community Council (MCCC).

Potential issues raised involved flooding, area of soils that would be subject to liquefaction, shift in creek channel alignment and dam failure. In order to address the issues raised by the CCC and MCC discussed below, a Re-circulated IS/MND

was published on January 31, 2107, with a review period ending on February 20, 2017. No comments were received. In order to reduce biological, geotechnical and cultural resource impacts to a less than significant level, fourteen (14) mitigation measures have been included as part of the conditions for approval (see Attachment F). Since the release of the Re-circulated IS/MND, Planning staff has further strengthened Mitigation Measure 1 to require fencing of the buffer zone area to prevent disturbance to the area during project grading and construction activities.

C. REVIEW BY THE MIDCOAST COMMUNITY COUNCIL

The Midcoast Community Council (MCC) forwarded a response to the IS/MND on June 8, 2016 (Attachment H). The issues raised in the June 8, 2016 letter involved potential flooding due to dam failure and the potential need to redesign the project based on re-alignment of the creek bank over time. These issues are addressed in the Re-circulated IS/MND. Regarding flooding, the project area is not designated as a flood plain by FEMA. Also, based on the Geotechnical Consultant's analysis (Froehlich method, 1995), the house would not be flooded in the event of a dam break since the elevation of the lowest portion of the proposed residence (49.7 ft. - 51 ft. range) is higher than the calculated peak flow elevation within the creek bed of 48.5 feet. Regarding creek re-alignment over time, CCC staff state that the channel of the creek is likely to migrate over the lifetime of the proposed house and possibly threaten the house, which will be a little over 30 feet from the current creek bank. The Re-circulated IS/MND states that property lines were established about 110 years ago and were defined by the centerline of the creek. The property lines remain in the centerline of the creek, suggesting that the creek has not migrated in 110 years.

D. REVIEW BY THE CALIFORNIA COASTAL COMMISSION

The California Coastal Commission forwarded responses to the project referral in a letter dated June 15, 2015 and to the original IS/MND in letters dated May 23, 2016 and August 31, 2016 (Attachment G). Concerns raised involved potential geological hazards related to strong ground motion, liquefaction, and lateral spreading; flooding concerns related to the site's location in the floodplain of a creek and potential creek channel migration over time; and questions related to the project's protection of biological resources. A discussion of each issue is provided in the Re-circulated IS/MND and summarized in Sections B and C of this report, above. Condition Nos. 6 and 12 further protect the creek and riparian vegetation over the life of the project, by requiring compliance with performance standards in the buffer zone and biologist review of landscaping in the buffer area, removal of invasive plants, and monitoring of the riparian area and buffer zone.

E. <u>OTHER REVIEWING AGENCIES</u>

Building Inspection Section
Department of Public Works
Coastside Fire Protection District
Coastside County Water District
Granada Community Services District

ATTACHMENTS

- A. Recommended Findings and Conditions of Approval
- B. Vicinity Map
- C. Project Plans
- D. Coastside Design Review Committee Decision Letter, dated May 10, 2016
- E. Original Initial Study/Mitigated Negative Declaration, dated May 4, 2016
- F. Re-circulated Initial Study/Mitigated Negative Declaration, dated February 20, 2017
- G. Letters from California Coastal Commission, dated May 24, 2016 and August 31, 2016
- H. Letter from Midcoast Community Council, dated June 8, 2016
- I. Site Photos

DPA:pac - DPABB0054_WPU.DOCX

County of San Mateo Planning and Building Department

RECOMMENDED FINDINGS AND CONDITIONS OF APPROVAL

Permit or Project File Number: PLN 2015-00152 Hearing Date: March 22, 2017

Prepared By: Dennis P. Aguirre For Adoption By: Planning Commission

Project Planner

RECOMMENDED FINDINGS

Regarding the Environmental Review, Find:

- 1. That the Re-circulated Initial Study/Mitigated Negative Declaration is complete, correct and adequate, and prepared in accordance with the California Environmental Quality Act and applicable State and County Guidelines.
- 2. That, on the basis of the Re-circulated Initial Study/Mitigated Negative Declaration and comments hereto, there is no evidence that the project, subject to the mitigation measures contained in the Re-circulated Initial Study/Mitigated Negative Declaration, will have a significant effect on the environment.
- 3. That the Re-circulated Initial Study/Mitigated Negative Declaration reflects the independent judgment of San Mateo County.
- 4. That the mitigation measures identified in the Re-circulated Initial Study/Mitigated Negative Declaration, agreed to by the applicant, placed as conditions on the project, and identified as part of this public hearing, satisfy the requirements for a Mitigation and Reporting Plan in conformance with the California Public Resources Code, Section 21081.6.

Regarding the Coastal Development Permit, Find:

5. That the project, as described in the application and accompanying materials required by the Zoning Regulations, Section 6328.4 and as conditioned in accordance with Section 6328.14, conforms with the applicable policies and required findings of the San Mateo County Local Coastal Program (LCP). Specifically, the project complies with policies regarding location of new development, sensitive habitats, shoreline access, and design review standards and findings. The project also conforms to Coastal Act Access and Recreation Policies.

6. That the number of building permits for the construction of single-family residences issued in the calendar year does not exceed the limitation of LCP Policy 1.23.

Regarding the Design Review, Find:

7. That, with the findings made by the Coastside Design Review Committee at its meetings of July 9 and August 13, 2015, the project is in compliance with applicable Design Review Standards for the Coastside. The project, as designed and conditioned, complements the predominant style of the neighborhood homes. The project adequately protects neighbors' privacy and views; is well articulated; uses colors and materials that appear natural; incorporates drought tolerant, native and non-invasive plant species; and uses downward-directed exterior lighting fixtures.

RECOMMENDED CONDITIONS OF APPROVAL

Current Planning Section

- 1. The project shall be constructed in compliance with the plans approved by the Planning Commission on March 22-8, 2017. Any changes or revisions to the approved plans shall be submitted to the Design Review Officer for review and approval prior to implementation. Minor adjustments to the project may be approved by the Design Review Officer if they are consistent with the intent of and are in substantial conformance with this approval. Alternatively, the Design Review Officer may refer consideration of the revisions to the Coastside Design Review Committee, with applicable fees to be paid.
- 2. The Coastal Development Permit, and Design Review final approvals shall be valid for five (5) years from the date of approval, in which time a building permit shall be issued and a completed inspection (to the satisfaction of the Building Inspector) shall have occurred within 180 days of its issuance. This approval may be extended by one 1-year increment with submittal of an application for permit extension and payment of applicable extension fees sixty (60) days prior to the expiration date.
- 3. The applicant shall include the project approval letter on the top pages of the building plans.
- 4. The applicant shall submit or indicate the following on plans submitted for a building permit, as stipulated by the Coastside Design Review Committee:
 - a. Use stone on the front risers.
 - b. Remove all "vinca major" ground cover to be substituted with any other grass or ground cover which shall be identified in the landscape plan.

- Prune the existing cypress tree to maintain its health, shape and form.
 Evidence of proper pruning shall be provided prior to final inspection of the building permit.
- 5. The applicant shall provide "finished floor elevation verification" to certify that the structure is actually constructed at the height shown on the submitted plans. The applicant shall have a licensed land surveyor or engineer establish a baseline elevation datum point in the vicinity of the construction site.
 - a. The applicant shall maintain the datum point so that it will not be disturbed by the proposed construction activities until final approval of the building permit.
 - b. This datum point and its elevation shall be shown on the submitted site plan. This datum point shall be used during construction to verify the elevation of the finished floors relative to the existing natural or to the grade of the site (finished grade).
 - c. Prior to Planning approval of the building permit application, the applicant shall also have the licensed land surveyor or engineer indicate on the construction plans: (1) the natural grade elevations at the significant corners (at least four) of the footprint of the proposed structure on the submitted site plan, and (2) the elevations of proposed finished grades.
 - d. In addition, (1) the natural grade elevations at the significant corners of the proposed structure, (2) the finished floor elevations, (3) the topmost elevation of the roof, and (4) the garage slab elevation must be shown on the plan, elevations, and cross-section (if one is provided).
 - e. Once the building is under construction, prior to the below floor framing inspection or the pouring of the concrete slab (as the case may be) for the lowest floor(s), the applicant shall provide to the Building Inspection Section a letter from the licensed land surveyor or engineer certifying that the lowest floor height, as constructed, is equal to the elevation specified for that floor in the approved plans. Similarly, certifications on the garage slab and the topmost elevation of the roof are required.
 - f. If the actual floor height, garage slab, or roof height, as constructed, is different than the elevation specified in the plans, then the applicant shall cease all construction and no additional inspections shall be approved until a revised set of plans is submitted to and subsequently approved by both the Building Official and the Community Development Director.
- 6. The property owner shall comply with LCP Policy 7.13 (*Performance Standards in Buffer Zones*) for the life of the project:

Require uses permitted in buffer zones to: (1) minimize removal of vegetation; (2) conform to natural topography to minimize erosion potential; (3) make provisions (i.e., catch basins) to keep runoff and sedimentation from exceeding pre-development levels; (4) replant where appropriate with native and noninvasive exotics; and (5) prevent discharge of toxic substances, such as fertilizers and pesticides; into the riparian corridor.

- 7. The applicant shall include an erosion and sediment control plan meeting County guidelines on the plans submitted for the building permit. This plan shall identify the type and location of erosion control measures to be installed upon the commencement of construction in order to maintain the stability of the site and to prevent erosion and sedimentation off-site.
- 8. The applicant shall apply for a building permit and shall adhere to all requirements of the Building Inspection Section, the Department of Public Works and the Coastside Fire Protection District.
- 9. No site disturbances shall occur, including any grading or vegetation removal, until a building permit has been issued.
- 10. To reduce the impact of construction activities on neighboring properties, comply with the following:
 - a. All debris shall be contained on-site; a dumpster or trash bin shall be provided on-site during construction to prevent debris from blowing onto adjacent properties. The applicant shall monitor the site to ensure that trash is picked up and appropriately disposed of daily.
 - b. The applicant shall remove all construction equipment from the site upon completion of the use and/or need of each piece of equipment which shall include but not be limited to tractors, back hoes, cement mixers, etc.
 - c. The applicant shall ensure that no construction-related vehicles shall impede through traffic along the right-of-way on 3rd Avenue. All construction vehicles shall be parked on-site outside the public right-of-way or in locations which do not impede safe access on 3rd Avenue. There shall be no storage of construction vehicles in the public right-of-way.
- 11. The exterior color samples submitted to the Coastside Design Review Committee are approved. Color verification shall occur in the field after the applicant has applied the approved materials and colors but before a final inspection has been scheduled.
- 12. The applicant shall submit a landscape plan for review and approval by the Community Development Director, prior to the issuance of a building permit for the single-family residence. All plants and trees proposed by the plan shall be

drought resistant and non-invasive species that are appropriate for the site's soil type and climate. The plan shall also provide for the Installation of the approved landscape plan is required prior to final inspection. Also, a professional biologist shall provide recommendations to address removal of invasive species, and the planting of native species and include a monitoring plan for within the buffer and riparian area, based on the recommendations of a qualified biologist. The submitted landscape plan shall be accompanied by a five year monitoring plan that documents the successful establishment of the approved plan, or identifies appropriate remedial actions, based on quantifiable performance measures, in annual reports to be submitted for the review and approval of which shall be submitted for review by the Community Development Director. If landscaping is proposed within the 30-foot riparian buffer zone, the biologist shall review the plan for compliance with LCP Policy 7.13 and provide recommendations to the Community Development Director. Only the approved landscape plan, in compliance with LCP Policy 7.13, can be implemented within the 30-foot riparian buffer zone area. Installation of the approved landscape plan is required prior to final inspection.

- 13. Noise sources associated with demolition, construction, repair, remodeling, or grading of any real property shall be limited to the hours from 7:00 a.m. to 6:00 p.m. weekdays and 9:00 a.m. to 5:00 p.m. Saturdays. Said activities are prohibited on Sundays, Thanksgiving and Christmas (San Mateo Ordinance Code Section 4.88.360).
- 14. <u>Mitigation Measure 1</u>: Any proposed grading and/or construction or project related activities shall occur outside of the 30-foot buffer zone setback as required by the Local Coastal Program (LCP) <u>and delineated in the survey provided to the Planning Commission on March 22, 2017</u>. <u>Prior to the issuance of a building permit, the edge of the 30-foot buffer zone shall be surveyed by a licensed surveyor in consultation with the biologist (who shall mark the edge) and added to the project survey and site plan for submittal and review by the Current Planning Section. The applicant shall install a chain-linktemporary construction fence along the edge of the buffer zone limit of riparian vegetation to prevent use or disturbance of the area during grading and construction, prior to the initiation of any development activity.</u>
- 15. <u>Mitigation Measure 2</u>: Any initiation of project grading or construction or proposed trimming or removal of trees or shrubs shall occur only during bird non-nesting season (September 1 February 14).
- 16. <u>Mitigation Measure 3</u>: In the event of initiation of project grading or construction or trimming or removal of trees or shrubs during the nesting season (February 15 August 31), the applicant shall submit a pre-construction nesting bird survey prepared by a biologist.

- 17. <u>Mitigation Measure 4</u>: In the event that active nests are observed within the project site, suitable buffers shall be established, as determined by a qualified biologist, depending on the types of species observed, location of nests, and project construction activities conducted and may range from 25- to 75-foot buffers for passerine birds and up to 250-foot buffers for raptors.
- 18. <u>Mitigation Measure 5</u>: If concentrations of prehistoric or historic-era materials are encountered during project activities, all work in the immediate vicinity stop until a qualified archaeologist can evaluate the finds and make recommendations.
- 19. <u>Mitigation Measure 6</u>: The project applicant or archaeologist shall immediately notify the Current Planning Section of any discoveries made and shall provide the Current Planning Section with a copy of the archaeologist's report and recommendations prior to any further grading or construction activity in the vicinity.
- 20. <u>Mitigation Measure 7</u>: A discovery of a paleontological specimen during any phase of the project shall result in a work stoppage in the vicinity of the find until it can be evaluated by a professional paleontologist. Should loss or damage be detected, additional protective measures or further action (e.g., resource removal), as determined by a professional paleontologist, shall be implemented to mitigate the impact.
- 21. Mitigation Measure 8: The property owner, applicant, and contractors must be prepared to carry out the requirements of California State law with regard to the discovery of human remains during construction, whether historic or prehistoric. In the event that any human remains are encountered during site disturbance, all ground-disturbing work shall cease immediately and the County coroner shall be notified immediately. If the coroner determines the remains to be Native American, the Native American Heritage Commission shall be contacted within 24 hours. A qualified archaeologist, in consultation with the Native American Heritage Commission, shall recommend subsequent measures for disposition of the remains.
- 22. <u>Mitigation Measure 9</u>: Prior to Planning approval of the building permit for the project, the applicant shall demonstrate compliance with the recommendations of the Geotechnical Study prepared by Sigma Prime Geosciences, Inc., dated April 21, 2010 (Geotechnical Study).
- 23. <u>Mitigation Measure 10</u>: Resistance to lateral loads may be provided by passive pressure acting against the sides of foundation, neglecting the upper 1-foot of the soil, and by base friction below the foundations. An equivalent fluid weight of 300 pcf shall be used in design to calculate the passive pressure. Although the upper 1-foot of soil should be neglected for passive resistance, the passive pressure should be calculated from the ground surface. A base friction coefficient

- of 0.30, multiplied by the vertical dead load shall be used to calculate the base friction lateral resistance.
- 24. <u>Mitigation Measure 11</u>: Implement best management practices (BMPs) for erosion and sediment control during all phases of building to include pre- and post-construction activities.
- 25. <u>Mitigation Measure 12</u>: Prior to the beginning of any construction or grading activities, the applicant shall implement the approved erosion and sediment control plan. Erosion control measure deficiencies, as they occur, shall be immediately corrected. The goal is to prevent sediment and other pollutants from leaving the project site and to protect all exposed earth surfaces from erosive forces. Said plan shall adhere to the San Mateo Countywide Stormwater Pollution Prevention Program "General Construction and Site Supervision Guidelines," including:
 - a. Stabilizing all denuded areas and maintaining erosion control measures continuously between October 1 and April 30. Stabilizing shall include both proactive measures, such as the placement of hay bales or coir netting, and passive measures, such as revegetating disturbed areas with plants propagated from seed collected in the immediate area.
 - b. Storing, handling, and disposing of construction materials and wastes properly, so as to prevent their contact with stormwater.
 - c. Controlling and preventing the discharge of all potential pollutants, including pavement cutting wastes, paints, concrete, petroleum products, chemicals, wash water or sediments, and non-stormwater discharges to storm drains and watercourses.
 - d. Using sediment controls or filtration to remove sediment when dewatering the site and obtaining all necessary permits.
 - e. Avoiding cleaning, fueling, or maintaining vehicles on-site, except in a designated area where wash water is contained and treated.
 - f. Delineating with field markers clearing limits, easements, setbacks, sensitive or critical areas, buffer zones, trees, and drainage courses.
 - g. Protecting adjacent properties and undisturbed areas from construction impacts using vegetative buffer strips, sediment barriers or filters, dikes, mulching, or other measures as appropriate.
 - h. Performing clearing and earth-moving activities only during dry weather.

- i. Limiting and timing application of pesticides and fertilizers to prevent polluted runoff.
- Limiting construction access routes and stabilizing designated access points.
- k. Avoiding tracking dirt or other materials off-site; cleaning off-site paved areas and sidewalks using dry sweeping methods.
- I. The contractor shall train and provide instructions to all employees and subcontractors regarding the construction best management practices.
- m. The approved erosion and sediment control plan shall be implemented prior to the beginning of construction.
- 26. <u>Mitigation Measure 13</u>: The applicant shall implement erosion control measures prior to the beginning of grading or construction operations. Such activities shall not commence until the associated building permit for the project has been issued.
- 27. <u>Mitigation Measure 14</u>: The project shall include water runoff prevention measures for the operation and maintenance of the project for the review and approval by the Community Development Director. The project shall identify best management practices (BMPs) appropriate to the uses conducted on-site to effectively prohibit the discharge of pollutants with stormwater runoff and other water runoff produced from the project.

Building Inspection Section

28. The applicant shall apply for a building permit.

Granada Community Services District

29. Prior to the issuance of a building permit, the applicant shall obtain a sewer permit for a sewer connection via the required approval of a sewer permit variance.

Coastside County Water District

30. Prior to the issuance of a building permit, the applicant shall obtain a water service connection to include fire suppression plans for review and approval.

Department of Public Works

31. Prior to the issuance of the building permit, the applicant shall have prepared, by a registered civil engineer, a drainage analysis of the proposed project and submit it to the Department of Public Works for review and approval. The drainage analysis shall consist of a written narrative and a plan. The flow of the

stormwater onto, over, and off of the property shall be detailed on the plan and shall include adjacent lands as appropriate to clearly depict the pattern of flow. The analysis shall detail the measures necessary to certify adequate drainage. Post-development flows and velocities shall not exceed those that existed in the pre-developed state. Recommended measures shall be designed and included in the improvement plans and submitted to the Department of Public Works for review and approval.

- 32. Prior to the issuance of the building permit, the applicant shall submit a driveway "Plan and Profile," to the Department of Public Works, showing the driveway access to the parcel (garage slab) complying with County Standards for driveway slopes (not to exceed 20%) and to County Standards for driveways (at the property line) being the same elevation as the center of the access roadway. When appropriate, as determined by the Department of Public Works, this plan and profile shall be prepared from elevations and alignment shown on the roadway improvement plans. The driveway plan shall also include and show specific provisions and details for both the existing and the proposed drainage patterns and drainage facilities.
- 33. No proposed construction work within the County right-of-way shall begin until County requirements for the issuance of an encroachment permit, including review of the plans, have been met and an encroachment permit issued. Applicant shall contact a Department of Public Works Inspector 48 hours prior to commencing work in the right-of-way.
- 34. Prior to the issuance of the building permit, the applicant will be required to provide payment of "roadway mitigation fees" based on the square footage (assessable space) of the proposed building per Ordinance No. 3277.
- 35. The applicant shall demonstrate, to the satisfaction of the Department of Public Works and the appropriate Fire District or Fire Marshal, that the existing road access from the nearest "publicly" maintained roadway to the building site meets or exceeds the County's minimum standards for an "Interim Access Roadway," including provisions for existing and proposed drainage and drainage facilities. The applicant must also demonstrate that appropriate turnouts and a turnaround, meeting Fire Marshal requirements, exist or can be provided, if applicable.

Coastside Fire Protection District

36. Smoke detectors which are hardwired: As per the California Building Code, State Fire Marshal Regulations, and Coastside Fire Protection District Ordinance No. 2013-03, the applicant is required to install State Fire Marshal approved and listed smoke detectors which are hardwired, interconnected, and have battery backup. These detectors are required to be placed in each new and reconditioned sleeping room and at a point centrally located in the corridor or area giving access to each separate sleeping area. In existing sleeping rooms, areas may have battery

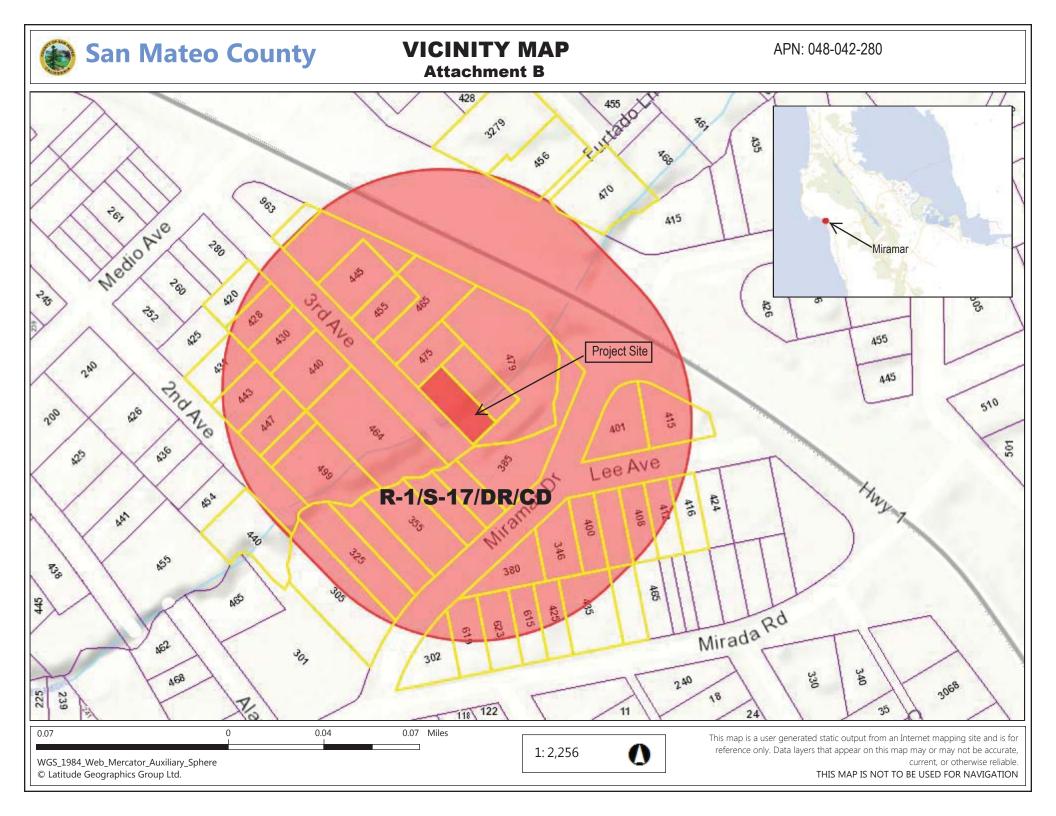
- powered smoke alarms. A minimum of one detector shall be placed on each floor. Smoke detectors shall be tested and approved prior to the building final.
- 37. Add note to plans: Smoke alarms/detectors are to be hardwired, interconnected, or with battery backup. Smoke alarms to be installed per manufacturer's instruction and NFPA 72.
- 38. Add note to plans: Escape or rescue windows shall have a minimum net clear openable area of 5.7 sq. ft.; 5.0 sq. ft. allowed at grade. The minimum net clear openable height dimension shall be 24 inches. The net clear openable width dimension shall be 20 inches. Finished sill height shall be not more than 44 inches above the finished floor.
- 39. Identify rescue windows in each bedroom and verify that they meet all requirements. Add this to plans.
- 40. Occupancy Separation: As per the 2010 CBC, Section 406.1.4, a 1-hour occupancy separation wall shall be installed with a solid core, 20-minute fire rated, self-closing door assembly with a smoke gasket between the garage and the residence. All electrical boxes installed in rated walls shall be metal or protected.
- 41. Address numbers: As per Coastside Fire Protection District Ordinance No. 2013-03, building identification shall be conspicuously posted and visible from the street. (TEMPORARY ADDRESS NUMBERS SHALL BE POSTED PRIOR TO COMBUSTIBLES BEING PLACED ON-SITE.) The letters/numerals for permanent address signs shall be 4 inches in height with a minimum 3/4-inch stroke. Such letters/numerals shall be internally illuminated and facing the direction of access. Finished height of bottom of address light unit shall be greater than or equal to 6 feet from the finished grade. When the building is served by a long driveway or is otherwise obscured, a 6-inch by 18-inch green reflective metal sign with 3-inch reflective numbers/letters similar to Hy-Ko 911 or equivalent shall be placed at the entrance from the nearest public roadway. See Fire Ordinance for standard sign.
- 42. Add the following note to the plans: New residential buildings shall have internally illuminated address numbers contrasting with the background so as to be seen from the public way fronting the building. Residential address numbers shall be at least 6 feet above the finished surface of the driveway. Where buildings are located remotely to the public roadway, additional signage at the driveway/ roadway entrance leading to the building and/or on each individual building shall be required by the Coastside Fire Protection District. This remote signage shall consist of a 6-inch by 18-inch green reflective metal sign with 3-inch reflective numbers/letters similar to Hy-Ko 911 or equivalent.

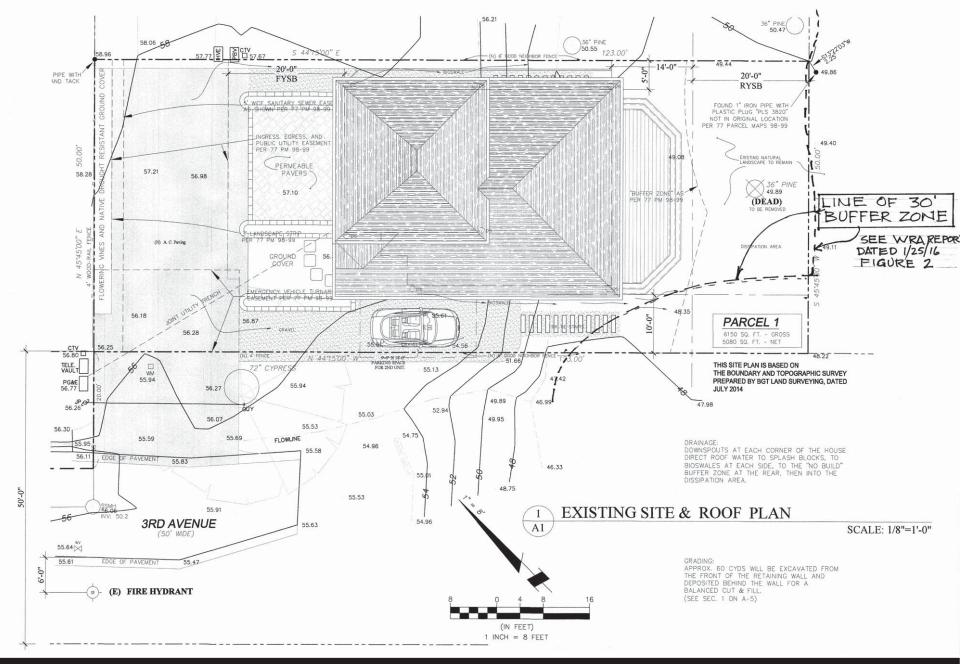
- 43. Roof covering: As per Coastside Fire Protection District Ordinance No. 2013-03, the roof covering of every new building or structure, and materials applied as part of a roof covering assembly, shall have a minimum fire rating of Class "B" or higher as defined in the current edition of the California Building Code.
- 44. Vegetation management: As per the Coastside Fire Protection District Ordinance No. 2013-03, the 2013 California Fire Code and Public Resources Code 4291:
 - a. A fuel break of defensible space is required around the perimeter of all structures to a distance of not less than 30 feet and may be required to a distance of 100 feet or to the property line. In SRA (State Responsible Area), the fuel break is 100 feet or to the property line.
 - b. Trees located within the defensible space shall be pruned to remove dead and dying portions, and limbed up 6 to 10 feet above the ground. New trees planted in the defensible space shall be located no closer than 10 feet to adjacent trees when fully grown or at maturity.
 - c. Remove that portion of any existing tree, which extends within 10 feet of the outlet of a chimney or stovepipe or is within 5 feet of any structure.
- 45. Add the following note to plans: The installation of an approved spark arrester is required on all chimneys, existing and new. Spark arresters shall be constructed of woven or welded wire screening of 12-gauge USA standard wire having openings not exceeding 1/2-inch.
- 46. Fire Access Roads: The applicant must have a maintained asphalt surface road for ingress and egress of fire apparatus. The San Mateo County Department of Public Works, the Coastside Fire Protection District Ordinance No. 2013-03, and the California Fire Code shall set road standards. As per the 2013 CFC, dead-end roads exceeding 150 feet shall be provided with a turnaround in accordance with Coastside Fire Protection District specifications. As per the 2007 CFC, Section Appendix D, road width shall not be less than 20 feet. Fire access roads shall be installed and made serviceable prior to combustibles being placed on the project site and maintained during construction. Approved signs and painted curbs or lines shall be provided and maintained to identify fire access roads and state the prohibition of their obstruction. If the road width does not allow parking on the street (20-foot road) and on-street parking is desired, an additional improved area shall be developed for that use.
- 47. Fire apparatus roads to be a minimum of 20 feet wide with minimum of 35 feet centerline radius and a vertical clearance of 15 feet.
- 48. Fire apparatus access roads to be an approved all weather surface. Grades 15% or greater to be surfaced w/ asphalt, or brushed concrete. Grades 15 % or greater shall be limited to 150 feet in length with a minimum of 500 feet between

- the next section. For roads approved less than 20 feet, 20-foot wide turnouts shall be on each side of 15% or greater section. No grades over 20%. (Plan and profile required) CFC 503.
- 49. "No Parking Fire Lane" signs shall be provided on both sides of roads 20 to 26 feet wide and on one side of roads 26 to 32 feet wide.
- 50. Fire Hydrant: As per 2013 CFC, Appendix B and C, a fire district approved fire hydrant (Clow 960) must be located within 250 feet of the proposed single-family dwelling unit measured by way of drivable access. As per 2013 CFC, Appendix B the hydrant must produce a minimum fire flow of 1,000 gallons per minute (gpm) at 20 pounds per square inch (psi) residual pressure for 2 hours. Contact the local water purveyor for water flow details. Required: An approved fire hydrant (Clow 960) within 250 feet of your project that flows a minimum of 1,000 gpm at 20 per square inch. Location of hydrant by way travel for fire apparatus ingress and egress. Fire Flows required before final.
- 51. Show location of fire hydrant on a site plan. A fire hydrant is required within 250 feet of the building and flow a minimum of 1,000 gallons per minute (gpm) at 20 pounds per square inch (psi). This information is to be verified by the water purveyor in a letter initiated by the applicant and sent to the Coastside Fire Protection District. If there is not a hydrant within 250 feet with the required flow, one will have to be installed at the applicant's expense.
- 52. Automatic Fire Sprinkler System: As per San Mateo County Building Standards and Coastside Fire Protection District Ordinance No. 2013-03, the applicant is required to install an automatic fire sprinkler system throughout the proposed or improved dwelling and garage. All attic access locations will be provided with a pilot head on a metal upright. All areas that are accessible for storage purposes shall be equipped with fire sprinklers including closets and bathrooms. The only exception is small linen closets less than 24 sq. ft. with full depth shelving. The plans for this system must be submitted to the San Mateo County Planning and Building Department or the City of Half Moon Bay. A building permit will not be issued until plans are received, reviewed and approved. Upon submission of plans, the County or City will forward a complete set to the Coastside Fire Protection District for review. The fee schedule for automatic fire sprinkler systems shall be in accordance with Half Moon Bay Ordinance No. 2006-01. Fees shall be paid prior to plan review.
- 53. Exterior bell and interior horn/strobe are required to be wired into the required flow switch on your fire sprinkler system. The bell, horn/strobe and flow switch, along with the garage door opener, are to be wired into a separate circuit breaker at the main electrical panel and labeled.

54. All fire conditions and requirements must be incorporated into your building plans prior to building permit issuance. It is your responsibility to notify your contractor, architect and engineer of these requirements.

DPA:pac - DPABB0054_WPU.DOCX



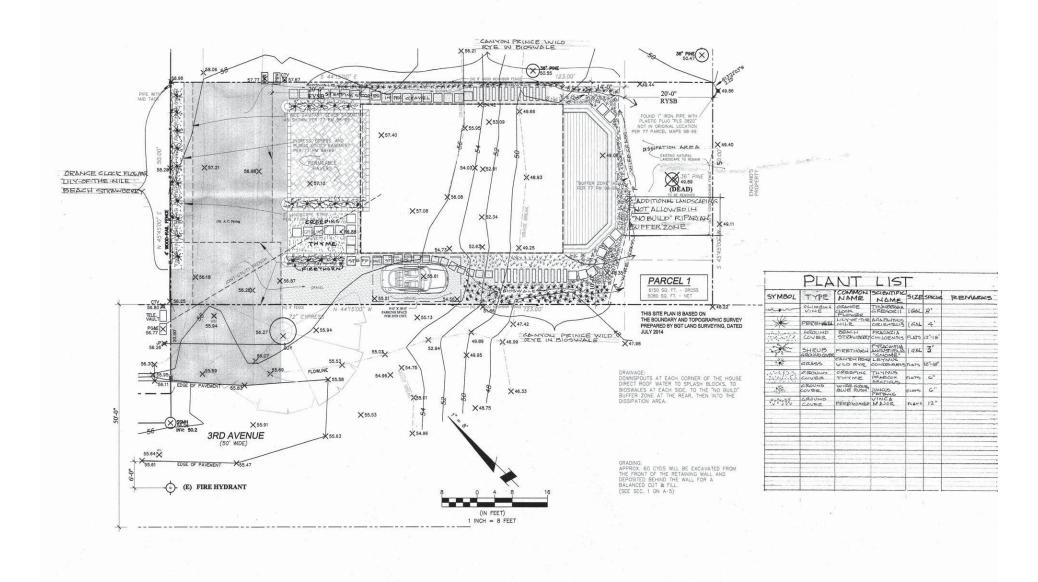


Owner/Applicant: Frank Vella/Steve Semprevivo / Edward Love

Attachment: C

File Numbers: PLN 20

PLN 2015-00152



1 LANDSCAPE PLAN
SCALE: 1/8"=1'-0"

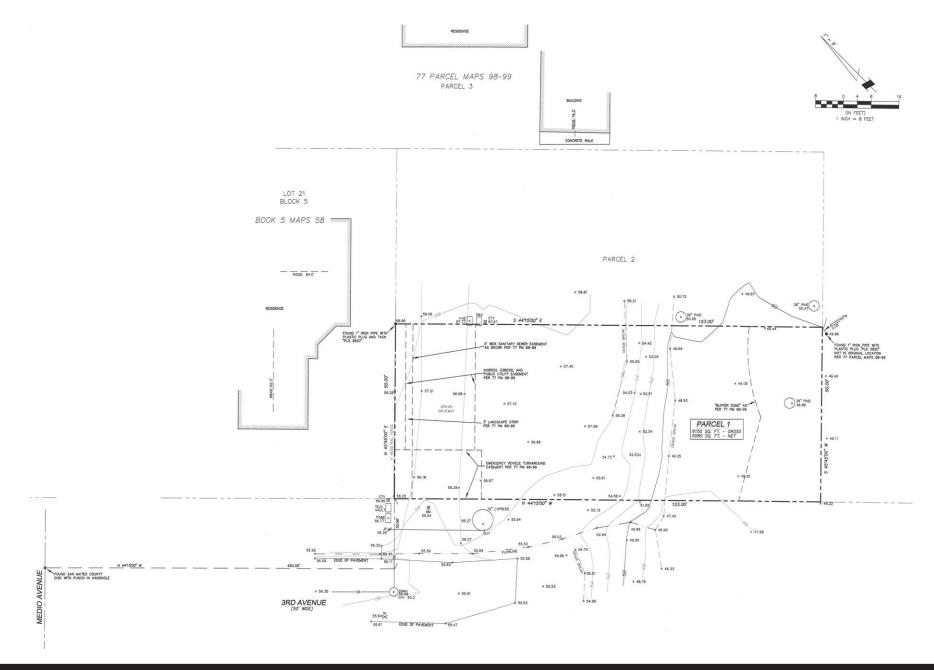
San Mateo County Planning Commission Meeting

Owner/Applicant: Frank Vella/Steve Semprevivo / Edward Love

PLN 2015-00152

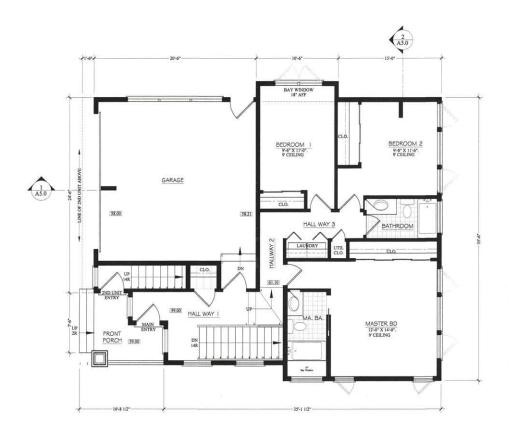
File Numbers:

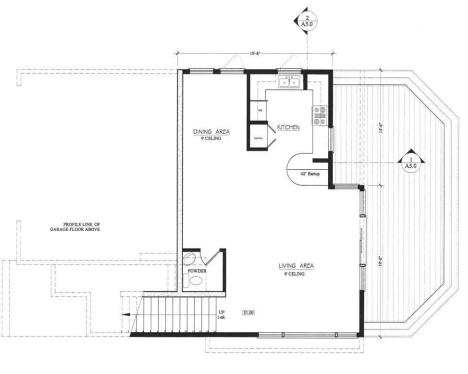
Attachment: C



Owner/Applicant: Frank Vella/Steve Semprevivo / Edward Love

Attachment: C







SCALE: 1/4"=1'-0"

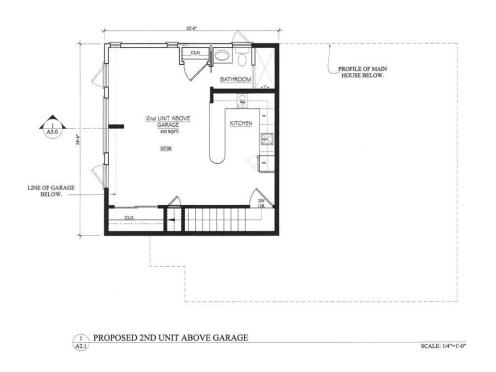
2 PROPOSED FIRST FLOOR (Lowest Level)

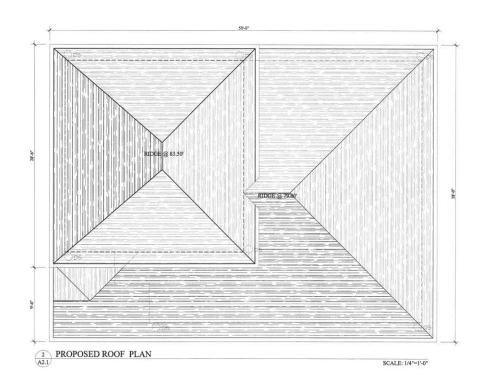
SCALE: 1/4"=1'-0"

San Mateo County Planning Commission Meeting

Owner/Applicant: Frank Vella/Steve Semprevivo / Edward Love

Attachment: C





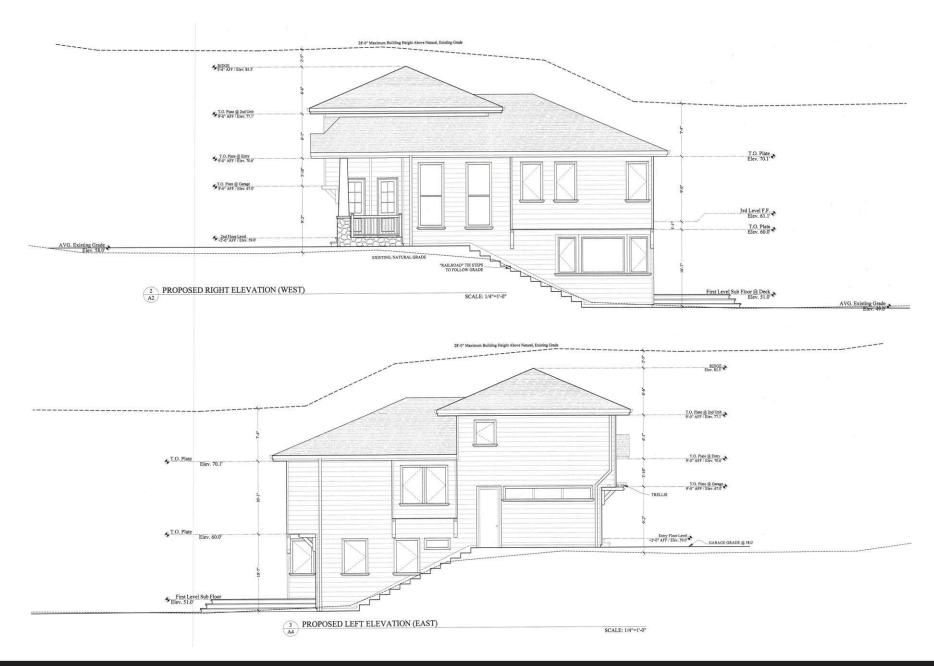
Owner/Applicant: Frank Vella/Steve Semprevivo / Edward Love Attachment: C





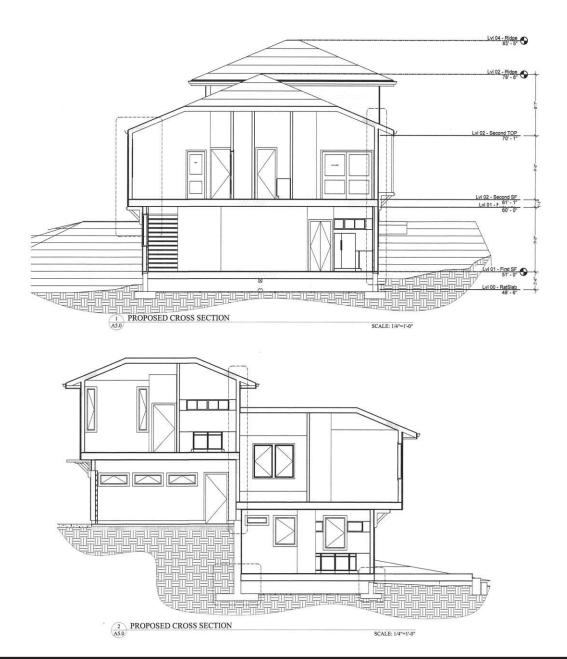
Owner/Applicant: Frank Vella/Steve Semprevivo / Edward Love

Attachment: C



Owner/Applicant: Frank Vella/Steve Semprevivo / Edward Love

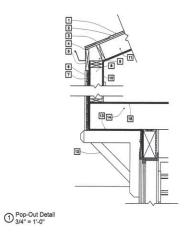
Attachment: C

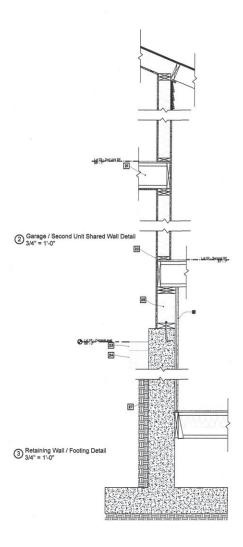


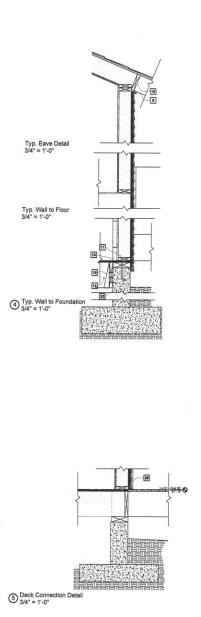
San Mateo County Planning Commission Meeting

Owner/Applicant: Frank Vella/Steve Semprevivo / Edward Love Attachment: C

File Numbers: **PLN 2015-00152**







San Mateo County Planning Commission Meeting

Owner/Applicant: Frank Vella/Steve Semprevivo / Edward Love

File Numbers: **PLN 2015-00152**

Attachment: C

COUNTY OF SAN MATEO PLANNING AND BUILDING

ATTACHMENT D

County Government Center 455 County Center, 2nd Floor Redwood City, CA 94063 650-363-4161 T 650-363-4849 F www.planning.smcgov.org

May 10, 2016

Edward Love 720 Mill Street Half Moon Bay, CA 94019



Dear Mr. Love:

SUBJECT: Coastside Design Review Committee Recommendation of Approval

3rd Avenue, Miramar

APN 048-042-280; County File No. PLN 2015-00152

At its meeting of August 13, 2015, the San Mateo County Coastside Design Review Committee (CDRC) considered your application for design review permit to allow construction of a new 1,724 sq. ft., 2-story, single-family residence, plus a 400 sq. ft. attached 2-car garage, and a 551 sq. ft. second unit, on an existing 6,150 sq. ft. legal parcel, as part of a hearing-level Coastal Development Permit. No significant trees are proposed for removal.

Based on the plans, application forms and accompanying materials submitted, the Coastside Design Review Committee recommended approval of your project based on and subject to the following findings and conditions of approval:

FINDINGS

The Coastside Design Review Officer found that:

1. For the Environmental Review

Due to the presence of an intermittent stream, Arroyo de en Medio Creek, located approximately 30 feet from the subject site, a Mitigated Negative Declaration has been prepared for the project, pursuant to the California Environmental Quality Act (CEQA), Section 15070.

The Coastside Design Review Committee found that:

2. For the Design Review

The project has been reviewed under and found to be in compliance with the Design Review Standards for One-Family and Two-Family Residential Development in the Midcoast, Section 6565.20 of the San Mateo County Zoning Regulations, specifically elaborated as follows:



- a. The proposed design steps down the hillside in the same direction as the topography as it conforming it to existing grade (Section 6565.20(D)1e).
- b. The proposed architectural style, Contemporary Craftsman, is compatible with the dominant style of the neighborhood homes (Section 6565.20(D)2a).
- c. As proposed and conditioned, the proposed materials, such as hardiplank siding, stone and composition shingles, and earth tone colors as the project's color scheme of choice, make the project compatible with various architectural styles of the neighborhood. Condition No. 2.a requires the use of stone on the front risers (Section 6565.20(D)4).
- d. As proposed and conditioned, the proposed landscaping plan that includes drought tolerant, native and non-invasive species prevents adverse impacts to the site and surrounding areas and maintains the visual integrity of the proposed residence. Condition No. 2.b requires the removal of all "vinca major" and the substitution of any grass which shall be identified in the landscape plan. Condition No. 2.c requires pruning of the existing cypress tree to protect its shape and form and promote longevity. (Section 6565.20(F)1).

RECOMMENDED CONDITIONS OF APPROVAL

Current Planning Section

- 1. The project shall be constructed in compliance with the plans recommended for approval by the Coastside Design Review Committee on August 13, 2015. Any changes or revisions to the approved plans shall be submitted to the Design Review Officer for review and approval prior to implementation. Minor adjustments to the project may be approved by the Design Review Officer if they are consistent with the intent of and are in substantial conformance with this approval. Alternatively, the Design Review Officer may refer consideration of the revisions to the Coastside Design Review Committee, with applicable fees to be paid.
- 2. The applicant shall indicate the following on plans submitted for a building permit, as stipulated by the Coastside Design Review Committee:
 - a. Use stone on the front risers.
 - b. Remove of all "vinca major" and the substitute any grass which shall be identified in the landscape plan.
 - c. Prune the existing cypress tree to protect its shape and form and maintain health. Evidence of proper pruning shall be provided prior to final inspection of the building permit.

- 3. The applicant shall provide "finished floor elevation verification" to certify that the structure is actually constructed at the height shown on the submitted plans. The applicant shall have a licensed land surveyor or engineer establish a baseline elevation datum point in the vicinity of the construction site.
 - a. The applicant shall maintain the datum point so that it will not be disturbed by the proposed construction activities until final approval of the building permit.
 - b. This datum point and its elevation shall be shown on the submitted site plan. This datum point shall be used during construction to verify the elevation of the finished floors relative to the existing natural or to the grade of the site (finished grade).
 - c. Prior to Planning approval of the building permit application, the applicant shall also have the licensed land surveyor or engineer indicate on the construction plans: (1) the natural grade elevations at the significant corners (at least four) of the footprint of the proposed structure on the submitted site plan, and (2) the elevations of proposed finished grades.
 - d. In addition, (1) the natural grade elevations at the significant corners of the proposed structure, (2) the finished floor elevations, (3) the topmost elevation of the roof, and (4) the garage slab elevation must be shown on the plan, elevations, and cross-section (if one is provided).
 - e. Once the building is under construction, prior to the below floor framing inspection or the pouring of the concrete slab (as the case may be) for the lowest floor(s), the applicant shall provide to the Building Inspection Section a letter from the licensed land surveyor or engineer certifying that the lowest floor height, as constructed, is equal to the elevation specified for that floor in the approved plans. Similarly, certifications on the garage slab and the topmost elevation of the roof are required.
 - f. If the actual floor height, garage slab, or roof height, as constructed, is different than the elevation specified in the plans, then the applicant shall cease all construction and no additional inspections shall be approved until a revised set of plans is submitted to and subsequently approved by both the Building Official and the Community Development Director.
- 4. During project construction, the applicant shall, pursuant to Chapter 4.100 of the San Mateo County Ordinance Code, minimize the transport and discharge of stormwater runoff from the construction site into storm drain systems and water bodies by:
 - a. Using filtration materials on storm drain covers to remove sediment from dewatering effluent.
 - b. Stabilizing all denuded areas and maintaining erosion control measures continuously between October 1 and April 30.

- c. Removing spoils promptly, and avoiding stockpiling of fill materials, when rain is forecast. If rain threatens, stockpiled soils and other materials shall be covered with a tarp or other waterproof material.
- d. Storing, handling, and disposing of construction materials and wastes so as to avoid their entry to the storm drain system or water body.
- e. Avoiding cleaning, fueling or maintaining vehicles on-site, except in an area designated to contain and treat runoff.
- f. Limiting and timing application of pesticides and fertilizers to avoid polluting runoff.
- 5. The applicant shall include an erosion and sediment control plan meeting County guidelines on the plans submitted for the building permit. This plan shall identify the type and location of erosion control measures to be installed upon the commencement of construction in order to maintain the stability of the site and to prevent erosion and sedimentation off-site.
- 6. The applicant shall apply for a building permit and shall adhere to all requirements of the Building Inspection Section, the Department of Public Works and the Coastside Fire Protection District.
- 7. No site disturbances shall occur, including any grading or vegetation removal, until a building permit has been issued.
- 8. To reduce the impact of construction activities on neighboring properties, comply with the following:
 - All debris shall be contained on-site; a dumpster or trash bin shall be provided on-site during construction to prevent debris from blowing onto adjacent properties.
 The applicant shall monitor the site to ensure that trash is picked up and appropriately disposed of daily.
 - b. The applicant shall remove all construction equipment from the site upon completion of the use and/or need of each piece of equipment which shall include but not be limited to tractors, back hoes, cement mixers, etc.
 - c. The applicant shall ensure that no construction-related vehicles shall impede through traffic along the right-of-way on 3rd Avenue. All construction vehicles shall be parked on-site outside the public right-of-way or in locations which do not impede safe access on 3rd Avenue. There shall be no storage of construction vehicles in the public right-of-way.
- 9. The exterior color samples submitted to the Coastside Design Review Committee are approved. Color verification shall occur in the field after the applicant has applied the approved materials and colors but before a final inspection has been scheduled.

- 10. Installation of the approved landscape plan is required prior to final inspection.
- 11. Noise sources associated with demolition, construction, repair, remodeling, or grading of any real property shall be limited to the hours from 7:00 a.m. to 6:00 p.m. weekdays and 9:00 a.m. to 5:00 p.m. Saturdays. Said activities are prohibited on Sundays, Thanksgiving and Christmas (San Mateo Ordinance Code Section 4.88.360).

Building Inspection Section

12. The applicant shall apply for a building permit.

Granada Community Services District

13. Prior to the issuance of a building permit, the applicant shall obtain a sewer permit for a sewer connection via the required approval of a sewer permit variance.

Coastside County Water District

14. Prior to the issuance of a building permit, the applicant shall obtain a water service connection to include fire suppression plans for review and approval.

Department of Public

- 15. Prior to the issuance of the building permit, the applicant shall have prepared, by a registered civil engineer, a drainage analysis of the proposed project and submit it to the Department of Public Works for review and approval. The drainage analysis shall consist of a written narrative and a plan. The flow of the stormwater onto, over, and off of the property shall be detailed on the plan and shall include adjacent lands as appropriate to clearly depict the pattern of flow. The analysis shall detail the measures necessary to certify adequate drainage. Post-development flows and velocities shall not exceed those that existed in the pre-developed state. Recommended measures shall be designed and included in the improvement plans and submitted to the Department of Public Works for review and approval.
- 16. Prior to the issuance of the building permit, the applicant shall submit a driveway "Plan and Profile," to the Department of Public Works, showing the driveway access to the parcel (garage slab) complying with County Standards for driveway slopes (not to exceed 20%) and to County Standards for driveways (at the property line) being the same elevation as the center of the access roadway. When appropriate, as determined by the Department of Public Works, this plan and profile shall be prepared from elevations and alignment shown on the roadway improvement plans. The driveway plan shall also include and show specific provisions and details for both the existing and the proposed drainage patterns and drainage facilities.
- 17. No proposed construction work within the County right-of-way shall begin until County requirements for the issuance of an encroachment permit, including review of the plans.

- have been met and an encroachment permit issued. Applicant shall contact a Department of Public Works Inspector 48 hours prior to commencing work in the right-of-way.
- 18. Prior to the issuance of the building permit, the applicant will be required to provide payment of "roadway mitigation fees" based on the square footage (assessable space) of the proposed building per Ordinance No. 3277.
- 19. The applicant shall demonstrate, to the satisfaction of the Department of Public Works and the appropriate Fire District or Fire Marshal, that the existing road access from the nearest "publicly" maintained roadway to the building site meets or exceeds the County's minimum standards for an "Interim Access Roadway," including provisions for existing and proposed drainage and drainage facilities. The applicant must also demonstrate that appropriate turnouts and a turnaround, meeting Fire Marshal requirements, exist or can be provided, if applicable.

Coastside Fire Protection District

- 20. Smoke detectors which are hardwired: As per the California Building Code, State Fire Marshal Regulations, and Coastside Fire Protection District Ordinance No. 2013-03, the applicant is required to install State Fire Marshal approved and listed smoke detectors which are hardwired, interconnected, and have battery backup. These detectors are required to be placed in each new and reconditioned sleeping room and at a point centrally located in the corridor or area giving access to each separate sleeping area. In existing sleeping rooms, areas may have battery powered smoke alarms. A minimum of one detector shall be placed on each floor. Smoke detectors shall be tested and approved prior to the building final.
- 21. Add note to plans: Smoke alarms/detectors are to be hardwired, interconnected, or with battery backup. Smoke alarms to be installed per manufacturer's instruction and NFPA 72.
- 22. Add note to plans: Escape or rescue windows shall have a minimum net clear openable area of 5.7 sq. ft.; 5.0 sq. ft. allowed at grade. The minimum net clear openable height dimension shall be 24 inches. The net clear openable width dimension shall be 20 inches. Finished sill height shall be not more than 44 inches above the finished floor.
- 23. Identify rescue windows in each bedroom and verify that they meet all requirements. Add this to plans.
- 24. Occupancy Separation: As per the 2010 CBC, Section 406.1.4, a 1-hour occupancy separation wall shall be installed with a solid core, 20-minute fire rated, self-closing door assembly with a smoke gasket between the garage and the residence. All electrical boxes installed in rated walls shall be metal or protected.

- 25. Address numbers: As per Coastside Fire Protection District Ordinance No. 2013-03, building identification shall be conspicuously posted and visible from the street. (TEMPORARY ADDRESS NUMBERS SHALL BE POSTED PRIOR TO COMBUSTIBLES BEING PLACED ON-SITE.) The letters/numerals for permanent address signs shall be 4 inches in height with a minimum 3/4-inch stroke. Such letters/numerals shall be internally illuminated and facing the direction of access. Finished height of bottom of address light unit shall be greater than or equal to 6 feet from the finished grade. When the building is served by a long driveway or is otherwise obscured, a 6-inch by 18-inch green reflective metal sign with 3-inch reflective numbers/letters similar to Hy-Ko 911 or equivalent shall be placed at the entrance from the nearest public roadway. See Fire Ordinance for standard sign.
- 26. Add the following note to the plans: New residential buildings shall have internally illuminated address numbers contrasting with the background so as to be seen from the public way fronting the building. Residential address numbers shall be at least 6 feet above the finished surface of the driveway. Where buildings are located remotely to the public roadway, additional signage at the driveway/roadway entrance leading to the building and/or on each individual building shall be required by the Coastside Fire Protection District. This remote signage shall consist of a 6-inch by 18-inch green reflective metal sign with 3-inch reflective numbers/letters similar to Hy-Ko 911 or equivalent.
- 27. Roof covering: As per Coastside Fire Protection District Ordinance No. 2013-03, the roof covering of every new building or structure, and materials applied as part of a roof covering assembly, shall have a minimum fire rating of Class "B" or higher as defined in the current edition of the California Building Code.
- 28. Vegetation management: As per the Coastside Fire Protection District Ordinance No. 2013-03, the 2013 California Fire Code and Public Resources Code 4291:
 - a. A fuel break of defensible space is required around the perimeter of all structures to a distance of not less than 30 feet and may be required to a distance of 100 feet or to the property line. In SRA (State Responsible Area), the fuel break is 100 feet or to the property line.
 - b. Trees located within the defensible space shall be pruned to remove dead and dying portions, and limbed up 6 to 10 feet above the ground. New trees planted in the defensible space shall be located no closer than 10 feet to adjacent trees when fully grown or at maturity.
 - c. Remove that portion of any existing tree, which extends within 10 feet of the outlet of a chimney or stovepipe or is within 5 feet of any structure.
- 29. Add the following note to plans: The installation of an approved spark arrester is required on all chimneys, existing and new. Spark arresters shall be constructed of

- woven or welded wire screening of 12-gauge USA standard wire having openings not exceeding 1/2 inch.
- 30. Fire Access Roads: The applicant must have a maintained asphalt surface road for ingress and egress of fire apparatus. The San Mateo County Department of Public Works, the Coastside Fire Protection District Ordinance No. 2013-03, and the California Fire Code shall set road standards. As per the 2013 CFC, dead-end roads exceeding 150 feet shall be provided with a turnaround in accordance with Coastside Fire Protection District- specifications. As per the 2007 CFC, Section Appendix D, road width shall not be less than 20 feet. Fire access roads shall be installed and made serviceable prior to combustibles being placed on the project site and maintained during construction. Approved signs and painted curbs or lines shall be provided and maintained to identify fire access roads and state the prohibition of their obstruction. If the road width does not allow parking on the street (20-foot road) and on-street parking is desired, an additional improved area shall be developed for that use.
- 31. Fire apparatus roads to be a minimum of 20 feet wide with minimum of 35 feet centerline radius and a vertical clearance of 15 feet.
- 32. Fire apparatus access roads to be an approved all weather surface. Grades 15% or greater to be surfaced w/ asphalt, or brushed concrete. Grades 15 % or greater shall be limited to 150 feet in length with a minimum of 500 feet between the next section. For roads approved less than 20 feet, 20-foot wide turnouts shall be on each side of 15% or greater section. No grades over 20%. (Plan and profile required) CFC 503.
- 33. "No Parking Fire Lane" signs shall be provided on both sides of roads 20 to 26 feet wide and on one side of roads 26 to 32 feet wide.
- 34. Fire Hydrant: As per 2013 CFC, Appendix B and C, a fire district approved fire hydrant (Clow 960) must be located within 250 feet of the proposed single-family dwelling unit measured by way of drivable access. As per 2013 CFC, Appendix B the hydrant must produce a minimum fire flow of 1,000 gallons per minute (gpm) at 20 pounds per square inch (psi) residual pressure for 2 hours. Contact the local water purveyor for water flow details. Required: An approved fire hydrant (Clow 960) within 250 feet of your project that flows a minimum of 1,000 gpm at 20 pounds per square inch. Location of hydrant by way travel for fire apparatus ingress and egress. Fire Flows required before final.
- 35. Show location of fire hydrant on a site plan. A fire hydrant is required within 250 feet of the building and flow a minimum of 1,000 gallons per minute (gpm) at 20 pounds per square inch (psi). This information is to be verified by the water purveyor in a letter initiated by the applicant and sent to the Coastside Fire Protection District. If there is not a hydrant within 250 feet with the required flow, one will have to be installed at the applicant's expense.
- 36. Automatic Fire Sprinkler System: As per San Mateo County Building Standards and Coastside Fire Protection District Ordinance No. 2013-03, the applicant is required to

install an automatic fire sprinkler system throughout the proposed or improved dwelling and garage. All attic access locations will be provided with a pilot head on a metal upright. All areas that are accessible for storage purposes shall be equipped with fire sprinklers including closets and bathrooms. The only exception is small linen closets less than 24 sq. ft. with full depth shelving. The plans for this system must be submitted to the San Mateo County Planning and Building Department or the City of Half Moon Bay. A building permit will not be issued until plans are received, reviewed and approved. Upon submission of plans, the County or City will forward a complete set to the Coastside Fire Protection District for review. The fee schedule for automatic fire sprinkler systems shall be in accordance with Half Moon Bay Ordinance No. 2006-01. Fees shall be paid prior to plan review.

- 37. Exterior bell and interior horn/strobe are required to be wired into the required flow switch on your fire sprinkler system. The bell, horn/strobe and flow switch, along with the garage door opener, are to be wired into a separate circuit breaker at the main electrical panel and labeled.
- 38. All fire conditions and requirements must be incorporated into your building plans prior to building permit issuance. It is your responsibility to notify your contractor, architect and engineer of these requirements.

Please note that the decision of the Coastside Design Review Committee is a recommendation regarding the project's compliance with design review standards, not the final decision on this project, which requires a hearing-level Coastal Development Permit (CDP). The decision on the permit will take place at the Planning Commission meeting on **May 25, 2016**. For more information, please contact the project planner, Dennis P. Aguirre, at 650/363-1867, or by email at daguirre@smcgov.org.

To provide feedback, please visit the Department's Customer Survey at the following link: http://planning.smcgov.org/survey.

Dennis R. Aguirre

Since

Design Review Officer

DPA:pac - DPAAA0265_WPN.DOCX

cc: Dianne Whitaker, Architect

Linda Montalto-Patterson, Acting Miramar Community Representative

Steve Semprevivo

Frank Vella

ATTACHMENT E

COUNTY OF SAN MATEO, PLANNING AND BUILDING DEPARTMENT

NOTICE OF INTENT TO ADOPT MITIGATED NEGATIVE DECLARATION

A notice, pursuant to the California Environmental Quality Act of 1970, as amended (Public Resources Code 21,000, et seq.), that the following project: <u>New Vella/Semprevivo Single-Family Residence</u>, when adopted and implemented, will not have a significant impact on the environment.

FILE NO.: PLN 2015-00152

9 - 0

OWNER: Frank Vella and Steve Semprevivo

APPLICANT: Edward Love

ASSESSOR'S PARCEL NO.: 048-042-280

MAY 04 2016

POSTING

BESZ DE LA VEL

LOCATION: 3rd Avenue, unincorporated Miramar area of San Mateo County

PROJECT DESCRIPTION: The applicant requests approval of a Coastal Development Permit and Design Review Permit to allow construction of a new 1,724 sq. ft., two-story, single-family residence, plus a 400 sq. ft. attached two-car garage, and a 551 sq. ft. second unit, on an existing 6,150 sq. ft. legal parcel. One dead Monterey pine tree (36-inch dbh) is proposed for removal. Arroyo de en Medio Creek is located approximately 30 feet to the southeast of the parcel. The project is appealable to the California Coastal Commission.

FINDINGS AND BASIS FOR A NEGATIVE DECLARATION

The Current Planning Section has reviewed the initial study for the project and, based upon substantial evidence in the record, finds that:

- 1. The project, as proposed and mitigated, will not adversely affect water or air quality or increase noise levels substantially.
- 2. The project, as proposed and mitigated, will not have adverse impacts on the flora or fauna of the area.
- 3. The project, as proposed and mitigated, will not degrade the aesthetic quality of the area.
- 4. The project, as proposed, will not have adverse impacts on traffic or land use.
- 5. In addition, the project, as proposed and mitigated, will not:
 - a. Create impacts which have the potential to degrade the quality of the environment.
 - b. Create impacts which achieve short-term to the disadvantage of long-term environmental goals.

- c. Create impacts for a project which are individually limited, but cumulatively considerable.
- d. Create environmental effects which will cause substantial adverse effects on human beings, either directly or indirectly.

The County of San Mateo has, therefore, determined that the environmental impact of the project is less than significant.

<u>MITIGATION MEASURES</u> recommended for project implementation to avoid potentially significant effects:

<u>Mitigation Measure 1</u>: Any proposed construction or project related activities shall occur outside of the 30-foot buffer zone setback as required by the Local Coastal Program (LCP). Prior to the issuance of a building permit, the edge of the 30-feet buffer zone shall be surveyed in consultation with the biologist and added to the project survey and site plan for submittal and review by the Current Planning Section.

<u>Mitigation Measure 2</u>: Any initiation of project grading or construction or proposed trimming or removal of trees or shrubs shall occur only during bird non-nesting season (September 1 - February 14).

<u>Mitigation Measure 3</u>: In the event of initiation of project grading or construction or trimming or removal of trees or shrubs during the nesting season (February 15 - August 31), the applicant shall submit a pre-construction nesting bird survey prepared by a biologist.

<u>Mitigation Measure 4</u>: In the event that active nests are observed within the project site, suitable buffers shall be established, as determined by a qualified biologist, depending on the types of species observed, location of nests, and project construction activities conducted and may range from 25 to 75-foot buffers for passerine birds and up to 250-foot buffers for raptors.

<u>Mitigation Measure 5</u>: The property owner, applicant, and contractors must be prepared to carry out the requirements of California State law with regard to the discovery of human remains during construction, whether historic or prehistoric. In the event that any human remains are encountered during site disturbance, all ground-disturbing work shall cease immediately and the County coroner shall be notified immediately. If the coroner determines the remains to be Native American, the Native American Heritage Commission shall be contacted within 24 hours. A qualified archaeologist, in consultation with the Native American Heritage Commission, shall recommend subsequent measures for disposition of the remains.

Mitigation Measure 6: If archaeological and/or cultural resources are encountered during grading or construction activities, work shall be temporarily halted in the vicinity within 30 feet of the discovered materials and workers shall avoid altering the materials and their context until a qualified professional archaeologist has evaluated the situation and provided appropriate recommendations. The project applicant or archaeologist shall immediately notify the Current Planning Section of any discoveries made and shall provide the Current Planning Section with a copy of the archaeologist's report and recommendations prior to any further grading or construction activity in the vicinity.

<u>Mitigation Measure 7</u>: A discovery of a paleontological specimen during any phase of the project shall result in a work stoppage in the vicinity of the find until it can be evaluated by a

professional paleontologist. Should loss or damage be detected, additional protective measures or further action (e.g., resource removal), as determined by a professional paleontologist, shall be implemented to mitigate the impact.

<u>Mitigation Measure 8</u>: Prior to Planning approval of the building permit for the project, the applicant shall demonstrate compliance with the recommendations of the Geotechnical Study prepared by Sigma Prime Geosciences, Inc., dated April 21, 2010 (Geotechnical Study).

<u>Mitigation Measure 9</u>: Implement best management practices (BMPs) for erosion and sediment control during all phases of building to include pre- and post-construction activities.

<u>Mitigation Measure 10</u>: Prior to the beginning of any construction or grading activities, the applicant shall implement the approved erosion and sediment control plan. Erosion control measure deficiencies, as they occur, shall be immediately corrected. The goal is to prevent sediment and other pollutants from leaving the project site and to protect all exposed earth surfaces from erosive forces. Said plan shall adhere to the San Mateo Countywide Stormwater Pollution Prevention Program "General Construction and Site Supervision Guidelines," including:

- a. Stabilizing all denuded areas and maintaining erosion control measures continuously between October 1 and April 30. Stabilizing shall include both proactive measures, such as the placement of hay bales or coir netting, and passive measures, such as revegetating disturbed areas with plants propagated from seed collected in the immediate area.
- b. Storing, handling, and disposing of construction materials and wastes properly, so as to prevent their contact with stormwater.
- c. Controlling and preventing the discharge of all potential pollutants, including pavement cutting wastes, paints, concrete, petroleum products, chemicals, wash water or sediments, and non-stormwater discharges to storm drains and watercourses.
- d. Using sediment controls or filtration to remove sediment when dewatering the site and obtaining all necessary permits.
- e. Avoiding cleaning, fueling, or maintaining vehicles on-site, except in a designated area where wash water is contained and treated.
- f. Delineating with field markers clearing limits, easements, setbacks, sensitive or critical areas, buffer zones, trees, and drainage courses.
- g. Protecting adjacent properties and undisturbed areas from construction impacts using vegetative buffer strips, sediment barriers or filters, dikes, mulching, or other measures as appropriate.
- h. Performing clearing and earth-moving activities only during dry weather.
- i. Limiting and timing application of pesticides and fertilizers to prevent polluted runoff.
- j. Limiting construction access routes and stabilizing designated access points.

- k. Avoiding tracking dirt or other materials off-site; cleaning off-site paved areas and sidewalks using dry sweeping methods.
- I. The contractor shall train and provide instructions to all employees and subcontractors regarding the construction best management practices.
- m. The approved erosion and sediment control plan shall be implemented prior to the beginning of construction.

<u>Mitigation Measure 11</u>: The applicant shall implement erosion control measures prior to the beginning of grading or construction operations. Such activities shall not commence until the associated building permit for the project has been issued.

<u>Mitigation Measure 12</u>: The project shall include water runoff prevention measures for the operation and maintenance of the project for the review and approval by the Community Development Director. The project shall identify best management practices (BMPs) appropriate to the uses conducted on-site to effectively prohibit the discharge of pollutants with stormwater runoff and other water runoff produced from the project.

RESPONSIBLE AGENCY CONSULTATION: None.

<u>INITIAL STUDY</u>: The San Mateo County Current Planning Section has reviewed the Environmental Evaluation of this project and has found that the probable environmental impacts are less than significant. A copy of the initial study is attached.

REVIEW PERIOD: May 4, 2016 to May 24, 2016

All comments regarding the correctness, completeness, or adequacy of this Negative Declaration must be received by the County Planning and Building Department, 455 County Center, Second Floor, Redwood City, no later than 5:00 p.m., May 24, 2016.

CONTACT PERSON

Dennis P. Aguirre Project Planner, 650/363-1867 daguirre@smcgov.org

Dennis P. Aguirre, Project Planner

DPA:pac – DPAAA0232_WPH.DOCX

County of San Mateo Planning and Building Department

INITIAL STUDY ENVIRONMENTAL EVALUATION CHECKLIST

(To Be Completed by Planning Department)

- 1. **Project Title:** New Vella/Semprevivo Single-Family Residence
- 2. County File Number: PLN 2015-00152
- 3. **Lead Agency Name and Address:** County of San Mateo Planning and Building Department, 455 County Center, Second Floor, Redwood City, CA 94063
- 4. Contact Person and Phone Number: Dennis P. Aguirre, Project Planner, 650/363-1867
- 5. **Project Location:** 3rd Avenue, unincorporated Miramar area of San Mateo County
- 6. Assessor's Parcel Number and Size of Parcel: 048-042-280; 6,150 sq. ft.
- 7. **Project Sponsor's Name and Address:** Frank Vella and Steve Semprevivo, 758 Vasques Drive, Half Moon Bay
- 8. **General Plan Designation:** Medium High Density Residential
- 9. **Zoning:** R-1/S-17/DR/CD (Single-Family Residential District/S-17 Combining District with 5,000 sq. ft. minimum parcel size/Design Review/Coastal Development)
- 10. **Description of the Project:** The applicant requests approval of a Coastal Development Permit and Design Review Permit to allow construction of a new 1,724 sq. ft., two-story, single-family residence, plus a 400 sq. ft. attached two-car garage, and a 551 sq. ft. second unit, on an existing 6,150 sq. ft. legal parcel. One dead Monterey pine tree (36-inch dbh) is proposed for removal. Arroyo de en Medio Creek is located approximately 30 feet to the southeast of the parcel. The project is appealable to the California Coastal Commission.
- 11. **Surrounding Land Uses and Setting:** The project site is a vacant lot located on 3rd Avenue in the unincorporated Miramar area of San Mateo County, within a general area of developed parcels. The subject site is mildly sloped (approximately 10%) in topography with vegetation consisting of non-native invasive plant species, ruderal and disturbed vegetation, and areas of riparian vegetation. An intermittent stream, Arroyo de en Medio, runs along the southern boundary of the site. 3rd Avenue westward and developed parcels to the north, south and west bound this parcel.
- 12. Other Public Agencies Whose Approval is Required: None

ENVIRONMENTAL FACTORS POTENTIALLY AFFECTED

There are environmental factors that would be potentially be affected by this project, involving at least one impact that is a "Potentially Significant Impact" or "Significant Unless Mitigated", as indicated by the checklist on the following pages.

	Aesthetics		Climate Change		Population/Housing
	Agricultural and Forest Resources		Hazards and Hazardous Materials		Public Services
	Air Quality	Х	Hydrology/Water Quality		Recreation
Χ	Biological Resources		Land Use/Planning		Transportation/Traffic
Χ	Cultural Resources		Mineral Resources		Utilities/Service Systems
Χ	Geology/Soils		Noise	Х	Mandatory Findings of Significance

EVALUATION OF ENVIRONMENTAL IMPACTS

- 1. A brief explanation is required for all answers except "No Impact" answers that are adequately supported by the information sources a lead agency cites. A "No Impact" answer is adequately supported if the referenced information sources show that the impact simply does not apply to projects like the one involved (e.g., the project falls outside a fault rupture zone). A "No Impact" answer should be explained where it is based on project-specific factors as well as general standards (e.g., the project will not expose sensitive receptors to pollutants, based on a project-specific screening analysis).
- 2. All answers must take account of the whole action involved, including off-site as well as on-site, cumulative as well as project-level, indirect as well as direct, and construction as well as operational impacts.
- 3. Once the lead agency has determined that a particular physical impact may occur, then the checklist answers must indicate whether the impact is potentially significant, less than significant with mitigation, or less than significant. "Potentially Significant Impact" is appropriate if there is substantial evidence that an effect may be significant. If there are one or more "Potentially Significant Impact" entries when the determination is made, an EIR is required.
- 4. "Negative Declaration: Less Than Significant with Mitigation Incorporated" applies where the incorporation of mitigation measures has reduced an effect from "Potentially Significant Impact" to a "Less Than Significant Impact." The lead agency must describe the mitigation measures, and briefly explain how they reduce the effect to a less than significant level (mitigation measures from "Earlier Analyses," as described in 5. below, may be cross-referenced).
- 5. Earlier analyses may be used where, pursuant to the tiering, program EIR, or other CEQA process, an effect has been adequately analyzed in an earlier EIR or negative declaration (Section 15063(c)(3)(D)). In this case, a brief discussion should identify the following:
 - a. Earlier Analysis Used. Identify and state where they are available for review.

- b. Impacts Adequately Addressed. Identify which effects from the above checklist were within the scope of and adequately analyzed in an earlier document pursuant to applicable legal standards, and state whether such effects were addressed by mitigation measures based on the earlier analysis.
- c. Mitigation Measures. For effects that are "Less Than Significant with Mitigation Measures Incorporated," describe the mitigation measures which were incorporated or refined from the earlier document and the extent to which they address site-specific conditions for the project.
- 6. Lead agencies are encouraged to incorporate into the checklist references to information sources for potential impacts (e.g., general plans, zoning ordinances). Reference to a previously prepared or outside document should, where appropriate, include a reference to the page or pages where the statement is substantiated.
- 7. Supporting Information Sources. Sources used or individuals contacted should be cited in the discussion.

1.	AESTHETICS. Would the project:						
		Potentially Significant Impacts	Significant Unless Mitigated	Less Than Significant Impact	No Impact		
1.a.	Have a significant adverse effect on a scenic vista, views from existing residential areas, public lands, water bodies, or roads?			Х			

Discussion: The proposed project site is not located within any designated State or County Scenic Corridor. The site is would not visible from Cabrillo Highway due to existing mature vegetation and proposed landscaping that provide screening for the project and minimize any significant visual impacts from this main thoroughfare. The project is located in a Design Review (DR) District. The Coastside Design Review Committee (CDRC) considered the project at its August 13, 2015 meeting, and recommended approval of the project, as submitted.

Source: Project Plans, Field Observation and County GIS Resource Maps.

resources, inclu trees, rock outc	mage or destroy scenic iding, but not limited to, roppings, and historic a state scenic highway?			Х		
--------------------------------------	--	--	--	---	--	--

Discussion: Reference response to Section 1.a., above.

Source: Project Plans, Field Observation and County GIS Resource Maps.

1.c. Significantly degrade the exist character or quality of the site surroundings, including significhange in topography or grourelief features, and/or developridgeline?	and its cant nd surface			Х				
Discussion: The project involves only minor grading (approximately 60 cubic yards associated with a new retaining wall necessary for the split-level home design) and would not involve significant change in existing site topography. The project is consistent with the existing residential character of the neighborhood, as determined by the CDRC. Source: Project Plans and Field Observation.								
Create a new source of significant or glare that would adversely or nighttime views in the area?	cant light affect day			Х				
Discussion: As the project involves the installation of exterior lighting fixtures that are downward directed, as required by the Design Review standards, no significant source of light and glare will be created that would affect views in the area. Source: Project Plans and San Mateo County Zoning Regulations.								
1.e. Be adjacent to a designated S Highway or within a State or C Scenic Corridor?				Х				
Discussion: Reference response to Source: Project Plans and Field Obs		, above.						
1.f. If within a Design Review Dist with applicable General Plan of Ordinance provisions?				Х				
Discussion: The subject parcel is zoned R-1/S-17/DR/CD (Single-Family Residential District/S-17 Combining District with 5,000 sq. ft. minimum parcel size/Design Review/Coastal Development). The project is subject to the approval of a Coastal Development Permit and Design Review Permit, pursuant to Sections 6328.4, and 6565.3 of the San Mateo County Zoning Regulations. The project, as proposed, is generally consistent with these regulations. The proposed development conforms to the use requirements of the R-1 Zoning District and the development standards of the S-17 Zoning District.								
Source: Project Plans and San Mate	o County Zo	ning Regulation	ons.					
1.g. Visually intrude into an area h natural scenic qualities?	aving			Х				
Discussion: The project site is borded north, south and west bound this part houses in the area. As mitigated, the	el. The prop	osed residend	ce would blend	d in with existing	ng			

associated riparian vegetation, located at the rear of the parcel. Reference response to Section 1.a., above.

Source: Project Plans and Field Observation.

2. AGRICULTURAL AND FOREST RESOURCES. In determining whether impacts to agricultural resources are significant environmental effects, lead agencies may refer to the California Agricultural Land Evaluation and Site Assessment Model (1997) prepared by the California Department of Conservation as an optional model to use in assessing impacts on agriculture and farmland. In determining whether impacts to forest resources, including timberland, are significant environmental effects, lead agencies may refer to information compiled by the California Department of Forestry and Fire Protection regarding the State's inventory of forestland, including the Forest and Range Assessment Project and the Forest Legacy Assessment Project; and forest carbon measurement methodology provided in Forest Protocols adopted by the California Air Resources Board. Would the project:

	et	Potentially Significant Impacts	Significant Unless Mitigated	Less Than Significant Impact	No Impact
2.a.	For lands outside the Coastal Zone, convert Prime Farmland, Unique Farmland, or Farmland of Statewide Importance (Farmland) as shown on the maps prepared pursuant to the Farmland Mapping and Monitoring Program of the California Resources Agency, to nonagricultural use?				X

Discussion: N/A. The project site does not contain farmland and is not located in an agricultural zoning district, nor is it adjacent to such lands. The project site does not contain an open space easement and is not subject to a Williamson Act contract.

Source: Project Plans and Field Observation.

2.b.	Conflict with existing zoning for agricultural use, an existing Open Space Easement, or a Williamson Act contract?		Х
	ussion: Reference response to Section 2.a.	, above.	
2.c.	Involve other changes in the existing		Х

2.c. Involve other changes in the existing environment which, due to their location or nature, could result in conversion of Farmland to non-agricultural use or conversion of forestland to non-forest use?

	ussion: Reference response to Section 2.a. ce: Project Plans and Field Observation.	, above.		
2.d.	For lands within the Coastal Zone, convert or divide lands identified as Class I or Class II Agriculture Soils and Class III Soils rated good or very good for artichokes or Brussels sprouts?			Х
Disc	ussion: Reference response to Section 2.a.	, above.		
Sour	ce: Project Plans and Field Observation.			
2.e.	Result in damage to soil capability or loss of agricultural land?			Х
Disc	ussion: Reference response to Section 2.a.	, above.		
Sour	ce: Project Plans and Field Observation.			
Sour 2.f.	Conflict with existing zoning for, or cause rezoning of, forestland (as defined in Public Resources Code Section 12220(g)), timberland (as defined by Public Resources Code Section 4526), or timberland zoned Timberland Production (as defined by Government Code Section 51104(g))? Note to reader: This guestion seeks to address the			X

forestland/timberland.

Source: Project Plans and Field Observation.

3. AIR QUALITY. Where available, the significance criteria established by the applicable air quality management or air pollution control district may be relied upon to make the following determinations. Would the project:

		Potentially Significant Impacts	Significant Unless Mitigated	Less Than Significant Impact	No Impact
3.a.	Conflict with or obstruct implementation of the applicable air quality plan?			Х	

Discussion: The construction of the new residence may result in temporary generation of pollutants related to construction and minor earthwork (60 cubic yards). However, the proposed single family residential use would not result in the regular generation of air pollutants. Section

Qualit single mitiga	3 (Exemption, Sources and Operations) or Management District exempts sources of a family dwelling used solely for residential tion measures are necessary.	f air pollution a purposes, as	associated with well as road co	h construction onstruction. N	of a lo			
	e: Bay Area Air Quality Management Distrements.	trict (BAAQIVIL) Regulation 2	z, Ruie 1: Gei	nerai			
3.b.	Violate any air quality standard or contribute significantly to an existing or projected air quality violation?			Х				
	ssion: Reference response to Section 3.8 e: BAAQMD Regulation 2, Rule 1: Gene		ents.					
3.c.	Result in a cumulatively considerable net increase of any criteria pollutant for which the project region is non-attainment under an applicable Federal or State ambient air quality standard (including releasing emissions which exceed quantitative thresholds for ozone precursors)?		7		Х			
	ssion: Reference response to Section 3.							
Sourc	e: BAAQMD Regulation 2, Rule 1: Gene	ral Requireme	ents.					
3.d.	Expose sensitive receptors to significant pollutant concentrations, as defined by BAAQMD?				X			
Discu	ssion: Reference response to Section 3.	a., above.						
Sourc	e: BAAQMD Regulation 2, Rule 1: Gene	ral Requireme	ents.					
3.e.	Create objectionable odors affecting a significant number of people?				Х			
constr would prope	Discussion: While project construction for the new residence may create temporary construction-related odors, the project would not result in the regular generation of odors, nor would temporary odors affect a significant number of people, as the project is located on private property within a single-family residential neighborhood. Source: Project Application/Plans.							
3.f.	Generate pollutants (hydrocarbon, thermal odor, dust or smoke particulates, radiation, etc.) that will violate existing standards of air quality on-site or in the surrounding area?			Х				

Discussion: Reference response to Section 3.a., above.

Source: BAAQMD Regulation 2, Rule 1: General Reguirements.

4. BIOLOGICAL RESOURCES. Would the project:

		Potentially Significant Impacts	Significant Unless Mitigated	Less Than Significant Impact	No Impact
4.a.	Have a significant adverse effect, either directly or through habitat modifications, on any species identified as a candidate, sensitive, or special status species in local or regional plans, policies, or regulations, or by the California Department of Fish and Wildlife or U.S. Fish and Wildlife Service?		X		

Discussion: A Biological Constraints and Environmentally Sensitive Habitat Areas Assessment (Biological Report), dated January 25, 2016, was prepared by WRA Environmental Consultants (Biological Report), included as Attachment B. The Biological Report examines the project site as well as well as areas around it within a designated "study area." The Biological Report finds that the study area consists of undeveloped ruderal uplands and Arroyo de en Medio, an intermittent stream located southeasterly of the site. The Biological Report also indicates that the study area includes arroyo willow scrub, which is considered riparian corridor. However, a majority of Arroyo de en Medio Creek in the study area does not contain riparian vegetation and in these areas the buffer is extended 30-feet from the midpoint of the creek. The 30-feet riparian setback for development on the project site is shown in Figure 2 of Attachment B. The Biological report also finds that one special-status and several non-special-status bird species have potential to nest within the study area. No special-status plant species have potential to be present. No rare, endangered, or unique species have potential to be present. The following mitigation measures, which are recommendations of the Biological Report, help to ensure that potential impacts to both special-status and non-special-status bird species are mitigated to a less than significant level:

<u>Mitigation Measure 1</u>: Any proposed construction or project related activities shall occur outside of the 30-foot buffer zone setback as required by the Local Coastal Program (LCP). Prior to the issuance of a building permit, the edge of the 30-feet buffer zone shall be surveyed in consultation with the biologist and added to the project survey and site plan for submittal and review by the Current Planning Section.

<u>Mitigation Measure 2</u>: Any initiation of project grading or construction or proposed trimming or removal of trees or shrubs shall occur only during bird non-nesting season (September 1 - February 14).

<u>Mitigation Measure 3</u>: In the event of initiation of project grading or construction or trimming or removal of trees or shrubs during the nesting season (February 15 - August 31), the applicant shall submit a pre-construction nesting bird survey prepared by a biologist.

<u>Mitigation Measure 4</u>: In the event that active nests are observed within the project site, suitable buffers shall be established, as determined by a qualified biologist, depending on the types of

	s observed, location of nests, and project co 5 to 75-foot buffers for passerine birds and o				ange
(Biolog	e: Biological Constraints and Environmenta gical Report), dated January 25, 2016, by W y General Plan Sensitive Habitats and GIS F	RA Environme	ental Consulta		0
4.b.	Have a significant adverse effect on any riparian habitat or other sensitive natural community identified in local or regional plans, policies, and regulations or by the California Department of Fish and Wildlife or U.S. Fish and Wildlife Service?		X		
Discu	ssion: Reference response to Section 4.a.,	above.			
CONTRACT STREET, SAN	e: San Mateo County General Plan Sensition otic Survey Reports.	ve Habitats an	d GIS Resour	ce Maps, Eval	uation
4.c.	Have a significant adverse effect on federally protected wetlands as defined by Section 404 of the Clean Water Act (including, but not limited to, marsh, vernal pool, coastal, etc.) through direct removal, filling, hydrological interruption, or other means?	÷		Х	
Discu	ssion: The project site does not contain fed	derally protecte	ed wetlands.	72.00	
Sourc	e: San Mateo County General Plan Sensiti otic Survey Reports.			ce Maps, Eva	luation
4.d.	Interfere significantly with the movement of any native resident or migratory fish or wildlife species or with established native resident migratory wildlife corridors, or impede the use of native wildlife nursery sites?			Х	
signific directly site. T sites.	ssion: Reference response to Section 4.a. cantly with the movement of any native residual affect Arroyo de en Medio Creek, which is the project does not contain and, therefore, e: San Mateo County General Plan Sensiti	lent or migrato located appro would not imp	ory fish as the eximately 30 fe ede the use o	project would eet from the pr f native wildlife	not oject e nursery
	otic Survey Reports.				
4.e.	Conflict with any local policies or ordinances protecting biological resources, such as a tree preservation policy or	¥		Х	

ordinance (including the County Heritage and Significant Tree Ordinances)?							
Discussion: While no heritage trees are present and one significant tree is present, no live trees are proposed for removal. One dead Monterey pine tree (36-inch dbh) is proposed for removal. Source: Project Plans, Field Observation.							
4.f. Conflict with the provisions of an adopted Habitat Conservation Plan, Natural Conservation Community Plan, other approved local, regional, or State habitat conservation plan?		Х					
Discussion: As proposed and mitigated, the residence would be located a minimum of 30 feet from riparian vegetation and in areas of no riparian vegetation 30 feet from the centerline of the creek, as required by the Local Coastal Program. The project does not involve the removal of riparian vegetation or associated sensitive habitat. Source: San Mateo County General Plan Sensitive Habitats and GIS Resource Maps.							
4.g. Be located inside or within 200 feet of a marine or wildlife reserve?			Х				
Discussion: The site is not located inside or with	nin 200 feet of a marine or v	vildlife reserve.					
Source: San Mateo County General Plan Sensiti	ive Habitats and GIS Reso	ırce Maps.					
4.h. Result in loss of oak woodlands or other non-timber woodlands?			Х				
Discussion: Reference response to Section 4.e.	, above.						
Source: San Mateo County General Plan Sensiti	ive Habitats and GIS Reso	urce Maps.					

5.	CULTURAL RESOURCES. Would the project:					
		Potentially Significant Impacts	Significant Unless Mitigated	Less Than Significant Impact	No Impact	
5.a.	Cause a significant adverse change in the significance of a historical resource as defined in CEQA Section 15064.5?		Х			

Discussion: The following mitigation measure has been recommended to ensure that potential impacts are mitigated to a less than significant level for historical resources:

<u>Mitigation Measure 5</u>: The property owner, applicant, and contractors must be prepared to carry out the requirements of California State law with regard to the discovery of human remains during construction, whether historic or prehistoric. In the event that any human remains are encountered during site disturbance, all ground-disturbing work shall cease immediately and the County coroner shall be notified immediately. If the coroner determines the remains to be Native American, the

gist, in	American Heritage Commission shall be consultation with the Native American Heriures for disposition of the remains.						
	e: Project Application/Plans, San Mateo Co rces File System Results.	ounty General	Plan and Cali	fornia Historica	al		
5.b.	Cause a significant adverse change in the significance of an archaeological resource pursuant to CEQA Section 15064.5?		Х				
Discussion: Staff forwarded the project referral to California Historical Resources Information System (CHRIS) for review and comments. Based on the review of their records, Study #003082 (Dietz 1970) identified no cultural resources existed on the project area (see Attachment D). Due to this passage of time since the study, the corresponding recommendation from CHRIS requires that a qualified archaeologist conduct further field studies for the entire project area. The applicant will submit this study for review prior to the Planning Commission meeting in order for staff to prepare an updated status on potential environmental impacts. In the event that archaeological resources could be potentially significantly impacted by the project, the Initial Study/Negative Declaration will be revised and re-circulated, pursuant to California Environmental Quality Act (CEQA).							
mitigat	llowing mitigation measure is also recomme ed to a less than significant level in the eve ntered during grading or construction activit	nt that archae			urces are		
Mitigation Measure 6: If archaeological and/or cultural resources are encountered during grading or construction activities, work shall be temporarily halted in the vicinity within 30 feet of the discovered materials and workers shall avoid altering the materials and their context until a qualified professional archaeologist has evaluated the situation and provided appropriate recommendations. The project applicant or archaeologist shall immediately notify the Current Planning Section of any discoveries made and shall provide the Current Planning Section with a copy of the archaeologist's report and recommendations prior to any further grading or construction activity in the vicinity.							
Sourc	e: Project Application/Plans and San Mate	o County Gen	eral Plan.				
5.c.	Directly or indirectly destroy a unique paleontological resource or site or unique geologic feature?		X				
	ssion: The following mitigation measure has are mitigated to a less than significant levered:						
shall re paleon (e.g., r mitigat	tion Measure 7: A discovery of a paleonto esult in a work stoppage in the vicinity of the tologist. Should loss or damage be detected esource removal), as determined by a profese the impact.	e find until it ca ed, additional p essional paleo	n be evaluate protective mea ntologist, shall	d by a profess sures or furthe	sional er action		
Source	e: Project Application/Plans and San Mate	County Gene	eral Plan.				
5.d.	Disturb any human remains, including those interred outside of formal cemeteries?				Х		

Discussion: Reference response to Section 5.a., above.

Source: Project Application/Plans and San Mateo County General Plan.

6.	GEOLOGY AND SOILS. Would the proje	ct:			
		Potentially Significant Impacts	Significant Unless Mitigated	Less Than Significant Impact	No Impact
6.a.	Expose people or structures to potential significant adverse effects, including the risk of loss, injury, or death involving the following, or create a situation that results in:				
	i. Rupture of a known earthquake fault, as delineated on the most recent Alquist-Priolo Earthquake Fault Zoning Map issued by the State Geologist for the area or based on other significant evidence of a known fault?	25	X		
	Note: Refer to Division of Mines and Geology Special Publication 42 and the County Geotechnical Hazards Synthesis Map.			8	

Discussion: A Geotechnical Study prepared by Sigma Prime Geosciences, Inc., dated April 21, 2010 (Geotechnical Study), submitted for the project, determined the following:

"Fault Rupture - The site is not located in the Alquist-Priolo special studies area or zone where fault rupture is considered likely (California Division of Mines and Geology, 1974). Therefore, active faults are not believed to exist beneath the site, and the potential for fault rupture to occur at the site is low, in our opinion."

To incorporate the full recommendations of the Geotechnical Study the following mitigation measure has been added:

<u>Mitigation Measure 8</u>: Prior to Planning approval of the building permit for the project, the applicant shall demonstrate compliance with the recommendations of the Geotechnical Study prepared by Sigma Prime Geosciences, Inc., dated April 21, 2010 (Geotechnical Study).

Source: San Mateo County Geotechnical Hazards Synthesis Map, California Geological Survey - Alquist-Priolo Earthquake Fault Zones, Project Plans, Field Observation, County GIS Resource Maps, and Geotechnical Study prepared by Sigma Prime Geosciences, Inc., dated April 21, 2010.

ii. Strong seismic ground shaking?	ii. Strong seismic ground shaking?		X			
------------------------------------	------------------------------------	--	---	--	--	--

Discussion: The following discussion is from on the Geotechnical Report cited above:

"Ground Shaking - The site is located in an active seismic area. Moderate to large earthquakes are probable along several active faults in the greater Bay Area over a 30- to 50-year design life. Strong ground shaking should therefore be expected several times during the design life of the structure, as

is typical for sites throughout the Bay Area. The improvements should be designed and constructed in accordance with current earthquake resistance standards."

Mitigation Measure 8 has been added to require the project to comply with the full recommendations of the Geotechnical Study.

Source: San Mateo County Geotechnical Hazards Synthesis Map, California Geological Survey - Alquist-Priolo Earthquake Fault Zones, Project Plans, Field Observation, County GIS Resource Maps, and Geotechnical Study prepared by Sigma Prime Geosciences, Inc., dated April 21, 2010.

	Seismic-related ground failure, including liquefaction and differential settling?	X		
--	---	---	--	--

Discussion: The following discussion is based on the Report cited above:

"Differential Compaction - Differential compaction occurs during moderate and large earthquakes when soft or loose, natural or fill soils are densified and settle, often unevenly across a site. Due to the upper 11 feet of loose sand, differential compaction is likely to occur during an earthquake, with about 1 to 2 inches of differential settlement estimated. The likelihood of significant structural damage to the structure from differential compaction is low, however, precautions should be made to prevent expensive cosmetic damage."

"Liquefaction – Liquefaction occurs when loose, saturated sandy soils lose strength and flow like a liquid during earthquake shaking. Ground settlement often accompanies liquefaction. Soils most susceptible to liquefaction are saturated, loose, silty sands, and uniformly graded sands. Loose sands were found below the water table. Therefore, in our opinion, the likelihood of liquefaction occurring at this site is high. Liquefaction is estimated to result in as much as 2 inches of vertical settlement, based on Idriss and Boulanger (2008). Lateral spreading toward the nearby creek is difficult to quantify. The maximum amount that may be expected adjacent to the creek is about 21 inches (Idriss and Boulanger, 2008). At the house location, this value is likely to be lower. It is our opinion that about 5 to 10 inches of lateral spreading may be possible."

As the site may be subject to liquefaction-induced ground deformation, the Geotechnical Study recommends either a reinforced mat foundation or a pier and grade bean foundation. Mitigation Measure 8 has been added to require the project to comply with the full recommendations of the Geotechnical Study.

Source: San Mateo County Geotechnical Hazards Synthesis Map, California Geological Survey - Alquist-Priolo Earthquake Fault Zones, Project Plans, Field Observation, County GIS Resource Maps, and Geotechnical Study prepared by Sigma Prime Geosciences, Inc., dated April 21, 2010.

iv. Landslides?		Х	
-----------------	--	---	--

Discussion: The parcel has been designated as an area with Landslide Susceptibility I based on information gathered from the U.S. Geological Survey. Such areas have the lowest susceptibility to soil instability and a decreased potential for occurrences of a landslide.

Mitigation Measure 8 has been added to require the project to comply with the full recommendations of the Geotechnical Study.

Source: State of California Seismic Hazard Zone Map/San Mateo County Landslide Susceptibility Map and Geotechnical Study prepared by Sigma Prime Geosciences, Inc., dated April 21, 2010

	v. Coastal cliff/bluff instability or erosion?				X			
	Note to reader: This question is looking at instability under current conditions. Future, potential instability is looked at in Section 7 (Climate Change).							
Discus	ssion: N/A. The site is not located on or a	djacent to a cli	ff or bluff.					
Source	e: Project Plans/County GIS Resource Ma	٥.						
6.b.	Result in significant soil erosion or the loss of topsoil?		Х					
Mitigat	Discussion: The project involves minor earthwork of approximately 60 cubic yards. The addition of Mitigation Measure 9, below, would minimize erosion and loss of top soil resulting from the project:							
Mitiga	tion Measure 9: Implement best managen during all phases of building to include pre	nent practices - and post-cor	(BMPs) for ero	osion and sed rities.	iment			
	e: Project Application/Plans.	and poor oor	on donon don					
6.c.	Be located on a geologic unit or soil that is unstable, or that would become unstable as a result of the project, and potentially result in on- or off-site landslide, lateral spreading, subsidence, severe erosion, liquefaction or collapse?		Х					
Discu	ssion: Reference responses to Section 6.a	a, above.		1				
Sourc Alguis	e: San Mateo County Geotechnical Hazard t-Priolo Earthquake Fault Zones, Project Pla Geotechnical Study prepared by Sigma Pri	ds Synthesis M ans, Field Obs	ervation and 0	County GIS Re	esource			
6.d.	Be located on expansive soil, as noted in the 2010 California Building Code, creating significant risks to life or property?				Х			
	ssion: The Geotechnical Study does not ideoperty.	dentify expans	ive soils as a	significant con	icern at			
Alauis	e: San Mateo County Geotechnical Hazard t-Priolo Earthquake Fault Zones, Project Pla Geotechnical Study prepared by Sigma Pri	ans, Field Obs	servation; Cou	nty GIS Reso	urce			
6.e.	Have soils incapable of adequately supporting the use of septic tanks or alternative wastewater disposal systems where sewers are not available for the disposal of wastewater?				X			

Discussion: The project does not involve a septic system for wastewater disposal as the project incorporates a sewer connection. Granada Community Services District (GCSD) has confirmed that it can provide sewer service to the project.

Source: Project Application/Plans and San Mateo County GIS Resource Maps.

7.	CLIMATE CHANGE. Would the project:				
		Potentially Significant Impacts	Significant Unless Mitigated	Less Than Significant Impact	No Impact
7.a.	Generate greenhouse gas (GHG) emissions (including methane), either directly or indirectly, that may have a significant impact on the environment?			X	
Efficient The attakent also required application Security Sour	ussion: To ensure that new development prency Climate Action Plan (EECAP), the Coupapplicant has provided staff with a completed in order to comply with EECAP (see Attach required to comply with the California Green rements for energy saving measures. Based cant, staff has determined that no mitigation ction 3.a., above. ce: San Mateo County Energy Efficiency Clustion 2, Rule 1: General Requirements.	nty provides the Checklist indiction ment E). At the Building Stand on the volunt measures are	ne EECAP Devicating the volume building per dards Code, warry measures required. Also	velopment Che untary measur mit stage, the rhich includes provided by the o, reference re	ecklist. res to be project is ne esponse
7.b.	Conflict with an applicable plan (including a local climate action plan), policy or regulation adopted for the purpose of reducing the emissions of greenhouse gases?				X
	ussion: Reference response to Section 3.a		nts.	,	
	Result in the loss of forestland or conversion of forestland to non-forest				Х

Source: Project Application/Plans.

7.d.	Expose new or existing structures and/or infrastructure (e.g., leach fields) to accelerated coastal cliff/bluff erosion due to rising sea levels?				Х	
Discu	ssion: The project site is not located on or	adjacent to a	cliff or bluff.			
Sourc	ce: San Mateo County GIS Resource Maps	¥				
7.e.	Expose people or structures to a significant risk of loss, injury or death involving sea level rise?				Х	
Discu	ssion: The projected site is not located alo	ng a shoreline	area.			
Sourc	ce: Project Application/Plans.					
7.f.	Place structures within an anticipated 100-year flood hazard area as mapped on a Federal Flood Hazard Boundary or Flood Insurance Rate Map or other flood hazard delineation map?			Х		
Discussion: The project site is located in Flood Zone X designated as an area of minimal flood hazard, usually depicted on FIRMS as above the 500-year flood level (Community Panel No. 060311 0225 C, map revised October 16, 2012).						
Sourc	ce: FEMA Flood Insurance Rate Map.			T		
7.g.	Place within an anticipated 100-year flood hazard area structures that would impede or redirect flood flows?			X	si .	
Discussion: Reference response to Section 7.f., above. Source: FEMA Flood Insurance Rate Map.						

8.	HAZARDS AND HAZARDOUS MATERIALS. Would the project:					
		Potentially Significant Impacts	Significant Unless Mitigated	Less Than Significant Impact	No Impact	
8.a.	Create a significant hazard to the public or the environment through the routine transport, use, or disposal of hazardous materials (e.g., pesticides, herbicides, other toxic substances, or radioactive material)?				X	

Discussion: N/A. The project involves the coroutine transport, use, or disposal of hazardous		sidence and d	oes not involve	e the
Source: Project Application/Plans.				
8.b. Create a significant hazard to the publi or the environment through reasonably foreseeable upset and accident conditions involving the release of hazardou materials into the environment?			ě	Х
Discussion: The project involves the construction of hazardous materials into the environment. Source: Project Application/Plans.	ction of a residen	ce and would	not involve the	release
Source: 1 Toject Application in Traine.				
8.c. Emit hazardous emissions or handle hazardous or acutely hazardous materials, substances, or waste within one-quarter mile of an existing or proposed school?				Х
Discussion: The project involves the constru emissions or handling of hazardous or acutely	ction of a residen hazardous mate	ice and would rials, substanc	not involve ha es, or waste.	zardous
Source: Project Application/Plans.		No.		
8.d. Be located on a site which is included on a list of hazardous materials sites compiled pursuant to Government Coc Section 65962.5 and, as a result, woul it create a significant hazard to the pub or the environment?	d			X
Discussion: The project parcel has not been staff's review of the current Hazardous Waste Department of Toxic Substances Control (mar	and Substances	Site List poste	ed by the Califo	ornia
Source: California Department of Toxic Subs Site List.	tances Control, F	lazardous Wa	ste and Substa	ances
8.e. For a project located within an airport land use plan or, where such a plan had not been adopted, within 2 miles of a public airport or public use airport, result in a safety hazard for people residing of working in the project area?	ult		X	
Discussion: Based on the Half Moon Bay Air October 9, 2014, the project site is located out accident level is considered to be low at the si	side Zone 7 - Air te.	port Influence	Area (AIA). A	ircraft
Source: Project Application/Plans, San Mate ALUCP.	o County GIS Re	source Maps a	and Half Moon	Bay

8.f.	For a project within the vicinity of a private airstrip, result in a safety hazard for people residing or working in the project area?			X				
Discu	Discussion: Reference response to Section 8.e., above.							
Sourc	Source: Project Application/Plans and San Mateo County GIS Resource Maps.							
8.g.	Impair implementation of or physically interfere with an adopted emergency response plan or emergency evacuation plan?				Х			
Discussion: The project will not physically interfere with an adopted emergency plan. The project site is located in a developed coastal area and is served by emergency response agencies such as the Coastside Fire Protection District and the San Mateo County Sheriff's Department. Source: Project Application/Plans and San Mateo County GIS Resource Maps.								
8.h.	Expose people or structures to a significant risk of loss, injury or death involving wildland fires, including where wildlands are adjacent to urbanized areas or where residences are intermixed with wildlands?			-	Х			
site wi	ssion: The project site is not located within thin a designated moderate, high, or very him: e: Project Application/Plans and San Mate	gh fire severit	y zone.	*	project			
8.i.	Place housing within an existing 100-year flood hazard area as mapped on a Federal Flood Hazard Boundary or Flood Insurance Rate Map or other flood hazard delineation map?			X				
	ssion: Reference response to Section 7.f.,	above.	a					
8.j.	Place within an existing 100-year flood hazard area structures that would impede or redirect flood flows?			Х				
Discu	ssion: Reference response to Section 7.f.,	above.		=				
Sourc	e: FEMA Flood Insurance Rate Map.			T				
8.k.	Expose people or structures to a significant risk of loss, injury or death involving flooding, including flooding as a result of the failure of a levee or dam?			X				

Discussion: The Biological Report identified the presence of a dam located 1.5 miles upstream from the project site. In an email to staff dated May 3, 2016, the project consultant Geologist, Sigma Prime Geosciences, Inc., (Consultant) estimated the potential runoff resulting from a dam break and determined that a 3.6% increase in the runoff for this watershed area would potentially occur (Attachment F). Based on this increase, the potential impact on the areas located downstream has been determined by the Consultant to be less than significant. Also reference response to Section 7.f., above.

Source: FEMA Flood Insurance Rate Map, Sigma Prime response letter dated May 3, 2016.

8.1.	Inundation by seiche, tsunami, or	X
71576000	mudflow?	*******
	maanow.	

Discussion: Reference response to Section 7.e., above. Regarding mudflows, the site and vicinity area are relatively flat and would not be impacted by mudflows as generated from upslope areas.

Source: Project Application/Plans.

HYDROLOGY AND WATER QUALITY. Would the project:

		Potentially Significant Impacts	Significant Unless Mitigated	Less Than Significant Impact	No Impact
9.a.	Violate any water quality standards or waste discharge requirements (consider water quality parameters such as temperature, dissolved oxygen, turbidity and other typical stormwater pollutants (e.g., heavy metals, pathogens, petroleum derivatives, synthetic organics, sediment, nutrients, oxygen-demanding substances, and trash))?			X	

Discussion: The project, as proposed, would result in less than significant impacts in this area upon implementation of a proposed Erosion Control Plan and Best Management Practices (BMPs).

<u>Mitigation Measure 10</u>: Prior to the beginning of any construction or grading activities, the applicant shall implement the approved erosion and sediment control plan. Erosion control measure deficiencies, as they occur, shall be immediately corrected. The goal is to prevent sediment and other pollutants from leaving the project site and to protect all exposed earth surfaces from erosive forces. Said plan shall adhere to the San Mateo Countywide Stormwater Pollution Prevention Program "General Construction and Site Supervision Guidelines," including:

a. Stabilizing all denuded areas and maintaining erosion control measures continuously between October 1 and April 30. Stabilizing shall include both proactive measures, such as the placement of hay bales or coir netting, and passive measures, such as revegetating disturbed areas with plants propagated from seed collected in the immediate area.

- b. Storing, handling, and disposing of construction materials and wastes properly, so as to prevent their contact with stormwater.
- c. Controlling and preventing the discharge of all potential pollutants, including pavement cutting wastes, paints, concrete, petroleum products, chemicals, wash water or sediments, and non-stormwater discharges to storm drains and watercourses.
- d. Using sediment controls or filtration to remove sediment when dewatering the site and obtaining all necessary permits.
- e. Avoiding cleaning, fueling, or maintaining vehicles on-site, except in a designated area where wash water is contained and treated.
- f. Delineating with field markers clearing limits, easements, setbacks, sensitive or critical areas, buffer zones, trees, and drainage courses.
- g. Protecting adjacent properties and undisturbed areas from construction impacts using vegetative buffer strips, sediment barriers or filters, dikes, mulching, or other measures as appropriate.
- h. Performing clearing and earth-moving activities only during dry weather.
- i. Limiting and timing application of pesticides and fertilizers to prevent polluted runoff.
- j. Limiting construction access routes and stabilizing designated access points.
- k. Avoiding tracking dirt or other materials off-site; cleaning off-site paved areas and sidewalks using dry sweeping methods.
- I. The contractor shall train and provide instructions to all employees and subcontractors regarding the construction best management practices.
- m. The approved erosion and sediment control plan shall be implemented prior to the beginning of construction.

<u>Mitigation Measure 11</u>: The applicant shall implement erosion control measures prior to the beginning of grading or construction operations. Such activities shall not commence until the associated building permit for the project has been issued.

<u>Mitigation Measure 12</u>: The project shall include water runoff prevention measures for the operation and maintenance of the project for the review and approval by the Community Development Director. The project shall identify best management practices (BMPs) appropriate to the uses conducted on-site to effectively prohibit the discharge of pollutants with stormwater runoff and other water runoff produced from the project.

Source: Project Application/Plans.

9.b.	Significantly deplete groundwater supplies or interfere significantly with groundwater recharge such that there would be a net deficit in aquifer volume or a lowering of the local groundwater table level (e.g., the production rate of pre-existing nearby wells would drop to a level which would not support existing land uses or planned uses for which permits have been granted)?	X
	1	

Discussion: The project will not involve direct use of groundwater as a domestic water source as the project site is located in a developed residential zone already serviced by Coastside County Water District (CCWD). Coastside County Water District has verified the ability to provide domestic water service to this project. Source: Project Application/Plans. X Significantly alter the existing drainage 9.c. pattern of the site or area, including through the alteration of the course of a stream or river, in a manner that would result in significant erosion or siltation on- or off-site? Discussion: The project involves only minor grading (approximately 60 cubic yards associated with a new retaining wall necessary for the split-level home design) and would not involve significant change in existing site topography. The project would not significantly alter site topography and would not impact the creek southeast of the parcel due to the proposed 30-foot creek setback. The project's impervious areas will increase but proposed new drainage facilities (as shown on the site plan) would capture and filter increased site runoff flow and volume in compliance with the County's Guidelines for Drainage Review. Source: Project Application/Plans. X Significantly alter the existing drainage 9.d. pattern of the site or area, including through the alteration of the course of a stream or river, or significantly increase the rate or amount of surface runoff in a manner that would result in flooding onor off-site? Discussion: Reference response to Section 9.c., above. Source: Project Application/Plans. X Create or contribute runoff water that 9.e. would exceed the capacity of existing or planned stormwater drainage systems or provide significant additional sources of polluted runoff? Discussion: Reference response to Section 9.c., above. Source: Project Application/Plans and San Mateo County Drainage Policy. X Significantly degrade surface or ground-9.f. water water quality? Discussion: Reference response to Section 9.c., above. Source: Project Application/Plans.

9.g.	Result in increased impervious surfaces and associated increased runoff?		Х			
Discussion: Reference response to Section 9.c., above.						
Sour	Source: Project Application/Plans.					

	LAND USE AND PLANNING. Would the	project:			
		Potentially Significant Impacts	Significant Unless Mitigated	Less Than Significant Impact	No Impact
10.a.	Physically divide an established community?				Х
devel	ission: The project involves development opped residential neighborhood that will not dee: Project Application/Plans.				
10.b.	Conflict with any applicable land use plan, policy or regulation of an agency with jurisdiction over the project (including, but not limited to, the general plan, specific plan, local coastal program, or zoning ordinance) adopted for the purpose of avoiding or mitigating an environmental effect?			Х	
	ssion: Reference response to Section 1.f.,		au Mataa Zan	ina Dogulation	
Sourc	ce: Project Plans, San Mateo County Gener	al Plan and S	an Mateo ∠on ⊺	ing Regulation	ns.
10.c.	Conflict with any applicable habitat conservation plan or natural community conservation plan?				Х
Local	ssion: The project site is located adjacent Coastal Program regulates development ad ction 4.a., above.	jacent to inter	mittent creeks	. Reference r	
	ce: California Department of Fish and Wildli	fe, Habitat Co	nservation Pla	inning.	
Sourc					X

			CALL THE PARTY NAME AND ADDRESS.					
10.e.	Result in the introduction of activities not currently found within the community?				Х			
Discussion: The proposed project would not result in the introduction of new activities in the area. The subject R-1 Zoning District permits single-family residential use and such use is established within the subject community. Source: Project Application/Plans.								
10.f.	Serve to encourage off-site development of presently undeveloped areas or increase development intensity of already developed areas (examples include the introduction of new or expanded public utilities, new industry, commercial facilities or recreation activities)?				Х			
Discussion: The addition of a new residence on the vacant parcel designated for residential use will not encourage off-site development as the project, including proposed utilities, will result in development of the subject parcel. The project would be served by water and sewer services already provided in the area. The project does not involve the establishment of new industry, commercial facilities or recreation activities. Source: Project Plans and San Mateo County GIS Resource Maps.								
10.g.	Create a significant new demand for housing?				Х			
addition housing	Discussion: N/A. The project does not create any permanent jobs in the area and provides one additional dwelling in the area. Therefore, the project would not create a significant new demand for housing.							
Source	e: Project Plans and San Mateo County GI	5 Resource N	naps.					

11.	MINERAL RESOURCES. Would the project:					
	N.	Potentially Significant Impacts	Significant Unless Mitigated	Less Than Significant Impact	No Impact	
11.a.	Result in the loss of availability of a known mineral resource that would be of value to the region or the residents of the State?				Х	

Discussion: The project site is not located in an area known for mineral resources nor does the project involve mineral extraction.

Source: Project Plans and San Mateo County GIS Resource Maps.

11.b.	Result in the loss of availability of a locally important mineral resource recovery site delineated on a local general plan, specific plan or other land use plan?				X
	ssion: Reference response to Section 11.a		Ĭ		
Sourc	e: Project Plans and San Mateo County GI	S Resource IV	iaps.		
12.	NOISE. Would the project result in:				
	э	Potentially Significant Impacts	Significant Unless Mitigated	Less Than Significant Impact	No Impact
12.a.	Exposure of persons to or generation of noise levels in excess of standards established in the local general plan or noise ordinance, or applicable standards of other agencies?			X	
impler source Count	ssion: While this project will not generate remented, during construction activities increates associated with demolition, construction by Noise Ordinance provided these activities e: Project Application/Plans and San Mate	sed noise leve or grading of a occur during	els may occur. Iny real proper designated tim	However, no ty are exempt	ise
12.b.	Exposure of persons to or generation of excessive ground-borne vibration or ground-borne noise levels?	O Ocumy (Voice		Х	
vibrati founda	ssion: Pile driving for pier foundations can on or ground-borne noise levels. While the ation, the Geotechnical Study recommends t does not involve pile driving. Also, referer	foundation inv drilled piers or	volves a pier a r cast in place	nd grade bear piers. Theref	n
Sourc	e: Project Application/Plans and San Mate	o County Nois	e Ordinance.		(A. 174 - 17
12.c.	A significant permanent increase in ambient noise levels in the project vicinity above levels existing without the project?				X
	ssion: Reference response to Section 12.ace: Project Application/Plans and San Mate		se Ordinance.	-	

12.d. A significant temporary or periodic increase in ambient noise levels in the project vicinity above levels existing without the project?	ę		Х				
Discussion: Reference response to Section	12.a., above.						
Source: Project Application/Plans and San N	lateo County Nois	se Ordinance.					
12.e. For a project located within an airport land use plan or, where such a plan had not been adopted, within 2 miles of a public airport or public use airport, exposure to people residing or working the project area to excessive noise levels?			X	e			
Discussion: The project site is located outside airport noise exposure contours identified in the therefore not exposed to significant levels of a	ne Half Moon Bay	/ Noise Equiva Airport Land l	lent Level (CN Jse Plan and i	IEL) s			
Source: Project Application/Plans, San Mate Compatibility Plan (ALUCP).	o County Noise C	Ordinance and	Airport Land U	Jse			
12.f. For a project within the vicinity of a private airstrip, exposure to people residing or working in the project area to excessive noise levels?				X			
Discussion: The project site is located within an existing single-family residential neighborhood and is not located within the vicinity of a private air strip.							
Source: Project Application/Plans, San Mateo County Noise Ordinance and Airport Land Use Compatibility Plan (ALUCP).							

13.	POPULATION AND HOUSING. Would the project:					
	s s	Potentially Significant Impacts	Significant Unless Mitigated	Less Than Significant Impact	No Impact	
13.a.	Induce significant population growth in an area, either directly (for example, by proposing new homes and businesses) or indirectly (for example, through extension of roads or other infrastructure)?			Х		

Discussion: Reference response to Section 10.f., above. The project involves the construction of only one new home and does not involve the establishment of a business. The project involves pavement of a road shoulder along 3rd Avenue to connect the property to the existing paved portion 3rd Avenue and does not involve extension of a road.

Source: Project Application/Plans.

13.b	Displace existing housing (including low- or moderate-income housing), in an area that is substantially deficient in housing, necessitating the construction of replacement housing elsewhere?	X
4	o op.a.com.	

Discussion: The project does not displace housing but involves the construction of a new dwelling on a vacant parcel within an existing single-family residential area.

Source: Project Application/Plans.

14. PUBLIC SERVICES. Would the project result in significant adverse physical impacts associated with the provision of new or physically altered government facilities, the need for new or physically altered governmental facilities, the construction of which could cause significant environmental impacts, in order to maintain acceptable service ratios, response times or other performance objectives for any of the public services:

		Potentially Significant Impacts	Significant Unless Mitigated	Less Than Significant Impact	No Impact
14.a.	Fire protection?			Х	
14.b.	Police protection?			Х	
14.c.	Schools?			X	
14.d.	Parks?			X	
14.e.	Other public facilities or utilities (e.g., hospitals, or electrical/natural gas supply systems)?			X	

Discussion: The current level of public services will not be significantly affected by the addition of one new single-family residence in the neighborhood.

Source: Project Application/Plans.

15.	RECREATION. Would the project:		ā		
		Potentially Significant Impacts	Significant Unless Mitigated	Less Than Significant Impact	No Impact
15.a.	Increase the use of existing neighborhood or regional parks or other recreational facilities such that significant physical deterioration of the facility would occur or be accelerated?			Х	
beyon	ssion: The project will not generate an incr d the service levels anticipated for the area. e: Project Application/Plans.	ease in the us	se of existing r	ecreational fac	cilities
15.b.	Include recreational facilities or require the construction or expansion of recreational facilities which might have an adverse physical effect on the environment?				Х

Discussion: The project does not include any recreational facilities. As described in Section 15.a., New or expanded recreational facilities will not be required by this project.

Source: Project Application/Plans.

16. TRANSPORTATION/TRAFFIC. Would the project:

		Potentially Significant Impacts	Significant Unless Mitigated	Less Than Significant Impact	No Impact
16.a.	Conflict with an applicable plan, ordinance or policy establishing measures of effectiveness for the performance of the circulation system, taking into account all modes of transportation including mass transit and non-motorized travel and relevant components of the circulation system, including, but not limited to, intersections, streets, highways and freeways, pedestrian and bicycle paths, and mass transit?			X	

Discussion: The proposed single-family residence will not significantly increase the vehicular or pedestrian traffic nor change their patterns in the area beyond the levels anticipated for the area.

Source: Project Plans and Field Observation.

16.b.	Conflict with an applicable congestion management program, including, but not limited to, level of service standards and travel demand measures, or other standards established by the County congestion management agency for designated roads or highways?			X		
Discu	ssion: Reference response to Section 16.8	a., above.				
Sourc	e: Project Plans and Field Observation.			F		
16.c.	Result in a change in air traffic patterns, including either an increase in traffic levels or a change in location that results in significant safety risks?				Х	
Discu	ssion: N/A. The project will not result in a	change in air t	raffic patterns			
Sourc	e: Project Application/Plans and San Mate	o County GIS	Resource Map	os.		
16.d.	Significantly increase hazards to a design feature (e.g., sharp curves or dangerous intersections) or incompatible uses (e.g., farm equipment)?	4		X		
drivew Works	ssion: The project includes pavement of the vay accessed directly from 3rd Avenue, which and preliminarily approved. e: Project Plans and Field Observation.	ne road should ch has been re	er for 3rd Ave viewed by the	nue and a nev Department o	v of Public	
16.e.	Result in inadequate emergency access?				Х	
Section	ssion: The project will not impact emerger in 8.g., above.	ncy access to t	he area. Refe	erence respon	se to	
Sourc	e: Project Plans and Field Observation.					
16.f.	Conflict with adopted policies, plans, or programs regarding public transit, bicycle, or pedestrian facilities, or otherwise decrease the performance or safety of such facilities?			X		
Discussion: No sidewalks are present in this area; however, pedestrians likely use road shoulders for access. The project includes pavement of the road shoulder for 3rd Avenue and a new driveway accessed directly from 3rd Avenue, which has been reviewed by the Department of Public Works and preliminarily approved. The project involves the development of residential uses on a residentially zoned parcel and would not conflict with pedestrian facilities or adopted policies, plans, or programs regarding public transit, bicycle, or pedestrian facilities. Source: Project Plans and Field Observation.						
Joure	o					

16.g.	Cause noticeable increase in pedestrian traffic or a change in pedestrian patterns?		X			
Discussion: Reference response to Section 16.f., above. Source: Project Plans and Field Observation.						
16.h.	Result in inadequate parking capacity?		Х			
Discussion: The project complies with applicable County's Parking Regulations, as it includes two on-site covered parking spaces. Source: Project Plans and Field Observation.						

17.	UTILITIES AND SERVICE SYSTEMS. W	ould the proje	ct:		
	2	Potentially Significant Impacts	Significant Unless Mitigated	Less Than Significant Impact	No Impact
17.a.	Exceed wastewater treatment requirements of the applicable Regional Water Quality Control Board?				Х
for sa subje assoc	nitary sewer service. GCSD has confirmed ct property. Any increase in the total waster siated with one new single-family dwelling an	that it has the water treatmer	capacity to se nt by GCSD w	rve the projec	t at the
Sour	ce: Project Application/Plans.	the transfer of the second			
17.b.	Require or result in the construction of new water or wastewater treatment facilities or expansion of existing facilities, the construction of which could cause significant environmental effects?			Х	
Discu	ussion: Reference response to Section 17.a	a., above.			
Sour	ce: Project Application/Plans.				
17.c.	Require or result in the construction of new stormwater drainage facilities or expansion of existing facilities, the construction of which could cause significant environmental effects?			X	

Discussion: Proposed new on-site drainage facilities would minimize the impacts of runoff to off-site areas and facilities. Reference Section 9.c., above.

Source: Project Application/Plans.

17.d.	Have sufficient water supplies available to serve the project from existing entitlements and resources, or are new or expanded entitlements needed?				Х
Discu	ssion: Reference response to Section 9.b.,	, above.			
	e: Project Application/Plans; Letter from CO dated August 14, 2014.	CWD dated Au	ıgust 14, 2014	and Letter fro	m
17.e.	Result in a determination by the waste- water treatment provider which serves or may serve the project that it has adequate capacity to serve the project's projected demand in addition to the provider's existing commitments?				Х
	ssion: Reference response to Section 17.a	a., above.			
17.f.	Be served by a landfill with insufficient permitted capacity to accommodate the project's needs?				Х
by GC of the	ssion: The project site is located in a deversor. SD, provides solid waste disposal service v Coast. Any increase in the total solid waster-family dwelling and associated residents.	ia an exclusive	e franchise ag	reement with I	Recology
Sourc	e: Project Application/Plans; GCSD websit	e.			
17.g.	Comply with Federal, State, and local statutes and regulations related to solid waste?				X
	ssion: Reference response to Section 17.fe: Project Application/Plans.	., above.			
17.h.	Be sited, oriented, and/or designed to minimize energy consumption, including transportation energy; incorporate water conservation and solid waste reduction measures; and incorporate solar or other alternative energy sources?			Х	
Discu	ssion: Reference Section 7.a., above.				
Sourc	e: Project Application/Plans.				
17.i.	Generate any demands that will cause a public facility or utility to reach or exceed its capacity?			Х	
			and the second s		

18. MANDATORY FINDINGS OF SIGNIFICANCE. Potentially Significant Less Than Significant Unless Significant No Impact Impacts Mitigated Impact Χ Does the project have the potential to 18.a. degrade the quality of the environment, significantly reduce the habitat of a fish or wildlife species, cause a fish or wildlife population to drop below self-sustaining levels, threaten to eliminate a plant or animal community, reduce the number or restrict the range of a rare or endangered plant or animal or eliminate important examples of the major periods of California history or prehistory? Discussion: Yes, as discussed in Section 4.a., above, the project has the potential to impact plant and wildlife species in the area. Implementation of mitigation measures included in this document would adequately reduce project impacts to a less than significant level. Source: San Mateo County General Plan Sensitive Habitats Map. X Does the project have impacts that are 18.b. individually limited, but cumulatively considerable? ("Cumulatively considerable" means that the incremental effects of a project are considerable when viewed in connection with the effects of past projects, the effects of other current projects, and the effects of probable future projects.) Discussion: One recently approved project located at 420 - 3rd Avenue (PLN 2015-00024) involves an addition to the existing residential development. Therefore, the project would not have impacts that are individually limited, but cumulatively considerable. Also, reference response to 16.f., above. No cumulative effects have been identified for this project. Source: Project Application/Plans. X Does the project have environmental 18.c. effects which will cause significant adverse effects on human beings, either directly or indirectly?

Discussion: Reference response to Section 14 and Sections 17.a. through 17.f., above.

Source: Project Application/Plans.

Discussion: As previously discussed, the project could result in environmental impacts that could both directly and indirectly cause impacts on human beings. However, implementation of mitigation measures included in this document would adequately reduce project impacts to a less than significant level.

Source: Project Application/Plans.

RESPONSIBLE AGENCIES. Check what agency has permit authority or other approval for the project.

AGENCY	YES	NO	TYPE OF APPROVAL
U.S. Army Corps of Engineers (CE)		Х	
State Water Resources Control Board		X	
Regional Water Quality Control Board		Х	
State Department of Public Health		Х	
San Francisco Bay Conservation and Development Commission (BCDC)		X	
U.S. Environmental Protection Agency (EPA)		Х	
County Airport Land Use Commission (ALUC)		X	
CalTrans		Х	
Bay Area Air Quality Management District		X	
U.S. Fish and Wildlife Service		X	
Coastal Commission		Х	
Sewer District: Granada Community Services District		Х	
Water District: Coastside County Water District		X	

MITIGATION MEASURES		
	<u>Yes</u>	<u>No</u>
Mitigation measures have been proposed in project application.	Х	
Other mitigation measures are needed.	Х	

The following measures are included in the project plans or proposals pursuant to Section 15070(b)(1) of the State CEQA Guidelines:

<u>Mitigation Measure 1</u>: Any proposed construction or project related activities shall occur outside of the 30-foot buffer zone setback as required by the Local Coastal Program (LCP). Prior to the

issuance of a building permit, the edge of the 30-feet buffer zone shall be surveyed in consultation with the biologist and added to the project survey and site plan for submittal and review by the Current Planning Section.

<u>Mitigation Measure 2</u>: Any initiation of project grading or construction or proposed trimming or removal of trees or shrubs shall occur only during bird non-nesting season (September 1 - February 14).

<u>Mitigation Measure 3</u>: In the event of initiation of project grading or construction or trimming or removal of trees or shrubs during the nesting season (February 15 - August 31), the applicant shall submit a pre-construction nesting bird survey prepared by a biologist.

<u>Mitigation Measure 4</u>: In the event that active nests are observed within the project site, suitable buffers shall be established, as determined by a qualified biologist, depending on the types of species observed, location of nests, and project construction activities conducted and may range from 25 to 75-foot buffers for passerine birds and up to 250-foot buffers for raptors.

Mitigation Measure 5: The property owner, applicant, and contractors must be prepared to carry out the requirements of California State law with regard to the discovery of human remains during construction, whether historic or prehistoric. In the event that any human remains are encountered during site disturbance, all ground-disturbing work shall cease immediately and the County coroner shall be notified immediately. If the coroner determines the remains to be Native American, the Native American Heritage Commission shall be contacted within 24 hours. A qualified archaeologist, in consultation with the Native American Heritage Commission, shall recommend subsequent measures for disposition of the remains.

Mitigation Measure 6: If archaeological and/or cultural resources are encountered during grading or construction activities, work shall be temporarily halted in the vicinity within 30 feet of the discovered materials and workers shall avoid altering the materials and their context until a qualified professional archaeologist has evaluated the situation and provided appropriate recommendations. The project applicant or archaeologist shall immediately notify the Current Planning Section of any discoveries made and shall provide the Current Planning Section with a copy of the archaeologist's report and recommendations prior to any further grading or construction activity in the vicinity.

<u>Mitigation Measure 7</u>: A discovery of a paleontological specimen during any phase of the project shall result in a work stoppage in the vicinity of the find until it can be evaluated by a professional paleontologist. Should loss or damage be detected, additional protective measures or further action (e.g., resource removal), as determined by a professional paleontologist, shall be implemented to mitigate the impact.

<u>Mitigation Measure 8</u>: Prior to Planning approval of the building permit for the project, the applicant shall demonstrate compliance with the recommendations of the Geotechnical Study prepared by Sigma Prime Geosciences, Inc., dated April 21, 2010 (Geotechnical Study).

<u>Mitigation Measure 9</u>: Implement best management practices (BMPs) for erosion and sediment control during all phases of building to include pre- and post-construction activities.

Mitigation Measure 10: Prior to the beginning of any construction or grading activities, the applicant shall implement the approved erosion and sediment control plan. Erosion control measure deficiencies, as they occur, shall be immediately corrected. The goal is to prevent sediment and other pollutants from leaving the project site and to protect all exposed earth surfaces from erosive forces. Said plan shall adhere to the San Mateo Countywide Stormwater Pollution Prevention Program "General Construction and Site Supervision Guidelines," including:

- a. Stabilizing all denuded areas and maintaining erosion control measures continuously between October 1 and April 30. Stabilizing shall include both proactive measures, such as the placement of hay bales or coir netting, and passive measures, such as revegetating disturbed areas with plants propagated from seed collected in the immediate area.
- b. Storing, handling, and disposing of construction materials and wastes properly, so as to prevent their contact with stormwater.
- c. Controlling and preventing the discharge of all potential pollutants, including pavement cutting wastes, paints, concrete, petroleum products, chemicals, wash water or sediments, and non-stormwater discharges to storm drains and watercourses.
- d. Using sediment controls or filtration to remove sediment when dewatering the site and obtaining all necessary permits.
- e. Avoiding cleaning, fueling, or maintaining vehicles on-site, except in a designated area where wash water is contained and treated.
- f. Delineating with field markers clearing limits, easements, setbacks, sensitive or critical areas, buffer zones, trees, and drainage courses.
- g. Protecting adjacent properties and undisturbed areas from construction impacts using vegetative buffer strips, sediment barriers or filters, dikes, mulching, or other measures as appropriate.
- h. Performing clearing and earth-moving activities only during dry weather.
- i. Limiting and timing application of pesticides and fertilizers to prevent polluted runoff.
- j. Limiting construction access routes and stabilizing designated access points.
- k. Avoiding tracking dirt or other materials off-site; cleaning off-site paved areas and sidewalks using dry sweeping methods.
- I. The contractor shall train and provide instructions to all employees and subcontractors regarding the construction best management practices.
- m. The approved erosion and sediment control plan shall be implemented prior to the beginning of construction.

<u>Mitigation Measure 11</u>: The applicant shall implement erosion control measures prior to the beginning of grading or construction operations. Such activities shall not commence until the associated building permit for the project has been issued.

<u>Mitigation Measure 12</u>: The project shall include water runoff prevention measures for the operation and maintenance of the project for the review and approval by the Community Development Director. The project shall identify best management practices (BMPs) appropriate to the uses conducted on-site to effectively prohibit the discharge of pollutants with stormwater runoff and other water runoff produced from the project.

DETER	MINATION (to be completed by the Lead Agency).
On the b	pasis of this initial evaluation:
SMC 933 ST 1322	I find the proposed project COULD NOT have a significant effect on the environment, and a NEGATIVE DECLARATION will be prepared by the Planning Department.
×	I find that although the proposed project could have a significant effect on the environment, there WILL NOT be a significant effect in this case because of the mitigation measures in the discussion that have been included as part of the proposed project. A NEGATIVE DECLARATION will be prepared.
	I find that the proposed project MAY have a significant effect on the environment, and an ENVIRONMENTAL IMPACT REPORT is required.
	Land aro
	(Signature)

ATTACHMENTS:

May 4, 2016

Date

A. Project Plans

B. Biological Constraints and Environmentally Sensitive Habitat Areas Assessment Report, dated January 25, 2016, prepared by WRA Environmental Consultants

Dennis Aguirre, Planner

Name, Title

- C. Geotechnical Study, dated April 21, 2010, prepared by Sigma Prime Geosciences, Inc.
- D. California Historical Society Information System Comment Letter, dated May 3, 2016
- E. Energy Efficient Climate Action Plan Checklist, submitted by applicant on May 3, 2016
- F. Sigma Prime Geosciences, Inc., Email Response Letter, dated May 3, 2016

DPA:pac - DPAAA0231_WPH.DOCX

NOTE:
Attachments
excluded to
minimize
redundancy.
Please see ReCirculated IS/MND
(Attachment F).

ATTACHMENT F

COUNTY OF SAN MATEO, PLANNING AND BUILDING DEPARTMENT

NOTICE OF INTENT TO ADOPT RE-CIRCULATED MITIGATED NEGATIVE DECLARATION

POSTING ONLY JAN 3 I 2017 DIANA SIROM A notice, pursuant to the California Environmental Quality Act of 1970, as amended (Public Resources Code 21,000, et seq.), that the following project: New Vella/Semprevivo Single-Family Residence, when adopted and implemented, will not have a significant impact on the environment.

FILE NO.: PLN 2015-00152

OWNER: Frank Vella and Steve Semprevivo

APPLICANT: Edward Love

ASSESSOR'S PARCEL NO.: 048-042-280

LOCATION: 3rd Avenue, unincorporated Miramar area of San Mateo County

PROJECT DESCRIPTION: The applicant requests approval of a Coastal Development Permit and Design Review Permit to allow construction of a new 1,724 sq. ft., two-story, single-family residence, plus a 400 sq. ft. attached two-car garage, and a 551 sq. ft. second unit, on an existing 6,150 sq. ft. legal parcel. One dead Monterey pine tree (36-inch dbh) is proposed for removal. Arroyo de en Medio Creek is located approximately 30 feet to the southeast of the parcel. The project is appealable to the California Coastal Commission.

FINDINGS AND BASIS FOR A NEGATIVE DECLARATION

The Current Planning Section has reviewed the initial study for the project and, based upon substantial evidence in the record, finds that:

- The project, as proposed and mitigated, will not adversely affect water or air quality or 1. increase noise levels substantially.
- The project, as proposed and mitigated, will not have adverse impacts on the flora or 2. fauna of the area.
- The project, as proposed and mitigated, will not degrade the aesthetic quality of the area. 3.
- The project, as proposed, will not have adverse impacts on traffic or land use. 4.
- In addition, the project, as proposed and mitigated, will not: 5.
 - Create impacts which have the potential to degrade the quality of the environment. a.
 - Create impacts which achieve short-term to the disadvantage of long-term b. environmental goals.

- c. Create impacts for a project which are individually limited, but cumulatively considerable.
- d. Create environmental effects which will cause substantial adverse effects on human beings, either directly or indirectly.

The County of San Mateo has, therefore, determined that the environmental impact of the project is less than significant.

<u>MITIGATION MEASURES</u> recommended for project implementation to avoid potentially significant effects (Changes as underlined):

<u>Mitigation Measure 1</u>: Any proposed construction or project related activities shall occur outside of the 30-foot buffer zone setback as required by the Local Coastal Program (LCP). Prior to the issuance of a building permit, the edge of the 30-feet buffer zone shall be surveyed in consultation with the biologist and added to the project survey and site plan for submittal and review by the Current Planning Section.

<u>Mitigation Measure 2</u>: Any initiation of project grading or construction or proposed trimming or removal of trees or shrubs shall occur only during bird non-nesting season (September 1 - February 14).

<u>Mitigation Measure 3</u>: In the event of initiation of project grading or construction or trimming or removal of trees or shrubs during the nesting season (February 15 - August 31), the applicant shall submit a pre-construction nesting bird survey prepared by a biologist.

<u>Mitigation Measure 4</u>: In the event that active nests are observed within the project site, suitable buffers shall be established, as determined by a qualified biologist, depending on the types of species observed, location of nests, and project construction activities conducted and may range from 25 to 75-foot buffers for passerine birds and up to 250-foot buffers for raptors.

Mitigation Measure 5: If concentrations of prehistoric or historic-era materials are encountered during project activities, all work in the immediate vicinity stop until a qualified archaeologist can evaluate the finds and make recommendations.

Mitigation Measure 6: The project applicant or archaeologist shall immediately notify the Current Planning Section of any discoveries made and shall provide the Current Planning Section with a copy of the archaeologist's report and recommendations prior to any further grading or construction activity in the vicinity.

<u>Mitigation Measure 7</u>: A discovery of a paleontological specimen during any phase of the project shall result in a work stoppage in the vicinity of the find until it can be evaluated by a professional paleontologist. Should loss or damage be detected, additional protective measures or further action (e.g., resource removal), as determined by a professional paleontologist, shall be implemented to mitigate the impact.

Mitigation Measure 8: The property owner, applicant, and contractors must be prepared to carry out the requirements of California State law with regard to the discovery of human remains during construction, whether historic or prehistoric. In the event that any human remains are encountered during site disturbance, all ground-disturbing work shall cease immediately and the County coroner shall be notified immediately, along with a qualified archaeologist. If the remains are of Native American origin, the Coroner must notify the Native American Heritage

Commission (NAHC) within 24 hours. The NAHC then shall notify the Most Likely Descendent,

who has 48 hours to make recommendations to the landowner for the disposition of the remains.

<u>Mitigation Measure 9</u>: Prior to Planning approval of the building permit for the project, the applicant shall demonstrate compliance with the recommendations of the Geotechnical Study prepared by Sigma Prime Geosciences, Inc., dated April 21, 2010 (Geotechnical Study).

Mitigation Measure 10: Resistance to lateral loads may be provided by passive pressure acting against the sides of foundation, neglecting the upper 1 foot of the soil, and by base friction below the foundations. An equivalent fluid weight of 300 pcf shall be used in design to calculate the passive pressure. Although the upper 1 foot of soil should be neglected for passive resistance, the passive pressure should be calculated from the ground surface. A base friction coefficient of 0.30, multiplied by the vertical dead load shall be used to calculate the base friction lateral resistance.

<u>Mitigation Measure 11</u>: Implement best management practices (BMPs) for erosion and sediment control during all phases of building to include pre- and post-construction activities.

<u>Mitigation Measure 12</u>: Prior to the beginning of any construction or grading activities, the applicant shall implement the approved erosion and sediment control plan. Erosion control measure deficiencies, as they occur, shall be immediately corrected. The goal is to prevent sediment and other pollutants from leaving the project site and to protect all exposed earth surfaces from erosive forces. Said plan shall adhere to the San Mateo Countywide Stormwater Pollution Prevention Program "General Construction and Site Supervision Guidelines," including:

- a. Stabilizing all denuded areas and maintaining erosion control measures continuously between October 1 and April 30. Stabilizing shall include both proactive measures, such as the placement of hay bales or coir netting, and passive measures, such as revegetating disturbed areas with plants propagated from seed collected in the immediate area.
- b. Storing, handling, and disposing of construction materials and wastes properly, so as to prevent their contact with stormwater.
- c. Controlling and preventing the discharge of all potential pollutants, including pavement cutting wastes, paints, concrete, petroleum products, chemicals, wash water or sediments, and non-stormwater discharges to storm drains and watercourses.
- d. Using sediment controls or filtration to remove sediment when dewatering the site and obtaining all necessary permits.
- e. Avoiding cleaning, fueling, or maintaining vehicles on-site, except in a designated area where wash water is contained and treated.
- f. Delineating with field markers clearing limits, easements, setbacks, sensitive or critical areas, buffer zones, trees, and drainage courses.
- g. Protecting adjacent properties and undisturbed areas from construction impacts using vegetative buffer strips, sediment barriers or filters, dikes, mulching, or other measures as appropriate.
- h. Performing clearing and earth-moving activities only during dry weather.

- i. Limiting and timing application of pesticides and fertilizers to prevent polluted runoff.
- j. Limiting construction access routes and stabilizing designated access points.
- k. Avoiding tracking dirt or other materials off-site; cleaning off-site paved areas and sidewalks using dry sweeping methods.
- I. The contractor shall train and provide instructions to all employees and subcontractors regarding the construction best management practices.
- m. The approved erosion and sediment control plan shall be implemented prior to the beginning of construction.

<u>Mitigation Measure 13</u>: The applicant shall implement erosion control measures prior to the beginning of grading or construction operations. Such activities shall not commence until the associated building permit for the project has been issued.

<u>Mitigation Measure 14</u>: The project shall include water runoff prevention measures for the operation and maintenance of the project for the review and approval by the Community Development Director. The project shall identify best management practices (BMPs) appropriate to the uses conducted on-site to effectively prohibit the discharge of pollutants with stormwater runoff and other water runoff produced from the project.

RESPONSIBLE AGENCY CONSULTATION: None.

<u>INITIAL STUDY</u>: The San Mateo County Current Planning Section has reviewed the Environmental Evaluation of this project and has found that the probable environmental impacts are less than significant. A copy of the initial study is attached.

REVIEW PERIOD: January 31, 2017 to February 20, 2017

DATE AND TIME OF PUBLIC HEARING: March 8, 2017, 9:00 AM.

PLACE OF PUBLIC HEARING: Board of Supervisors' Chambers, 400 County Center, Redwood City

All comments regarding the correctness, completeness, or adequacy of this Negative Declaration must be received by the County Planning and Building Department, 455 County Center, Second Floor, Redwood City, no later than **5:00 p.m.**, **February 20, 2017**.

CONTACT PERSON

Dennis P. Aguirre Project Planner, 650/363-1867 daguirre@smcgov.org

Dennis P. Aguirre, Project Planner

DPA:pac - DPAAA0232 WPH.DOCX

County of San Mateo Planning and Building Department

REVISED INITIAL STUDY ENVIRONMENTAL EVALUATION CHECKLIST

(Additions to original document are underlined)

- 1. **Project Title:** New Vella/Semprevivo Single-Family Residence
- 2. **County File Number:** PLN 2015-00152
- 3. **Lead Agency Name and Address:** County of San Mateo Planning and Building Department, 455 County Center, Second Floor, Redwood City, CA 94063
- 4. Contact Person and Phone Number: Dennis P. Aguirre, Project Planner, 650/363-1867
- 5. **Project Location:** 3rd Avenue, unincorporated Miramar area of San Mateo County
- 6. Assessor's Parcel Number and Size of Parcel: 048-042-280; 6,150 sq. ft.
- 7. **Project Sponsor's Name and Address:** Frank Vella and Steve Semprevivo, 758 Vasques Drive, Half Moon Bay
- 8. **General Plan Designation:** Medium High Density Residential
- 9. **Zoning:** R-1/S-17/DR/CD (Single-Family Residential District/S-17 Combining District with 5,000 sq. ft. minimum parcel size/Design Review/Coastal Development)
- 10. **Description of the Project:** The applicant requests approval of a Coastal Development Permit and Design Review Permit to allow construction of a new 1,724 sq. ft., two-story, single-family residence, plus a 400 sq. ft. attached two-car garage, and a 551 sq. ft. second unit, on an existing 6,150 sq. ft. legal parcel. One dead Monterey pine tree (36-inch dbh) is proposed for removal. Arroyo de en Medio Creek is located approximately 30 feet to the southeast of the parcel. The project is appealable to the California Coastal Commission.
- 11. **Surrounding Land Uses and Setting:** The project site is a vacant lot located on 3rd Avenue in the unincorporated Miramar area of San Mateo County, within a general area of developed parcels. The subject site is mildly sloped (approximately 10%) in topography with vegetation consisting of non-native invasive plant species, ruderal and disturbed vegetation, and areas of riparian vegetation. An intermittent stream, Arroyo de en Medio, runs along the southern boundary of the site. 3rd Avenue westward and developed parcels to the north, south and west bound this parcel.
- 12. Other Public Agencies Whose Approval is Required: None

ENVIRONMENTAL FACTORS POTENTIALLY AFFECTED

There are environmental factors that would be potentially be affected by this project, involving at least one impact that is a "Potentially Significant Impact" or "Significant Unless Mitigated", as indicated by the checklist on the following pages.

	Aesthetics		Climate Change		Population/Housing
	Agricultural and Forest Resources		Hazards and Hazardous Materials		Public Services
	Air Quality	Х	Hydrology/Water Quality		Recreation
Х	Biological Resources		Land Use/Planning		Transportation/Traffic
Х	Cultural Resources		Mineral Resources		Utilities/Service Systems
X	Geology/Soils		Noise	X	Mandatory Findings of Significance

EVALUATION OF ENVIRONMENTAL IMPACTS

- 1. A brief explanation is required for all answers except "No Impact" answers that are adequately supported by the information sources a lead agency cites. A "No Impact" answer is adequately supported if the referenced information sources show that the impact simply does not apply to projects like the one involved (e.g., the project falls outside a fault rupture zone). A "No Impact" answer should be explained where it is based on project-specific factors as well as general standards (e.g., the project will not expose sensitive receptors to pollutants, based on a project-specific screening analysis).
- 2. All answers must take account of the whole action involved, including off-site as well as on-site, cumulative as well as project-level, indirect as well as direct, and construction as well as operational impacts.
- 3. Once the lead agency has determined that a particular physical impact may occur, then the checklist answers must indicate whether the impact is potentially significant, less than significant with mitigation, or less than significant. "Potentially Significant Impact" is appropriate if there is substantial evidence that an effect may be significant. If there are one or more "Potentially Significant Impact" entries when the determination is made, an EIR is required.
- 4. "Negative Declaration: Less Than Significant with Mitigation Incorporated" applies where the incorporation of mitigation measures has reduced an effect from "Potentially Significant Impact" to a "Less Than Significant Impact." The lead agency must describe the mitigation measures, and briefly explain how they reduce the effect to a less than significant level (mitigation measures from "Earlier Analyses," as described in 5. below, may be cross-referenced).
- 5. Earlier analyses may be used where, pursuant to the tiering, program EIR, or other CEQA process, an effect has been adequately analyzed in an earlier EIR or negative declaration (Section 15063(c)(3)(D)). In this case, a brief discussion should identify the following:
 - a. Earlier Analysis Used. Identify and state where they are available for review.

- b. Impacts Adequately Addressed. Identify which effects from the above checklist were within the scope of and adequately analyzed in an earlier document pursuant to applicable legal standards, and state whether such effects were addressed by mitigation measures based on the earlier analysis.
- c. Mitigation Measures. For effects that are "Less Than Significant with Mitigation Measures Incorporated," describe the mitigation measures which were incorporated or refined from the earlier document and the extent to which they address site-specific conditions for the project.
- 6. Lead agencies are encouraged to incorporate into the checklist references to information sources for potential impacts (e.g., general plans, zoning ordinances). Reference to a previously prepared or outside document should, where appropriate, include a reference to the page or pages where the statement is substantiated.
- 7. Supporting Information Sources. Sources used or individuals contacted should be cited in the discussion.

1. AESTHETICS. Would the project:						
Potentially Significant Less Than Significant Unless Significant Impacts Mitigated Impact Impact						
1.a. Have a significant adverse effect on a scenic vista, views from existing residential areas, public lands, water bodies, or roads?						
Discussion: The proposed project site is not located within any designated State or County Scenic Corridor. The site is would not visible from Cabrillo Highway due to existing mature vegetation and proposed landscaping that provide screening for the project and minimize any significant visual						

Corridor. The site is would not visible from Cabrillo Highway due to existing mature vegetation and proposed landscaping that provide screening for the project and minimize any significant visual impacts from this main thoroughfare. The project is located in a Design Review (DR) District. The Coastside Design Review Committee (CDRC) considered the project at its August 13, 2015 meeting, and recommended approval of the project, as submitted.

Source: Project Plans, Field Observation and County GIS Resource Maps.

buildings within a state scenic highway?	1.b	resources, including, but not limited to, trees, rock outcroppings, and historic			Х	
--	-----	--	--	--	---	--

Discussion: Reference response to Section 1.a., above.

Source: Project Plans, Field Observation and County GIS Resource Maps.

1.c.	Significantly degrade the existing visual character or quality of the site and its surroundings, including significant change in topography or ground surface relief features, and/or development on a ridgeline?			Х				
Discussion: The project involves only minor grading (approximately 60 cubic yards associated with a new retaining wall necessary for the split-level home design) and would not involve significant change in existing site topography. The project is consistent with the existing residential character of the neighborhood, as determined by the CDRC. Source: Project Plans and Field Observation.								
1.d.	Create a new source of significant light or glare that would adversely affect day or nighttime views in the area?			X				
Discussion: As the project involves the installation of exterior lighting fixtures that are downward directed, as required by the Design Review standards, no significant source of light and glare will be created that would affect views in the area. Source: Project Plans and San Mateo County Zoning Regulations.								
Jourc	e. I Toject I lans and San Mateo County 20	Tillig Negulatio	JII3.					
1.e.	Be adjacent to a designated Scenic Highway or within a State or County Scenic Corridor?			Х				
Discus	ssion: Reference response to Section 1.3	ahove						
Discussion: Reference response to Section 1.a., above. Source: Project Plans and Field Observation.								
1.f.	If within a Design Review District, conflict with applicable General Plan or Zoning Ordinance provisions?			Х				
Discussion: The subject parcel is zoned R-1/S-17/DR/CD (Single-Family Residential District/S-17 Combining District with 5,000 sq. ft. minimum parcel size/Design Review/Coastal Development). The project is subject to the approval of a Coastal Development Permit and Design Review Permit, pursuant to Sections 6328.4, and 6565.3 of the San Mateo County Zoning Regulations. The project, as proposed, is generally consistent with these regulations. The proposed development conforms to the use requirements of the R-1 Zoning District and the development standards of the S-17 Zoning District.								
Sourc	e: Project Plans and San Mateo County Zo	ning Regulation	ons.					
1.g.	Visually intrude into an area having natural scenic qualities?			Х				
Discussion: The project site is bordered by 3rd Avenue to the west and developed parcels to the north, south and west bound this parcel. The proposed residence would blend in with existing houses in the area. As stated in Section 1.a, the proposed project site is not located within any designated State or County Scenic Corridor. The proposed earth-toned color scheme of the residence, existing mature vegetation, and proposed landscaping provide screening for the project								

and minimize any significant visual impacts to viewing locations from Highway 1 and 3rd Avenue. Reference response to Section 1.a., above.

Source: Project Plans and Field Observation.

2. AGRICULTURAL AND FOREST RESOURCES. In determining whether impacts to agricultural resources are significant environmental effects, lead agencies may refer to the California Agricultural Land Evaluation and Site Assessment Model (1997) prepared by the California Department of Conservation as an optional model to use in assessing impacts on agriculture and farmland. In determining whether impacts to forest resources, including timberland, are significant environmental effects, lead agencies may refer to information compiled by the California Department of Forestry and Fire Protection regarding the State's inventory of forestland, including the Forest and Range Assessment Project and the Forest Legacy Assessment Project; and forest carbon measurement methodology provided in Forest Protocols adopted by the California Air Resources Board. Would the project:

	Forest Protocols adopted by the California Air Resources Board. Would the project:						
		Potentially Significant Impacts	Significant Unless Mitigated	Less Than Significant Impact	No Impact		
2.a.	2.a. For lands outside the Coastal Zone, convert Prime Farmland, Unique Farmland, or Farmland of Statewide Importance (Farmland) as shown on the maps prepared pursuant to the Farmland Mapping and Monitoring Program of the California Resources Agency, to nonagricultural use?						
Discussion: N/A. The project site does not contain farmland and is not located in an agricultural zoning district, nor is it adjacent to such lands. The project site does not contain an open space easement and is not subject to a Williamson Act contract. Source: Project Plans and Field Observation.							
2.b.	Conflict with existing zoning for				Х		

2.b.	Conflict with existing zoning for agricultural use, an existing Open Space Easement, or a Williamson Act contract?				Х	
Discussion: Reference response to Section 2.a., above.						
Source	Source: Project Plans and Field Observation.					

2.c. Involve other changes in the existing environment which, due to their location or nature, could result in conversion of Farmland to non-agricultural use or conversion of forestland to non-forest use?

., aboro.	Discussion: Reference response to Section 2.a., above. Source: Project Plans and Field Observation.					
			Х			
., above.						
			Х			
., above.						
			Х			
	a., above.	a., above.	a., above.			

Discussion: N/A. The project site does not contain and is not located in an area containing forestland/timberland.

Source: Project Plans and Field Observation.

3. AIR QUALITY. Where available, the significance criteria established by the applicable air quality management or air pollution control district may be relied upon to make the following determinations. Would the project:

	Potentially Significant Impacts	Significant Unless Mitigated	Less Than Significant Impact	No Impact
3.a. Conflict with or obstruct implementation of the applicable air quality plan?	n		Х	

Discussion: The construction of the new residence may result in temporary generation of pollutants related to construction and minor earthwork (60 cubic yards). However, the proposed single family residential use would not result in the regular generation of air pollutants. Section

Quality single-	3 (Exemption, Sources and Operations) of y Management District exempts sources of family dwelling used solely for residential tion measures are necessary.	f air pollution a	associated wit	h construction	of a
	e: Bay Area Air Quality Management Disrements.	trict (BAAQME) Regulation	2, Rule 1: Ge	neral
3.b.	Violate any air quality standard or contribute significantly to an existing or projected air quality violation?			Х	
	ssion: Reference response to Section 3.3e: BAAQMD Regulation 2, Rule 1: Gene		ents.		
3.c.	Result in a cumulatively considerable net increase of any criteria pollutant for which the project region is non-attainment under an applicable Federal or State ambient air quality standard (including releasing emissions which exceed quantitative thresholds for ozone precursors)?				X
	ssion: Reference response to Section 3.3e: BAAQMD Regulation 2, Rule 1: Gene		ents.		
3.d.	Expose sensitive receptors to significant pollutant concentrations, as defined by BAAQMD?				X
	ssion: Reference response to Section 3.ae: BAAQMD Regulation 2, Rule 1: Gene		ents.		
3.e.	Create objectionable odors affecting a significant number of people?				Х
Discussion: While project construction for the new residence may create temporary construction-related odors, the project would not result in the regular generation of odors, nor would temporary odors affect a significant number of people, as the project is located on private property within a single-family residential neighborhood. Source: Project Application/Plans.					
3.f.	Generate pollutants (hydrocarbon, thermal odor, dust or smoke particulates, radiation, etc.) that will violate existing standards of air quality on-site or in the surrounding area?			Х	

Discussion: Reference response to Section 3.a., above.

Source: BAAQMD Regulation 2, Rule 1: General Requirements.

4. BIOLOGICAL RESOURCES. Would the project:

		Potentially Significant Impacts	Significant Unless Mitigated	Less Than Significant Impact	No Impact
4.a.	Have a significant adverse effect, either directly or through habitat modifications, on any species identified as a candidate, sensitive, or special status species in local or regional plans, policies, or regulations, or by the California Department of Fish and Wildlife or U.S. Fish and Wildlife Service?		X		

Discussion: A Biological Constraints and Environmentally Sensitive Habitat Areas Assessment (Biological Report), dated January 25, 2016, was prepared by WRA Environmental Consultants (Biological Report), included as Attachment B. The Biological Report examines the project site as well as areas around it within a designated "study area." The Biological Report finds that the study area consists of undeveloped ruderal uplands and Arroyo de en Medio, an intermittent stream located southeasterly of the site. The Biological Report also indicates that the study area includes arroyo willow scrub, which is considered riparian corridor. However, a majority of Arroyo de en Medio Creek in the study area does not contain riparian vegetation and in these areas the buffer is extended 30-feet from the midpoint of the creek. The 30-feet riparian setback for development on the project site is shown in Figure 2 of Attachment B. The Biological report also finds that one special-status and several non-special-status bird species have potential to nest within the study area. No special-status plant species have potential to be present. No rare, endangered, or unique species have potential to be present. The following mitigation measures, which are recommendations of the Biological Report, help to ensure that potential impacts to both special-status and non-special-status bird species are mitigated to a less than significant level:

<u>Mitigation Measure 1</u>: Any proposed construction or project related activities shall occur outside of the 30-foot buffer zone setback as required by the Local Coastal Program (LCP). Prior to the issuance of a building permit, the edge of the 30-feet buffer zone shall be surveyed in consultation with the biologist and added to the project survey and site plan for submittal and review by the Current Planning Section.

<u>Mitigation Measure 2</u>: Any initiation of project grading or construction or proposed trimming or removal of trees or shrubs shall occur only during bird non-nesting season (September 1 - February 14), <u>unless performed in compliance with Mitigation Measure 3</u>.

<u>Mitigation Measure 3</u>: In the event of initiation of project grading or construction or trimming or removal of trees or shrubs during the nesting season (February 15 - August 31), the applicant shall submit a pre-construction nesting bird survey prepared by a biologist.

<u>Mitigation Measure 4</u>: In the event that active nests are observed within the project site, suitable buffers shall be established, as determined by a qualified biologist, depending on the types of

•	s observed, location of nests, and project co 5 to 75-foot buffers for passerine birds and			•	ange
(Biolog	e: Biological Constraints and Environmenta gical Report), dated January 25, 2016, by W General Plan Sensitive Habitats and GIS F	'RA Environme	ental Consulta		90
4.b.	Have a significant adverse effect on any riparian habitat or other sensitive natural community identified in local or regional plans, policies, and regulations or by the California Department of Fish and Wildlife or U.S. Fish and Wildlife Service?		Х		
Discus	ssion: Reference response to Section 4.a.,	, above.			
	e: San Mateo County General Plan Sensition of the Survey Reports.	ve Habitats ar	nd GIS Resour	ce Maps, Eva	luation
4.c.	Have a significant adverse effect on federally protected wetlands as defined by Section 404 of the Clean Water Act (including, but not limited to, marsh, vernal pool, coastal, etc.) through direct removal, filling, hydrological interruption, or other means?			X	
Discus	ssion: The project site does not contain fed	derally protect	ed wetlands.	I	
	e: San Mateo County General Plan Sensition of the Survey Reports.	ve Habitats ar	nd GIS Resour	ce Maps, Eva	luation
4.d.	Interfere significantly with the movement of any native resident or migratory fish or wildlife species or with established native resident migratory wildlife corridors, or impede the use of native wildlife nursery sites?			X	
Discussion: Reference response to Section 4.a. and c., above. The project would not interfere significantly with the movement of any native resident or migratory fish as the project would not directly affect Arroyo de en Medio Creek, which is located approximately 30 feet from the project site. The project does not contain and, therefore, would not impede the use of native wildlife nursery sites. Source: San Mateo County General Plan Sensitive Habitats and GIS Resource Maps, Evaluation and Biotic Survey Reports.					
4.e.	Conflict with any local policies or ordinances protecting biological resources, such as a tree preservation policy or			Х	

ordinance (including the County Heritage and Significant Tree Ordinances)?							
Discussion: While no heritage trees are present and one significant tree is present, no live trees are proposed for removal. One dead Monterey pine tree (36-inch dbh) is proposed for removal. Source: Project Plans, Field Observation.							
4.f. Conflict with the provisions of an adopted Habitat Conservation Plan, Natural Conservation Community Plan, other approved local, regional, or State habitat conservation plan?			Х				
Discussion: As proposed and mitigated, the residence would be located a minimum of 30 feet from riparian vegetation and in areas of no riparian vegetation 30 feet from the centerline of the creek, as required by the Local Coastal Program. The project does not involve the removal of riparian vegetation or associated sensitive habitat and therefore would not conflict with any adopted Habitat Conservation Plan, Natural Conservation Community Plan, other approved local, regional, or State habitat conservation plan. Source: San Mateo County General Plan Sensitive Habitats and GIS Resource Maps.							
4.g. Be located inside or within 200 feet of a marine or wildlife reserve?				Х			
Discussion: The site is not located inside or within 200 feet of a marine or wildlife reserve. Source: San Mateo County General Plan Sensitive Habitats and GIS Resource Maps.							
4.h. Result in loss of oak woodlands or other non-timber woodlands?				Χ			
Discussion: Reference response to Section 4.e	., above.						
Source: San Mateo County General Plan Sensit	ive Habitats ar	nd GIS Resour	ce Maps.				
			- 1				

5.	CULTURAL RESOURCES. Would the project:				
		Potentially Significant Impacts	Significant Unless Mitigated	Less Than Significant Impact	No Impact
5.a.	Cause a significant adverse change in the significance of a historical resource as defined in CEOA Section 15064.52		Х		

Discussion: No structures are located on the property. The project site does not contain any historical resource. Reference response to Section 5.b., below.

Source: <u>Project Application/Plans, San Mateo County General Plan and California Historical Resources File System Results.</u>

5.b.	Cause a significant adverse change in	Х	
	the significance of an archaeological		
	resource pursuant to CEQA Section		
	15064.5?		

Discussion: An archeological report (Archaeological Report) was prepared by Michael Newland, Staff Archaeologist, Anthropological Studies Center, Sonoma State University, dated August 2016 (Attachment G). The Archaeological Report concludes that the records and literature search identified no previously recorded cultural resources in the Project Area (project site). No information has been received from the Native American Heritage Commission (NAHC) or the Native American people on the list of contact provided by the NAHC that suggests the presence of cultural resources in the Project Area. While the background research indicates sensitivity for prehistoric archeological resources within the Project Area, no evidence of archeological deposits were found on the surface in the pedestrian survey, in the sidewalls of a trench bordering the northwestern edge of the Project Area, in a cleared natural cut within the Project Area, or in any of the auger-testing units. The entire parcel appears to consist of alluvial deposits mixed with local fill. The Archaeological Report states that, in sum, while the corridor on either side of the Arroyo de en Medio in general should be considered sensitive for archeological resources, the current Project Area does not appear to contain any. Local geomorphology suggests that buried archeological resources are unlikely to be present in the upper portions of the deposits in these parcels.

The Archaeological Report states that there is a low possibility that unrecognized surficial resources or subsurface archeological deposits are present within the Project Area. Prehistoric and historic- era resources may be obscured by colluvium, alluvium, vegetation, or other factors.

The following mitigation measure has been recommended to ensure that potential impacts are mitigated to a less than significant level in the event that archaeological and/or cultural resources are encountered during grading or construction activities:

Mitigation Measure 5: If concentrations of prehistoric or historic-era materials are encountered during project activities, all work in the immediate vicinity stop until a qualified archaeologist can evaluate the finds and make recommendations.

Mitigation Measure 6: The project applicant or archaeologist shall immediately notify the Current Planning Section of any discoveries made and shall provide the Current Planning Section with a copy of the archaeologist's report and recommendations prior to any further grading or construction activity in the vicinity.

Source: Archaeological Report, Project Application/Plans and San Mateo County General Plan.

5.c. Directly or indirectly destroy a unique	X	
paleontological resource or site or		
unique geologic feature?		

Discussion: The following mitigation measure has been recommended to ensure that potential impacts are mitigated to a less than significant level in the event paleontological specimen are discovered:

<u>Mitigation Measure 7:</u> A discovery of a paleontological specimen during any phase of the project shall result in a work stoppage in the vicinity of the find until it can be evaluated by a professional paleontologist. Should loss or damage be detected, additional protective measures or further action (e.g., resource removal), as determined by a professional paleontologist, shall be implemented to mitigate the impact.

Source: Project Application/Plans and San Mateo County General Plan.					
5.d.	Disturb any human remains, including those interred outside of formal cemeteries?		X		

Discussion: Although there were no human remains found within the project area, the following mitigation measure has been recommended to ensure that potential impacts are mitigated to a less than significant level in the event that they are discovered:

Mitigation Measure 8: The property owner, applicant, and contractors must be prepared to carry out the requirements of California State law with regard to the discovery of human remains during construction, whether historic or prehistoric. In the event that any human remains are encountered during site disturbance, all ground-disturbing work shall cease immediately and the County coroner shall be notified immediately, along with a qualified archaeologist. If the remains are of Native American origin, the Coroner must notify the Native American Heritage Commission (NAHC) within 24 hours. The NAHC then shall notify the Most Likely Descendent, who has 48 hours to make recommendations to the landowner for the disposition of the remains.

Source: Archaeological Report, Project Application/Plans and San Mateo County General Plan.

6.	GEOLOGY AND SOILS. Would the project:				
		Potentially Significant Impacts	Significant Unless Mitigated	Less Than Significant Impact	No Impact
6.a.	Expose people or structures to potential significant adverse effects, including the risk of loss, injury, or death involving the following, or create a situation that results in:				
	i. Rupture of a known earthquake fault, as delineated on the most recent Alquist-Priolo Earthquake Fault Zoning Map issued by the State Geologist for the area or based on other significant evidence of a known fault? Note: Refer to Division of Mines and Geology		Х		
	Special Publication 42 and the County Geotechnical Hazards Synthesis Map.				

Discussion: A Geotechnical Study prepared by Sigma Prime Geosciences, Inc., dated April 21, 2010 (Geotechnical Study), submitted for the project, determined the following:

"Fault Rupture - The site is not located in the Alquist-Priolo special studies area or zone where fault rupture is considered likely (California Division of Mines and Geology, 1974). Therefore, active

faults are not believed to exist beneath the site, and the potential for fault rupture to occur at the site is low, in our opinion."

To incorporate the full recommendations of the Geotechnical Study the following mitigation measure has been added:

<u>Mitigation Measure 9</u>: Prior to Planning approval of the building permit for the project, the applicant shall demonstrate compliance with the recommendations of the Geotechnical Study prepared by Sigma Prime Geosciences, Inc., dated April 21, 2010 (Geotechnical Study).

Source: San Mateo County Geotechnical Hazards Synthesis Map, California Geological Survey - Alquist-Priolo Earthquake Fault Zones, Project Plans, Field Observation, County GIS Resource Maps, and Geotechnical Study prepared by Sigma Prime Geosciences, Inc., dated April 21, 2010.

ii. Strong seismic ground shaking?

Discussion: The following discussion is from on the Geotechnical Report cited above:

"Ground Shaking - The site is located in an active seismic area. Moderate to large earthquakes are probable along several active faults in the greater Bay Area over a 30- to 50-year design life. Strong ground shaking should therefore be expected several times during the design life of the structure, as is typical for sites throughout the Bay Area. The improvements should be designed and constructed in accordance with current earthquake resistance standards."

Mitigation Measure 8 has been added to require the project to comply with the full recommendations of the Geotechnical Study.

Source: San Mateo County Geotechnical Hazards Synthesis Map, California Geological Survey - Alquist-Priolo Earthquake Fault Zones, Project Plans, Field Observation, County GIS Resource Maps, and Geotechnical Study prepared by Sigma Prime Geosciences, Inc., dated April 21, 2010.

iii. Seismic-related ground failure, including liquefaction and differential settling?

Discussion: The following discussion is based on the Report cited above:

"Differential Compaction - Differential compaction occurs during moderate and large earthquakes when soft or loose, natural or fill soils are densified and settle, often unevenly across a site. Due to the upper 11 feet of loose sand, differential compaction is likely to occur during an earthquake, with about 1 to 2 inches of differential settlement estimated. The likelihood of significant structural damage to the structure from differential compaction is low, however, precautions should be made to prevent expensive cosmetic damage."

"Liquefaction – Liquefaction occurs when loose, saturated sandy soils lose strength and flow like a liquid during earthquake shaking. Ground settlement often accompanies liquefaction. Soils most susceptible to liquefaction are saturated, loose, silty sands, and uniformly graded sands. Loose sands were found below the water table. Therefore, in our opinion, the likelihood of liquefaction occurring at this site is high. Liquefaction is estimated to result in as much as 2 inches of vertical settlement, based on Idriss and Boulanger (2008). Lateral spreading toward the nearby creek is difficult to quantify. The maximum amount that may be expected adjacent to the creek is about 21 inches (Idriss and Boulanger, 2008). At the house location, this value is likely to be lower. It is our opinion that about 5 to 10 inches of lateral spreading may be possible."

Mitigation Measure 10: Resistance to lateral loads may be provided by passive pressure acting against the sides of foundation, neglecting the upper 1 foot of the soil, and by base friction below the foundations. An equivalent fluid weight of 300 pcf shall be used in design to calculate the passive

pressure. Although the upper 1 foot of soil should be neglected for passive resistance, the passive pressure should be calculated from the ground surface. A base friction coefficient of 0.30, multiplied by the vertical dead load shall be used to calculate the base friction lateral resistance. Compliance with this mitigation measure shall be demonstrated prior to building permit issuance. Source: San Mateo County Geotechnical Hazards Synthesis Map, California Geological Survey -Alquist-Priolo Earthquake Fault Zones, Project Plans, Field Observation, County GIS Resource Maps, and Geotechnical Study prepared by Sigma Prime Geosciences, Inc., dated April 21, 2010. iv. Landslides? Χ **Discussion:** The parcel has been designated as an area with Landslide Susceptibility I based on information gathered from the U.S. Geological Survey. Such areas have the lowest susceptibility to soil instability and a decreased potential for occurrences of a landslide. Mitigation Measure 8 has been added to require the project to comply with the full recommendations of the Geotechnical Study. Source: State of California Seismic Hazard Zone Map/San Mateo County Landslide Susceptibility Map and Geotechnical Study prepared by Sigma Prime Geosciences, Inc., dated April 21, 2010 v. Coastal cliff/bluff instability or Χ erosion? Note to reader: This question is looking at instability under current conditions. Future, potential instability is looked at in Section 7 (Climate Change). **Discussion:** N/A. The site is not located on or adjacent to a cliff or bluff. **Source:** Project Plans/County GIS Resource Map. Χ 6.b. Result in significant soil erosion or the loss of topsoil? Discussion: The project involves minor earthwork of approximately 60 cubic yards. The addition of Mitigation Measure 9, below, would minimize erosion and loss of top soil resulting from the project: Mitigation Measure 11: Implement best management practices (BMPs) for erosion and sediment control during all phases of building to include pre- and post-construction activities. **Source:** Project Application/Plans. 6.c. Χ Be located on a geologic unit or soil that is unstable, or that would become unstable as a result of the project, and potentially result in on- or off-site landslide, lateral spreading, subsidence, severe erosion, liquefaction or collapse? **Discussion:** Reference responses to Section 6.a, above. Source: San Mateo County Geotechnical Hazards Synthesis Map, California Geological Survey -Alquist-Priolo Earthquake Fault Zones, Project Plans, Field Observation and County GIS Resource Maps: Geotechnical Study prepared by Sigma Prime Geosciences, Inc., dated April 21, 2010.

6.d.	Be located on expansive soil, as noted in the 2010 California Building Code, creating significant risks to life or property?				X	
Discussion: The Geotechnical Study does not identify expansive soils as a significant concern at the property.						
Source: San Mateo County Geotechnical Hazards Synthesis Map, California Geological Survey - Alquist-Priolo Earthquake Fault Zones, Project Plans, Field Observation; County GIS Resource Maps; Geotechnical Study prepared by Sigma Prime Geosciences, Inc., dated April 21, 2010.						
6.e.	Have soils incapable of adequately supporting the use of septic tanks or alternative wastewater disposal systems where sewers are not available for the disposal of wastewater?				Х	
Discussion: The project does not involve a septic system for wastewater disposal as the project						

Discussion: The project does not involve a septic system for wastewater disposal as the project incorporates a sewer connection. Granada Community Services District (GCSD) has confirmed that it can provide sewer service to the project.

Source: Project Application/Plans and San Mateo County GIS Resource Maps.

7.	CLIMATE CHANGE . Would the project:				
		Potentially Significant Impacts	Significant Unless Mitigated	Less Than Significant Impact	No Impact
7.a.	Generate greenhouse gas (GHG) emissions (including methane), either directly or indirectly, that may have a significant impact on the environment?			X	

Discussion: To ensure that new development projects are compliant with the County's Energy Efficiency Climate Action Plan (EECAP), the County provides the EECAP Development Checklist. The applicant has provided staff with a completed Checklist indicating the voluntary measures to be taken in order to comply with EECAP (see Attachment E). At the building permit stage, the project is also required to comply with the California Green Building Standards Code, which includes requirements for energy saving measures. Based on the voluntary measures provided by the applicant, staff has determined that no mitigation measures are required. Also, reference response to Section 3.a., above.

Source: San Mateo County Energy Efficiency Climate Action Plan (EECAP) and BAAQMD Regulation 2, Rule 1: General Requirements.

7.b.	Conflict with an applicable plan		Х
	(including a local climate action plan),		
	policy or regulation adopted for the		

	purpose of reducing the emissions of greenhouse gases?						
Discussion: Reference response to Section 3.a. above.							
Sourc	e: BAAQMD Regulation 2, Rule 1: General	al Requirement	ts.				
7.c.	Result in the loss of forestland or conversion of forestland to non-forest use, such that it would release significant amounts of GHG emissions, or significantly reduce GHG sequestering?				Х		
not co	ssion: The project does not involve loss or ntain forestland. The project does not involve: Project Application/Plans.			the project si	te does		
7.d.	Expose new or existing structures and/or infrastructure (e.g., leach fields) to accelerated coastal cliff/bluff erosion due to rising sea levels?				Х		
Discu	ssion: The project site is not located on or	adjacent to a	cliff or bluff.				
Sourc	e: San Mateo County GIS Resource Maps						
7.e.	Expose people or structures to a significant risk of loss, injury or death involving sea level rise?				Х		
Discussion: The projected site is not located along a shoreline area. Source: Project Application/Plans.							
7.f.	Place structures within an anticipated 100-year flood hazard area as mapped on a Federal Flood Hazard Boundary or Flood Insurance Rate Map or other flood hazard delineation map?			X			
Discussion: The project site is located in Flood Zone X designated as an area of minimal flood hazard, usually depicted on FIRMS as above the 500-year flood level (Community Panel No. 060311 0225 C, map revised October 16, 2012). Also, reference Section 8.k, below.							
Source: FEMA Flood Insurance Rate Map.							
7.g.	Place within an anticipated 100-year flood hazard area structures that would impede or redirect flood flows?			Х			
Discussion: Reference response to Section 7.f., above.							
Source: FEMA Flood Insurance Rate Map.							

	Potentially Significant Impacts	Significant Unless Mitigated	Less Than Significant Impact	No Impact		
Create a significant hazard to the public or the environment through the routine transport, use, or disposal of hazardous materials (e.g., pesticides, herbicides, other toxic substances, or radioactive material)?				Х		
e transport, use, or disposal of hazardous m		sidence and d	oes not involv	e the		
Create a significant hazard to the public or the environment through reasonably foreseeable upset and accident conditions involving the release of hazardous materials into the environment?				Х		
Discussion: The project involves the construction of a residence and would not involve the release of hazardous materials into the environment.						
Emit hazardous emissions or handle hazardous or acutely hazardous materials, substances, or waste within one-quarter mile of an existing or proposed school?				Х		
Discussion: The project involves the construction of a residence and would not involve hazardous emissions or handling of hazardous or acutely hazardous materials, substances, or waste. Source: Project Application/Plans.						
Be located on a site which is included on a list of hazardous materials sites compiled pursuant to Government Code Section 65962.5 and, as a result, would it create a significant hazard to the public				Х		
	or the environment through the routine transport, use, or disposal of hazardous materials (e.g., pesticides, herbicides, other toxic substances, or radioactive material)? Ission: N/A. The project involves the const e transport, use, or disposal of hazardous materials. Create a significant hazard to the public or the environment through reasonably foreseeable upset and accident conditions involving the release of hazardous materials into the environment? Ission: The project involves the construction ardous materials into the environment. Exe: Project Application/Plans. Emit hazardous emissions or handle hazardous or acutely hazardous materials, substances, or waste within one-quarter mile of an existing or proposed school? Ission: The project involves the construction ions or handling of hazardous or acutely hazardous or list of hazardous materials sites compiled pursuant to Government Code	Create a significant hazard to the public or the environment through the routine transport, use, or disposal of hazardous materials (e.g., pesticides, herbicides, other toxic substances, or radioactive material)? Ission: N/A. The project involves the construction of a reset transport, use, or disposal of hazardous materials. Create a significant hazard to the public or the environment through reasonably foreseeable upset and accident conditions involving the release of hazardous materials into the environment? Ission: The project involves the construction of a residence are residence are resident and a substances, or waste within one-quarter mile of an existing or proposed school? Ission: The project involves the construction of a residence are resident and a substances, or waste within one-quarter mile of an existing or proposed school? Ission: The project involves the construction of a residence are residence and a site which is included on a list of hazardous materials sites compiled pursuant to Government Code	Create a significant hazard to the public or the environment through the routine transport, use, or disposal of hazardous materials (e.g., pesticides, herbicides, other toxic substances, or radioactive material)? Ission: N/A. The project involves the construction of a residence and de transport, use, or disposal of hazardous materials. Create a significant hazard to the public or the environment through reasonably foreseeable upset and accident conditions involving the release of hazardous materials into the environment? Ission: The project involves the construction of a residence and would interest and accident conditions involving the release of hazardous materials into the environment. Ission: The project involves the construction of a residence and would interest and accident conditions or accident conditions or accident conditions in the environment. Ission: The project involves the construction of a residence and would interest mile of an existing or proposed school? Ission: The project involves the construction of a residence and would interest mile of an existing or proposed school? Ission: The project involves the construction of a residence and would interest mile of an existing or proposed school? Ission: The project involves the construction of a residence and would interest mile of an existing or proposed school? Ission: The project involves the construction of a residence and would interest mile of an existing or proposed school? Ission: The project involves the construction of a residence and would interest mile of an existing or proposed school?	Create a significant hazard to the public or the environment through the routine transport, use, or disposal of hazardous materials (e.g., pesticides, herbicides, other toxic substances, or radioactive material)? Ission: N/A. The project involves the construction of a residence and does not involve transport, use, or disposal of hazardous materials. Create a significant hazard to the public or the environment through reasonably foreseeable upset and accident conditions involving the release of hazardous materials into the environment? Ission: The project involves the construction of a residence and would not involve the cardous materials into the environment. Emit hazardous emissions or handle hazardous or acutely hazardous materials, substances, or waste within one-quarter mile of an existing or proposed school? Ission: The project involves the construction of a residence and would not involve hazions or handling of hazardous or acutely hazardous materials, substances, or waste. Emit hazardous acutely hazardous materials, substances, or waste. Ission: The project involves the construction of a residence and would not involve hazions or handling of hazardous or acutely hazardous materials, substances, or waste. Emit hazardous materials sites compiled pursuant to Government Code		

Source: California Department of Toxic Substances Control, Hazardous Waste and Substances Site List.								
8.e.	For a project located within an airport land use plan or, where such a plan has not been adopted, within 2 miles of a public airport or public use airport, result in a safety hazard for people residing or working in the project area?			X				
Octob	Discussion: Based on the Half Moon Bay Airport Land Use Compatibility Plan, as adopted on October 9, 2014, the project site is located outside Zone 7 - Airport Influence Area (AIA). Aircraft accident level is considered to be low at the site.							
Source ALUC	ce: Project Application/Plans, San Mateo Co P.	ounty GIS Res	ource Maps a	nd Half Moon	Bay			
8.f.	For a project within the vicinity of a private airstrip, result in a safety hazard for people residing or working in the project area?			X				
Discu	ussion: Reference response to Section 8.e.	, above.						
Sourc	ce: Project Application/Plans and San Mate	o County GIS	Resource Mar	os.	Ī			
8.g.	Impair implementation of or physically interfere with an adopted emergency response plan or emergency evacuation plan?				X			
Discussion: The project will not physically interfere with an adopted emergency plan. The project site is located in a developed coastal area and is served by emergency response agencies such as the Coastside Fire Protection District and the San Mateo County Sheriff's Department.								
Source	ce: Project Application/Plans and San Mate	o County GIS	Resource Mar	os.				
8.h.	Expose people or structures to a significant risk of loss, injury or death involving wildland fires, including where wildlands are adjacent to urbanized areas or where residences are intermixed with wildlands?				Х			
Discussion: The project site is not located within a wildland urban interface area nor is the project site within a designated moderate, high, or very high fire severity zone.								
Source: Project Application/Plans and San Mateo County GIS Resource Maps.								
8.i.	Place housing within an existing 100-year flood hazard area as mapped on a Federal Flood Hazard Boundary or Flood Insurance Rate Map or other flood hazard delineation map?			X				

	Discussion: Reference response to Section 7.f., above. Source: FEMA Flood Insurance Rate Map.						
8.j.	Place within an existing 100-year flood hazard area structures that would impede or redirect flood flows?			X			
	Discussion: Reference response to Section 7.f., above. Source: FEMA Flood Insurance Rate Map.						
8.k.	Expose people or structures to a significant risk of loss, injury or death involving flooding, including flooding as a result of the failure of a levee or dam?			Х			

Discussion: The Biological Report identified the presence of a dam located 1.5 miles upstream from the project site. In an email to staff dated May 3, 2016, the project consultant Geologist, Sigma Prime Geosciences, Inc., (Consultant) estimated the potential runoff resulting from a dam break and determined that a 3.6% increase in the runoff for this watershed area would potentially occur (Attachment F). Based on this increase, the potential impact on the areas located downstream has been determined by the Consultant to be less than significant. Also reference response to Section 7.f., above.

A response letter from the Consultant dated September 12, 2016, and October 25, 2016 (Attachments H and I), also determined the following:

"The [California Coastal Commission] CCC says that the site is likely to be flooded because it is in a flood plain of a creek. FEMA does not designate the area as a flood plain. The site is in an area designated as "Zone X", which is an area that does not flood (part of Attachment H). The creek is seasonal, draining a watershed of about 720 acres. We constructed a typical cross section of the creek, which is incised to a depth of about 5 feet, and with tops of banks about 20 feet apart. The cross-sectional area of the creek is about 60 square feet. Upstream of the site, there are two concrete culverts under Highway 1, each 5 feet in diameter, for a total area of 39.3 square feet. We performed a hydrologic analysis of the watershed (part of Attachment H), and found that the depth of water in the cross is estimated to be about 2.5 feet during a 100-year storm. Therefore, the water would not leave the incised creek bed. The house site is not likely to become flooded.

The CCC says that the channel of the creek is likely to migrate over the lifetime of the proposed house and possibly threaten the house, which will be a little over 30 feet from the current creek bank. There is no evidence that this would be the case. The property lines were established about 110 years ago, and were defined by the centerline of the creek. The property lines are still in the centerline of the creek, suggesting that the creek has not migrated at all in 110 years."

"The reservoir is located 7,500 feet upstream of the subject property. It covers an area of about 30,000 square feet. An aerial photograph of the reservoir when it was nearly dry shows a maximum depth of about 5 to 7 feet. Based on an average depth of the entire reservoir of 5 feet, the volume of the reservoir is about 3.4 acre-feet. The watershed area is about 720 acres.

Based on the method of Froehlich (1995), we estimated that the volume of flow at the subject site due to a dam break would be 212 cubic feet per second (cfs). The attached spreadsheet outlines the procedure with the equation. The estimate is based on a very conservative reservoir volume and the assumption that the entire dam would be removed instantly. In reality, the dam would breach over a period of time, and the breach is unlikely to be as wide as the whole dam. We had already estimated

a peak flow during a 100-year storm of 119 cfs. In the somewhat unlikely event that the two peak flows coincided, a total flow of volume of 331 cfs would result. Our earlier estimate of flow heights within the creek channel yields an estimated peak elevation within the creek bed of about 48.5 feet. The ground elevation of the property where the lower portion of the house is to be located ranges from 49.7 feet to 51.0 feet. Therefore, the house would not be flooded (Attachment I)."

Source: FEMA Flood Insurance Rate Map, Sigma Prime response letters dated May 3, September 12 and October 25, 2016.

8.I.	Inundation by seiche, tsunami, or		Х	
	mudflow?			

Discussion: Reference response to Section 7.e., above. Regarding mudflows, the site and vicinity area are relatively flat and would not be impacted by mudflows as generated from upslope areas.

Source: Project Application/Plans.

9. HYDROLOGY AND WATER QUALITY. Would the project:

		Potentially Significant Impacts	Significant Unless Mitigated	Less Than Significant Impact	No Impact
9.a.	Violate any water quality standards or waste discharge requirements (consider water quality parameters such as temperature, dissolved oxygen, turbidity and other typical stormwater pollutants (e.g., heavy metals, pathogens, petroleum derivatives, synthetic organics, sediment, nutrients, oxygen-demanding substances, and trash))?			X	

Discussion: The project, as proposed, would result in less than significant impacts in this area upon implementation of a proposed Erosion Control Plan and Best Management Practices (BMPs).

<u>Mitigation Measure 12</u>: Prior to the beginning of any construction or grading activities, the applicant shall implement the approved erosion and sediment control plan. Erosion control measure deficiencies, as they occur, shall be immediately corrected. The goal is to prevent sediment and other pollutants from leaving the project site and to protect all exposed earth surfaces from erosive forces. Said plan shall adhere to the San Mateo Countywide Stormwater Pollution Prevention Program "General Construction and Site Supervision Guidelines," including:

- a. Stabilizing all denuded areas and maintaining erosion control measures continuously between October 1 and April 30. Stabilizing shall include both proactive measures, such as the placement of hay bales or coir netting, and passive measures, such as revegetating disturbed areas with plants propagated from seed collected in the immediate area.
- b. Storing, handling, and disposing of construction materials and wastes properly, so as to prevent their contact with stormwater.

- c. Controlling and preventing the discharge of all potential pollutants, including pavement cutting wastes, paints, concrete, petroleum products, chemicals, wash water or sediments, and non-stormwater discharges to storm drains and watercourses.
- d. Using sediment controls or filtration to remove sediment when dewatering the site and obtaining all necessary permits.
- e. Avoiding cleaning, fueling, or maintaining vehicles on-site, except in a designated area where wash water is contained and treated.
- f. Delineating with field markers clearing limits, easements, setbacks, sensitive or critical areas, buffer zones, trees, and drainage courses.
- g. Protecting adjacent properties and undisturbed areas from construction impacts using vegetative buffer strips, sediment barriers or filters, dikes, mulching, or other measures as appropriate.
- h. Performing clearing and earth-moving activities only during dry weather.
- i. Limiting and timing application of pesticides and fertilizers to prevent polluted runoff.
- j. Limiting construction access routes and stabilizing designated access points.
- k. Avoiding tracking dirt or other materials off-site; cleaning off-site paved areas and sidewalks using dry sweeping methods.
- I. The contractor shall train and provide instructions to all employees and subcontractors regarding the construction best management practices.
- m. The approved erosion and sediment control plan shall be implemented prior to the beginning of construction.

<u>Mitigation Measure 13</u>: The applicant shall implement erosion control measures prior to the beginning of grading or construction operations. Such activities shall not commence until the associated building permit for the project has been issued.

<u>Mitigation Measure 14</u>: The project shall include water runoff prevention measures for the operation and maintenance of the project for the review and approval by the Community Development Director. The project shall identify best management practices (BMPs) appropriate to the uses conducted on-site to effectively prohibit the discharge of pollutants with stormwater runoff and other water runoff produced from the project.

Source: Project Application/Plans.

9.b.	Significantly deplete groundwater supplies or interfere significantly with groundwater recharge such that there would be a net deficit in aquifer volume or a lowering of the local groundwater table level (e.g., the production rate of pre-existing nearby wells would drop to a level which would not support existing land uses or planned uses for which permits have been granted)?			X
------	--	--	--	---

Discussion: The project will not involve direct use of groundwater as a domestic water source as the project site is located in a developed residential zone already serviced by Coastside County

Water District (CCWD). Coastside County Water District has verified the ability to provide domestic							
water bistrict (GCWB). Coastside County Water bistrict has verified the ability to provide domestic water service to this project.							
Source: Project Application/Plans.							
9.c.	Significantly alter the existing drainage pattern of the site or area, including through the alteration of the course of a stream or river, in a manner that would result in significant erosion or siltation on- or off-site?			X			
Discussion: The project involves only minor grading (approximately 60 cubic yards associated with a new retaining wall necessary for the split-level home design) and would not involve significant change in existing site topography. The project would not significantly alter site topography and would not impact the creek southeast of the parcel due to the proposed 30-foot creek setback. The project's impervious areas will increase but proposed new drainage facilities (as shown on the site plan) would capture and filter increased site runoff flow and volume in compliance with the County's Guidelines for Drainage Review.							
Sourc	e: Project Application/Plans.	T	T				
9.d.	Significantly alter the existing drainage pattern of the site or area, including through the alteration of the course of a stream or river, or significantly increase the rate or amount of surface runoff in a manner that would result in flooding onor off-site?			X			
	ession: Reference response to Section 9.c., Project Application/Plans.	, above.					
9.e.	Create or contribute runoff water that would exceed the capacity of existing or planned stormwater drainage systems or provide significant additional sources of polluted runoff?			Х			
Discu	ssion: Reference response to Section 9.c.,	, above.					
Source: Project Application/Plans and San Mateo County Drainage Policy.							
9.f.	Significantly degrade surface or groundwater water quality?				Х		
Discu	Discussion: Reference response to Section 9.c., above.						
Sourc	e: Project Application/Plans.						
9.g.	Result in increased impervious surfaces and associated increased runoff?			Х			

Discussion: Reference response to Section 9.c., above.
Source: Project Application/Plans.

10.	LAND USE AND PLANNING. Would the	project:			
		Potentially Significant Impacts	Significant Unless Mitigated	Less Than Significant Impact	No Impact
10.a.	Physically divide an established community?				Х
develo	ssion: The project involves development oped residential neighborhood that will not de: Project Application/Plans.				
10.b.	Conflict with any applicable land use plan, policy or regulation of an agency with jurisdiction over the project (including, but not limited to, the general plan, specific plan, local coastal program, or zoning ordinance) adopted for the purpose of avoiding or mitigating an environmental effect?			Х	
	ssion: Reference response to Section 1.f., e: Project Plans, San Mateo County Gener		an Mateo Zon	ing Regulation	ıs.
10.c.	Conflict with any applicable habitat conservation plan or natural community conservation plan?				Х
Local	ssion: The project site is located adjacent Coastal Program regulates development ad tion 4.a., above.				
Sourc	e: California Department of Fish and Wildli	fe, Habitat Cor	nservation Pla	nning.	
10.d.	Result in the congregating of more than 50 people on a regular basis?				X
Discussion: The project does not involve the congregation of more than 50 people as the project is for a new single-family residence. Source: Project Application/Plans.					
10.e.	Result in the introduction of activities not currently found within the community?				Х

Discussion: The proposed project would not result in the introduction of new activities in the area. The subject R-1 Zoning District permits single-family residential use and such use is established within the subject community. **Source:** Project Application/Plans. Serve to encourage off-site development Χ 10.f. of presently undeveloped areas or increase development intensity of already developed areas (examples include the introduction of new or expanded public utilities, new industry, commercial facilities or recreation activities)? **Discussion:** The addition of a new residence on the vacant parcel designated for residential use will not encourage off-site development as the project, including proposed utilities, will result in development of the subject parcel. The project would be served by water and sewer services already provided in the area. The project does not involve the establishment of new industry. commercial facilities or recreation activities. Source: Project Plans and San Mateo County GIS Resource Maps. 10.g. Create a significant new demand for Χ housing? **Discussion:** N/A. The project does not create any permanent jobs in the area and provides one additional dwelling in the area. Therefore, the project would not create a significant new demand for housing. **Source:** Project Plans and San Mateo County GIS Resource Maps.

11.	MINERAL RESOURCES. Would the project:					
		Potentially Significant Impacts	Significant Unless Mitigated	Less Than Significant Impact	No Impact	
11.a.	Result in the loss of availability of a known mineral resource that would be of value to the region or the residents of the State?				Х	
Discussion: The project site is not located in an area known for mineral resources nor does the project involve mineral extraction. Source: Project Plans and San Mateo County GIS Resource Maps.						
11.b.	Result in the loss of availability of a locally important mineral resource recovery site delineated on a local				Х	

	T	T					
general plan, specific plan or other land use plan?							
Discussion: Reference response to Section 11.a., above.							
Source: Project Plans and San Mateo County G	IS Resource M	laps.					
12. NOISE. Would the project result in:							
	Potentially Significant Impacts	Significant Unless Mitigated	Less Than Significant Impact	No Impact			
12.a. Exposure of persons to or generation of noise levels in excess of standards established in the local general plan or noise ordinance, or applicable standards of other agencies?			X				
Discussion: While this project will not generate noise levels in excess of residential levels once implemented, during construction activities increased noise levels may occur. However, noise sources associated with demolition, construction or grading of any real property are exempt from the County Noise Ordinance provided these activities occur during designated timeframes. Source: Project Application/Plans and San Mateo County Noise Ordinance.							
12.b. Exposure of persons to or generation of excessive ground-borne vibration or ground-borne noise levels?			X				
Discussion: Pile driving for pier foundations can be a potential source of excessive ground-borne vibration or ground-borne noise levels. While the foundation involves a pier and grade beam foundation, the Geotechnical Study recommends drilled piers or cast in place piers. Therefore, the project does not involve pile driving. Also, reference response to Section 12.a, above.							
Source: Project Application/Plans and San Mate	o County Nois	e Ordinance.					
12.c. A significant permanent increase in ambient noise levels in the project vicinity above levels existing without the project?				X			
Discussion: Reference response to Section 12.	a, above.						
Source: Project Application/Plans and San Mate	o County Nois	e Ordinance.					
12.d. A significant temporary or periodic increase in ambient noise levels in the project vicinity above levels existing without the project?			Х				
Discussion: Reference response to Section 12.	Discussion: Reference response to Section 12.a., above.						

Sourc	Source: Project Application/Plans and San Mateo County Noise Ordinance.						
12.e.	For a project located within an airport land use plan or, where such a plan has not been adopted, within 2 miles of a public airport or public use airport, exposure to people residing or working in the project area to excessive noise levels?			X			
airpor theref	Discussion: The project site is located outside the Community Noise Equivalent Level (CNEL) airport noise exposure contours identified in the Half Moon Bay Airport Land Use Plan and is therefore not exposed to significant levels of aircraft noise. Source: Project Application/Plans, San Mateo County Noise Ordinance and Airport Land Use Compatibility Plan (ALUCP).						
12.f.	For a project within the vicinity of a private airstrip, exposure to people residing or working in the project area to excessive noise levels?				Х		
Discussion: The project site is located within an existing single-family residential neighborhood and is not located within the vicinity of a private air strip.							
	Source: Project Application/Plans, San Mateo County Noise Ordinance and Airport Land Use Compatibility Plan (ALUCP).						

13.	POPULATION AND HOUSING. Would the project:				
		Potentially Significant Impacts	Significant Unless Mitigated	Less Than Significant Impact	No Impact
13.a.	Induce significant population growth in an area, either directly (for example, by proposing new homes and businesses) or indirectly (for example, through exten- sion of roads or other infrastructure)?			Х	

Discussion: Reference response to Section 10.f., above. The project involves the construction of only one new home and does not involve the establishment of a business. The project involves pavement of a road shoulder along 3rd Avenue to connect the property to the existing paved portion 3rd Avenue and does not involve extension of a road.

Source: Project Application/Plans.

13.b.	Displace existing housing (including low- or moderate-income housing), in an area that is substantially deficient in housing, necessitating the construction of replacement housing elsewhere?				X
-------	--	--	--	--	---

Discussion: The project does not displace housing but involves the construction of a new dwelling on a vacant parcel within an existing single-family residential area.

Source: Project Application/Plans.

14. PUBLIC SERVICES. Would the project result in significant adverse physical impacts associated with the provision of new or physically altered government facilities, the need for new or physically altered governmental facilities, the construction of which could cause significant environmental impacts, in order to maintain acceptable service ratios, response times or other performance objectives for any of the public services:

		Potentially Significant Impacts	Significant Unless Mitigated	Less Than Significant Impact	No Impact
14.a.	Fire protection?			Х	
14.b.	Police protection?			Х	
14.c.	Schools?			Х	
14.d.	Parks?			Х	
14.e.	Other public facilities or utilities (e.g., hospitals, or electrical/natural gas supply systems)?			X	

Discussion: The current level of public services will not be significantly affected by the addition of one new single-family residence in the neighborhood.

Source: Project Application/Plans.

15.	RECREATION. Would the project:				
		Potentially Significant Impacts	Significant Unless Mitigated	Less Than Significant Impact	No Impact
15.a.	Increase the use of existing neighborhood or regional parks or other recreational facilities such that significant physical deterioration of the facility would occur or be accelerated?			X	
beyon	ssion: The project will not generate an incred the service levels anticipated for the area. E: Project Application/Plans.		se of existing r	ecreational fac	cilities
15.b.	Include recreational facilities or require the construction or expansion of recreational facilities which might have an adverse physical effect on the environment?				Х

Discussion: The project does not include any recreational facilities. As described in Section 15.a., New or expanded recreational facilities will not be required by this project.

Source: Project Application/Plans.

16. TRANSPORTATION/TRAFFIC. Would the project:

		Potentially Significant Impacts	Significant Unless Mitigated	Less Than Significant Impact	No Impact
na eff cir mo tra rel sy: int fre	conflict with an applicable plan, ordi- ance or policy establishing measures of fectiveness for the performance of the rculation system, taking into account all odes of transportation including mass ansit and non-motorized travel and elevant components of the circulation ystem, including, but not limited to, tersections, streets, highways and eeways, pedestrian and bicycle paths, and mass transit?			X	

Discussion: The proposed single-family residence will not significantly increase the vehicular or pedestrian traffic nor change their patterns in the area beyond the levels anticipated for the area.

Source: Project Plans and Field Observation.

16.b.	Conflict with an applicable congestion management program, including, but not limited to, level of service standards and travel demand measures, or other standards established by the County congestion management agency for designated roads or highways?			X	
Discu	ssion: Reference response to Section 16.a	ı., above.			
	e: Project Plans and Field Observation.	,			
16.c.	Result in a change in air traffic patterns, including either an increase in traffic levels or a change in location that results in significant safety risks?				X
Discu	ssion: N/A. The project will not result in a	change in air t	raffic patterns		
	e: Project Application/Plans and San Mate	_	-		
16.d.	Significantly increase hazards to a design feature (e.g., sharp curves or dangerous intersections) or incompatible uses (e.g., farm equipment)?			Х	
drivew Works	ssion: The project includes pavement of the vay accessed directly from 3rd Avenue, which and preliminarily approved.				
Sourc	e: Project Plans and Field Observation.		<u> </u>		
16.e.	Result in inadequate emergency access?				Х
Sectio	ssion: The project will not impact emergen n 8.g., above. e: Project Plans and Field Observation.	cy access to the	he area. Refe	rence respons	se to
16.f.	Conflict with adopted policies, plans, or programs regarding public transit, bicycle, or pedestrian facilities, or otherwise decrease the performance or safety of such facilities?			Х	
for access and pr reside	ssion: No sidewalks are present in this are cess. The project includes pavement of the sed directly from 3rd Avenue, which has been teliminarily approved. The project involves the ntially zoned parcel and would not conflict wor programs regarding public transit, bicycless.	road shoulder en reviewed by he developme rith pedestrian	for 3rd Avenu the Department of residenti facilities or ac	ie and a new o ent of Public V al uses on a	driveway Vorks

Source: Project Plans and Field Observation.

16.g. Cause noticeable increase in pedestrian traffic or a change in pedestrian patterns?		X	
Discussion: Reference response to Section 16.6 Source: Project Plans and Field Observation.	., above.		
16.h. Result in inadequate parking capacity?		Х	
Discussion: The project complies with applicable on-site covered parking spaces. Source: Project Plans and Field Observation.	e County's Parking Regul	ations, as it inclu	des two

17. **UTILITIES AND SERVICE SYSTEMS**. Would the project: Significant Less Than Potentially Significant Unless Significant No Impacts Mitigated Impact Impact 17.a. Exceed wastewater treatment require-Χ ments of the applicable Regional Water **Quality Control Board? Discussion:** The project site would be serviced by Granada Community Services District (GCSD) for sanitary sewer service. GCSD has confirmed that it has the capacity to serve the project at the subject property. Any increase in the total wastewater treatment by GCSD would be minimal associated with one new single-family dwelling and associated residents. **Source:** Project Application/Plans. Χ 17.b. Require or result in the construction of new water or wastewater treatment facilities or expansion of existing facilities, the construction of which could cause significant environmental effects? **Discussion:** Reference response to Section 17.a., above. Source: Project Application/Plans. 17.c. Require or result in the construction of Χ new stormwater drainage facilities or expansion of existing facilities, the construction of which could cause significant environmental effects? **Discussion:** Proposed new on-site drainage facilities would minimize the impacts of runoff to

off-site areas and facilities. Reference Section 9.c., above.

Source: Project Application/Plans.

entitle-				Х
tion 9.b., ab	ove.			
r from CCWI	D dated Au	gust 14, 2014	and Letter fro	om
rves s oject's				X
tion 17.a., a	above.			
				Х
service via a lid waste wo	an exclusive	franchise agi	eement with F	Recology
O website.				
				Х
tion 17.f., at	bove.			
cluding water action			X	
ove.		<u> </u>		
			Х	
	r from CCW vaste- erves s oject's ne ction 17.a., a cient tte the n a develope service via a did waste wo idents. D website. ocal o solid	entitle- or ction 9.b., above. r from CCWD dated Au vaste- erves s oject's ne ction 17.a., above. ction 17.a., above. cient tte the n a developed residenti service via an exclusive slid waste would be mini idents. D website. ocal o solid ction 17.f., above.	entitle- or ction 9.b., above. r from CCWD dated August 14, 2014 vaste- erves s oject's ne ction 17.a., above. ctient tte the n a developed residential area alread service via an exclusive franchise agr lid waste would be minimal associate idents. D website. ocal o solid ction 17.f., above.	entitle- or ction 9.b., above. r from CCWD dated August 14, 2014 and Letter fro vaste- erves s oject's ine ction 17.a., above. ctient tie the n a developed residential area already adequately asservice via an exclusive franchise agreement with F service via an exclusive franchise agreement with F service via an exclusive franchise agreement with one ne idents. D website. cocal o solid ction 17.f., above. X ause a X

Discussion: Reference response to Section 14 and Sections 17.a. through 17.f., above.

Source: Project Application/Plans.

18.	MANDATORY FINDINGS OF SIGNIFICAL	NCE.			
		Potentially Significant Impacts	Significant Unless Mitigated	Less Than Significant Impact	No Impact
18.a.	Does the project have the potential to degrade the quality of the environment, significantly reduce the habitat of a fish or wildlife species, cause a fish or wildlife population to drop below self-sustaining levels, threaten to eliminate a plant or animal community, reduce the number or restrict the range of a rare or endangered plant or animal or eliminate important examples of the major periods of California history or prehistory?		X		
and w would	rission: Yes, as discussed in Section 4.a., a ridlife species in the area. Implementation of adequately reduce project impacts to a lesse: San Mateo County General Plan Sensitiv	f mitigation me than significa	easures includ int level.		
18.b.	Does the project have impacts that are individually limited, but cumulatively considerable? ("Cumulatively considerable" means that the incremental effects of a project are considerable when viewed in connection with the effects of past projects, the effects of other current projects, and the effects of probable future projects.)			X	
involv impac 16.f.,	es an addition to the existing residential devertes that are individually limited, but cumulative above. No cumulative effects have been ide	elopment. The ely considerab	erefore, the prole. Also, refe	oject would no	ot have
Sourc	ce: Project Application/Plans.		T		Т
18.c.	Does the project have environmental effects which will cause significant adverse effects on human beings, either directly or indirectly?		X		

Discussion: As previously discussed, the project could result in environmental impacts that could both directly and indirectly cause impacts on human beings. However, implementation of mitigation measures included in this document would adequately reduce project impacts to a less than significant level.

Source: Project Application/Plans.

RESPONSIBLE AGENCIES. Check what agency has permit authority or other approval for the project.

AGENCY	YES	NO	TYPE OF APPROVAL
U.S. Army Corps of Engineers (CE)		Χ	
State Water Resources Control Board		Х	
Regional Water Quality Control Board		Х	
State Department of Public Health		Х	
San Francisco Bay Conservation and Development Commission (BCDC)		Х	
U.S. Environmental Protection Agency (EPA)		Χ	
County Airport Land Use Commission (ALUC)		X	
CalTrans		Х	
Bay Area Air Quality Management District		Х	
U.S. Fish and Wildlife Service		Х	
Coastal Commission		Х	
Sewer District: Granada Community Services District		Х	
Water District: Coastside County Water District		Х	

MITIGATION MEASURES		
	<u>Yes</u>	<u>No</u>
Mitigation measures have been proposed in project application.	X	
Other mitigation measures are needed.	X	

The following measures are included in the project plans or proposals pursuant to Section 15070(b)(1) of the State CEQA Guidelines:

<u>Mitigation Measure 1</u>: Any proposed construction or project related activities shall occur outside of the 30-foot buffer zone setback as required by the Local Coastal Program (LCP). Prior to the

issuance of a building permit, the edge of the 30-feet buffer zone shall be surveyed in consultation with the biologist and added to the project survey and site plan for submittal and review by the Current Planning Section.

<u>Mitigation Measure 2</u>: Any initiation of project grading or construction or proposed trimming or removal of trees or shrubs shall occur only during bird non-nesting season (September 1 - February 14).

<u>Mitigation Measure 3</u>: In the event of initiation of project grading or construction or trimming or removal of trees or shrubs during the nesting season (February 15 - August 31), the applicant shall submit a pre-construction nesting bird survey prepared by a biologist.

<u>Mitigation Measure 4</u>: In the event that active nests are observed within the project site, suitable buffers shall be established, as determined by a qualified biologist, depending on the types of species observed, location of nests, and project construction activities conducted and may range from 25 to 75-foot buffers for passerine birds and up to 250-foot buffers for raptors.

Mitigation Measure 5: If concentrations of prehistoric or historic-era materials are encountered during project activities, all work in the immediate vicinity stop until a qualified archaeologist can evaluate the finds and make recommendations.

Mitigation Measure 6: The project applicant or archaeologist shall immediately notify the Current Planning Section of any discoveries made and shall provide the Current Planning Section with a copy of the archaeologist's report and recommendations prior to any further grading or construction activity in the vicinity.

<u>Mitigation Measure 7</u>: A discovery of a paleontological specimen during any phase of the project shall result in a work stoppage in the vicinity of the find until it can be evaluated by a professional paleontologist. Should loss or damage be detected, additional protective measures or further action (e.g., resource removal), as determined by a professional paleontologist, shall be implemented to mitigate the impact.

Mitigation Measure 8: The property owner, applicant, and contractors must be prepared to carry out the requirements of California State law with regard to the discovery of human remains during construction, whether historic or prehistoric. In the event that any human remains are encountered during site disturbance, all ground-disturbing work shall cease immediately and the County coroner shall be notified immediately, along with a qualified archaeologist. If the remains are of Native American origin, the Coroner must notify the Native American Heritage Commission (NAHC) within 24 hours. The NAHC then shall notify the Most Likely Descendent, who has 48 hours to make recommendations to the landowner for the disposition of the remains.

<u>Mitigation Measure 9</u>: Prior to Planning approval of the building permit for the project, the applicant shall demonstrate compliance with the recommendations of the Geotechnical Study prepared by Sigma Prime Geosciences, Inc., dated April 21, 2010 (Geotechnical Study).

Mitigation Measure 10: Resistance to lateral loads may be provided by passive pressure acting against the sides of foundation, neglecting the upper 1 foot of the soil, and by base friction below the foundations. An equivalent fluid weight of 300 pcf shall be used in design to calculate the passive pressure. Although the upper 1 foot of soil should be neglected for passive resistance, the passive pressure should be calculated from the ground surface. A base friction coefficient of 0.30, multiplied by the vertical dead load shall be used to calculate the base friction lateral resistance.

<u>Mitigation Measure 11</u>: Implement best management practices (BMPs) for erosion and sediment control during all phases of building to include pre- and post-construction activities.

<u>Mitigation Measure 12</u>: Prior to the beginning of any construction or grading activities, the applicant shall implement the approved erosion and sediment control plan. Erosion

control measure deficiencies, as they occur, shall be immediately corrected. The goal is to prevent sediment and other pollutants from leaving the project site and to protect all exposed earth surfaces from erosive forces. Said plan shall adhere to the San Mateo Countywide Stormwater Pollution Prevention Program "General Construction and Site Supervision Guidelines," including:

- a. Stabilizing all denuded areas and maintaining erosion control measures continuously between October 1 and April 30. Stabilizing shall include both proactive measures, such as the placement of hay bales or coir netting, and passive measures, such as revegetating disturbed areas with plants propagated from seed collected in the immediate area.
- b. Storing, handling, and disposing of construction materials and wastes properly, so as to prevent their contact with stormwater.
- c. Controlling and preventing the discharge of all potential pollutants, including pavement cutting wastes, paints, concrete, petroleum products, chemicals, wash water or sediments, and non-stormwater discharges to storm drains and watercourses.
- d. Using sediment controls or filtration to remove sediment when dewatering the site and obtaining all necessary permits.
- e. Avoiding cleaning, fueling, or maintaining vehicles on-site, except in a designated area where wash water is contained and treated.
- f. Delineating with field markers clearing limits, easements, setbacks, sensitive or critical areas, buffer zones, trees, and drainage courses.
- g. Protecting adjacent properties and undisturbed areas from construction impacts using vegetative buffer strips, sediment barriers or filters, dikes, mulching, or other measures as appropriate.
- h. Performing clearing and earth-moving activities only during dry weather.
- i. Limiting and timing application of pesticides and fertilizers to prevent polluted runoff.
- j. Limiting construction access routes and stabilizing designated access points.
- k. Avoiding tracking dirt or other materials off-site; cleaning off-site paved areas and sidewalks using dry sweeping methods.
- I. The contractor shall train and provide instructions to all employees and subcontractors regarding the construction best management practices.
- m. The approved erosion and sediment control plan shall be implemented prior to the beginning of construction.

<u>Mitigation Measure 13</u>: The applicant shall implement erosion control measures prior to the beginning of grading or construction operations. Such activities shall not commence until the associated building permit for the project has been issued.

<u>Mitigation Measure 14</u>: The project shall include water runoff prevention measures for the operation and maintenance of the project for the review and approval by the Community Development Director. The project shall identify best management practices (BMPs) appropriate to the uses conducted on-site to effectively prohibit the discharge of pollutants with stormwater runoff and other water runoff produced from the project.

DETERMINATION (to be	completed by the	Lead Agency).
On the basis of this initial	evaluation:	

I find the proposed project COULD NOT have a significant effect on the environment, and a NEGATIVE DECLARATION will be prepared by the Planning Department.

I find that although the proposed project could have a significant effect on the environment, there WILL NOT be a significant effect in this case because of the mitigation measures in the discussion that have been included as part of the proposed project. A NEGATIVE DECLARATION will be prepared.

I find that the proposed project MAY have a significant effect on the environment, and an ENVIRONMENTAL IMPACT REPORT is required.

Signature

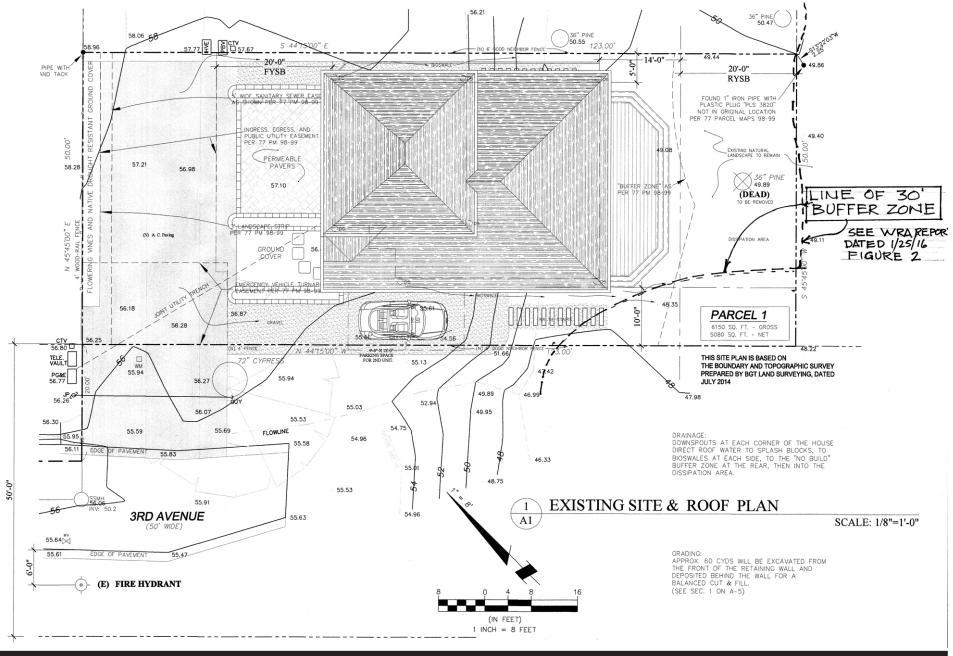
Dennis Aguirre, Planner III

Name, Title

ATTACHMENTS:

- A. Project Plans
- B. Biological Constraints and Environmentally Sensitive Habitat Areas Assessment Report, dated January 25, 2016, prepared by WRA Environmental Consultants
- C. Geotechnical Study, dated April 21, 2010, prepared by Sigma Prime Geosciences, Inc.
- D. California Historical Society Information System Comment Letter, dated May 3, 2016
- E. Energy Efficient Climate Action Plan Checklist, submitted by applicant on May 3, 2016
- F. Sigma Prime Geosciences, Inc., Email Response Letter, dated May 3, 2016
- G. Archaeological Resources Study prepared by Michael Newland, Staff Archaeologist, Anthropological Studies Center, Sonoma State University, dated August 2016.
- H. Sigma Prime Geosciences, Inc., Email Response Letter, dated September 12, 2016
- I. Sigma Prime Geosciences, Inc., Email Response Letter, dated October 25, 2016

DPA:pac - DPAAA0231 WPH.DOCX



San Mateo County Planning Commission Meeting

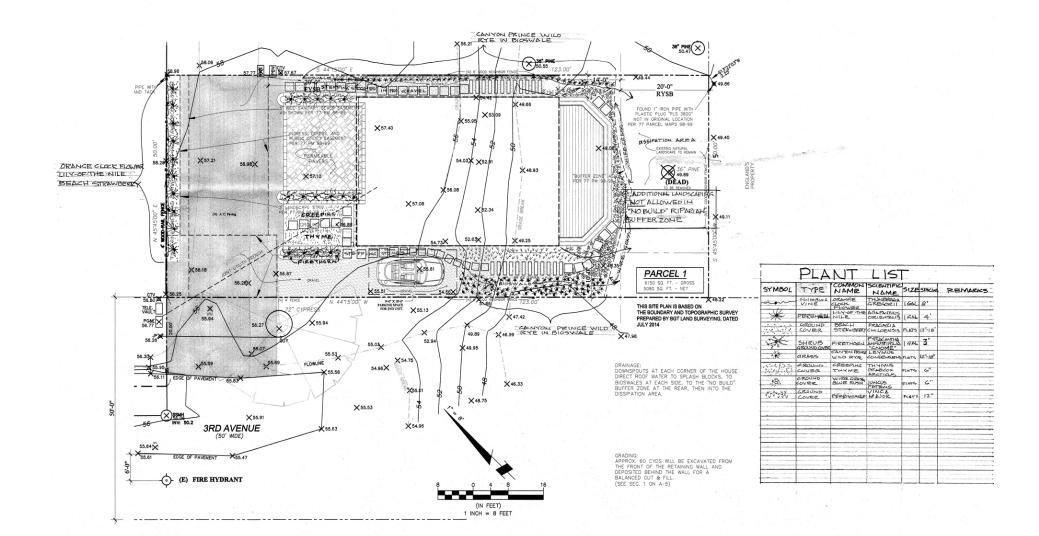
Owner/Applicant:

File Numbers:

Attachment:

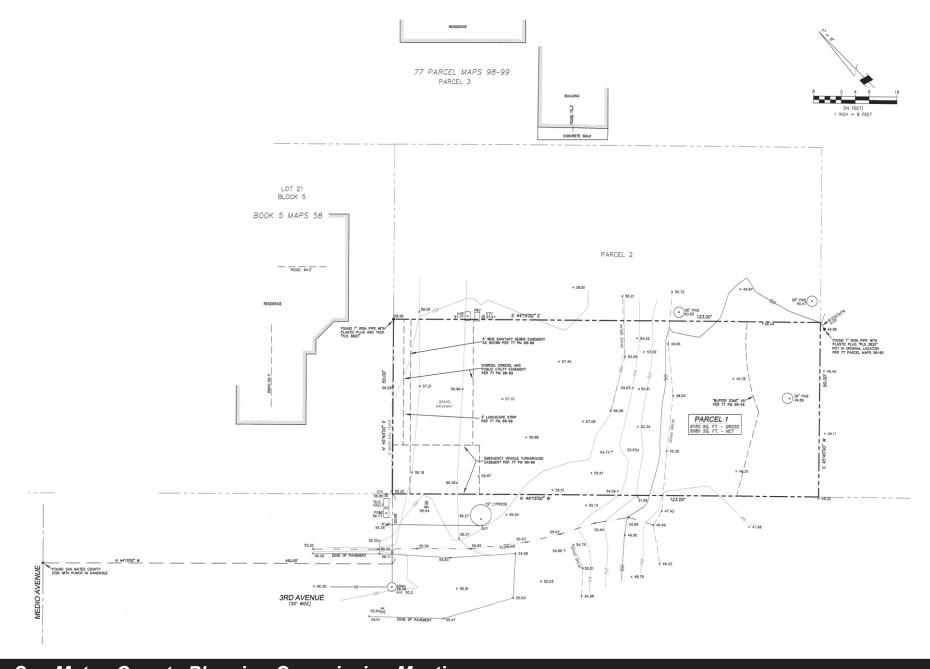
MND

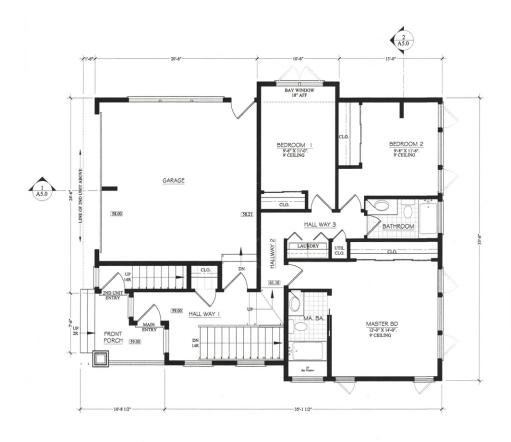
MND

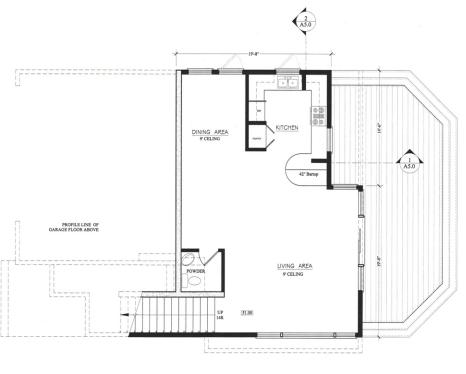


1	LANDSCAPE PLAN	
LP		SCALE: 1/8"=1'-0

San Mateo County Planning Commission Meeting	
Owner/Applicant:	Attachment:
File Numbers:	







1	PROPOSED	SECOND	FLOOR	PLAN	(Entry	Level)
A2.0						

SCALE: 1/4"=1'-0"

PROPOSED FIRST FLOOR (Lowest Level)

SCALE: 1/4"=1'-0"

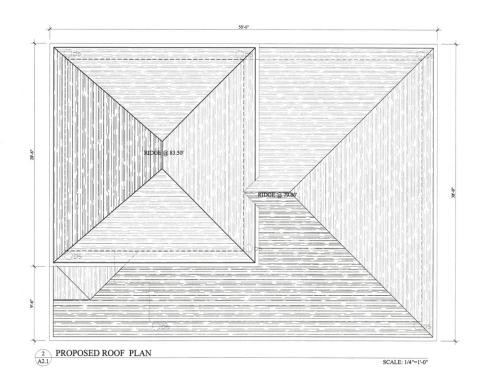
San Mateo County Planning Commission Meeting

Owner/Applicant:

Attachment:

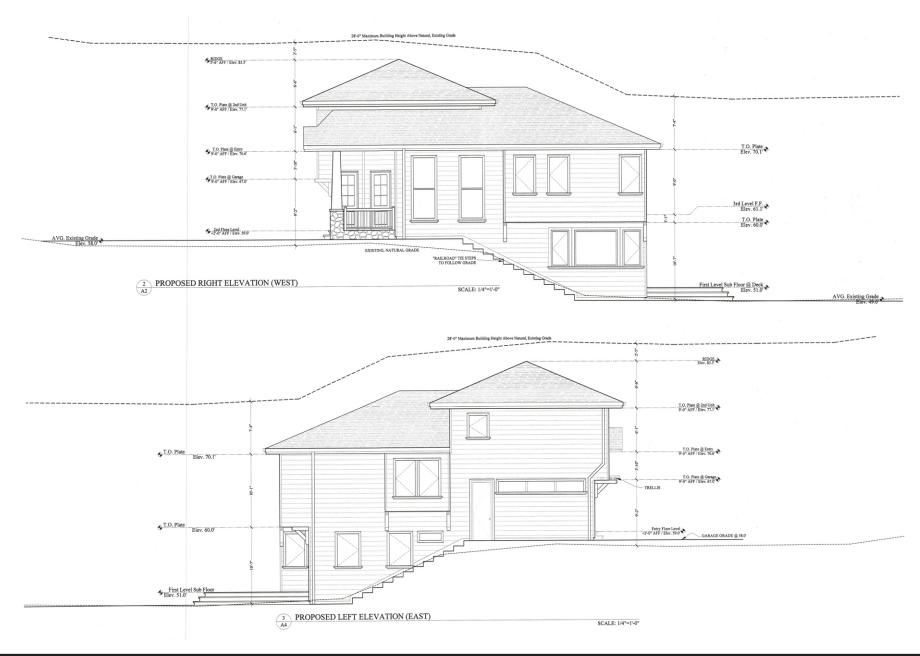
File Numbers:



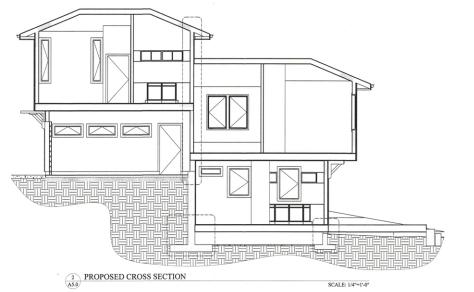


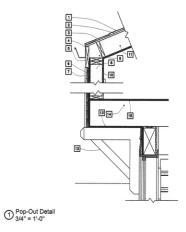


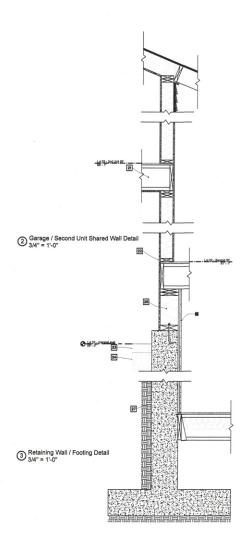


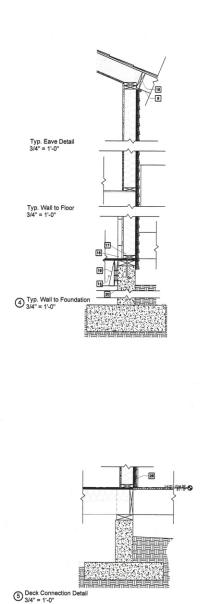












ATTACHMENT B Re-Cir. of the IS/MND



January 25, 2016

Stephen Semprevivo 720 Mill Street Half Moon Bay, CA 94019

Re: Biological Constraints and Environmentally Sensitive Habitat Areas Assessment for APN 048-042-280 and -290 Half Moon Bay, San Mateo County, California

Dear Mr. Semprevivo,

The purpose of this letter is to inform you of the results of the biological constraints and Environmentally Sensitive Habitat Area (ESHA) assessments at two undeveloped parcels (APN 048-042-280 and 048-042-290) located at the end of 3rd Avenue, Half Moon Bay, San Mateo County, California (Figure 1). Construction of residences is proposed on the parcels (Project). The assessment encompassed both parcels and the surrounding 50 feet (Study Area) to identify any potential sensitive habitats in the vicinity. The purpose of these assessments is to comply with the San Mateo County Midcoast Local Coastal Program (LCP).

Figures are provided in Attachment A, the list of observed species from the 2015 site assessment are provided in Attachment B, and photographs depicting the current Study Area conditions are provided in Attachment C.

Survey Methods

A site visit to the Study Area was made on December 31, 2015 by WRA biologist Erich Schickenberg (wetland and plant ecologist) and reviewed by Patricia Valcarcel (wildlife biologist). Prior to the site visit, a review was conducted of background information including:

- San Mateo County Midcoast Local Coastal Program (LCP) biological resources policies
- San Mateo County Heritage Tree Ordinance
- California Department of Fish and Wildlife (CDFW) California Natural Diversity Database (CNDDB; CDFW 2015)
- California Native Plant Society (CNPS) Online Inventory of Rare and Endangered Plants (CNPS 2015)
- U.S. Fish and Wildlife Service (USFWS) 7.5' Quadrangle Species Lists for the Montara Mountain and Half Moon Bay quadrangles (USFWS 2015)
- CDFG publication "California's Wildlife, Volumes I-III" (Zeiner et al. 1990)
- CDFG publication "California Bird Species of Special Concern" (Shuford and Gardali 2008)
- CDFG publication "Amphibians and Reptile Species of Special Concern in California" (Jennings 1994)
- A Field Guide to Western Reptiles and Amphibians (Stebbins 2003)

The Study Area was traversed on foot by the WRA biologist and examined for: (a) sensitive natural communities as defined by the CDFW and LCP and, (b) for the presence, and potential to support, special-status plant and wildlife species. Vegetation within the Study Area and vicinity was also evaluated for riparian habitat criteria and/or unvegetated streams as defined by the LCP. If a special-status species was observed during the site visit, its presence is recorded and discussed further below. For some species, a site assessment visit at the level conducted for this report may not be sufficient to determine presence or absence of a species to the specifications of regulatory agencies. In these cases, a species may be assumed to be present or further protocol-level special-status species surveys may be necessary. Special-status species for which further protocol-level surveys may be necessary are described further below.

Survey Results

Study Area Description

The Study Area is located at the end of 3rd Avenue in the Miramar neighborhood of Half Moon Bay. It consists of undeveloped ruderal uplands and Arroyo de en Medio, an intermittent stream. The southern portion of the Study Area is a mix of several vegetation types, including blue gum (*Eucalyptus globulus*) grove, ruderal/disturbed and arroyo willow scrub. Within the ordinary high water mark (OHWM) of Arroyo de en Medio minimal riparian vegetation is present except a small patch of arroyo willow scrub in the south. Wetland plants seen within the OHWM include water parsley (*Oenanthe sarmentosa*, OBL), California figwort (*Scrophularia californica*, FAC), dock (*Rumex pulcher*, FAC), and arroyo willow (*Salix lasiolepis*, FACW). Non-wetland plants within the OHWM include California blackberry (*Rubus ursinus*), English ivy (*Hedera helix*), veldt grass (*Ehrharta erecta*), sour clover (*Oxalis pes-carpe*), garden nasturtium (*Tropaeolum majus*), tower-of-jewels (*Echium* sp.), and cape ivy (*Delairea odorata*). Four 36-inch diameter breast height (dbh) Monterey pine trees and one 72-inch dbh Monterey cypress occur within the Study Area. The Study Area is bounded by residential development and neighborhood roads.

Vegetation Communities

Three vegetation communities are present in the Study Area: blue gum grove, ruderal/disturbed and arroyo willow scrub (Figure 2). Ruderal/disturbed habitat will be permanently and temporarily disturbed by the construction of a residence. Blue gum grove and arroyo willow occur only within the Arroyo de en Medio corridor and are not expected to be directly disturbed by the construction of a residence. Arroyo de en Medio is designated a Sensitive Habitat Area (Mid-Coast San Mateo County LCP Sensitive Habitats Map) and arroyo willow scrub is a riparian corridor and sensitive habitat by the LCP. Both ruderal/disturbed and blue gum grove are non-sensitive vegetation communities.

Non-Sensitive Vegetation Communities

The ruderal/disturbed vegetation is the dominant vegetation within the Study Area, and it encompasses approximately 0.47 acre. Non-native forbs dominate the ruderal vegetation. The ruderal uplands are dominated by weedy vegetation including ripgut brome (*Bromus diandrus*), slender oats (*Avena barbata*), garden nasturtium, tower-of-jewels, and sour clover. Several large, dead or decadent Monterey Pine (*Pinus radiata*) trees are present in this ruderal upland

area. The slopes leading down to Arroyo de en Medio creekbed are covered in veldt grass (*Ehrharta erecta*), garden nasturtium, cape ivy, poison oak (*Toxicodendron diversilobum*), and sour clover.

The blue gum grove is located along the Arroyo de en Medio at the eastern portion of the Study Area and encompassing approximately 0.10 acre. The blue gum grove forms an intermittent to dense canopy over the stream, depositing large amounts of litter within and along the banks. Blackwood acacia (*Acacia melanoxylon*) and silver wattle (*Acacia dealbata*) are also present in the canopy. The understory is sparse California blackberry, English ivy and cape ivy. One small arroyo willow and one California coffeeberry (*Frangula californica*) are present in this area.

Sensitive Vegetation Communities and Wetland and Waters Features

Approximately 0.01 acre of arroyo willow scrub is located in the southeast corner of the Study Area. Arroyo willow canopy is over 50 percent cover and considered a riparian corridor and Sensitive Habitat Area per the LCP. Understory is sparse with little to no cover, however edges around the arroyo willow scrub have an intermittent cover of garden nasturtium, California blackberry and cape ivy.

Riparian Corridor

Riparian Corridor and Buffer Zones Defined in the San Mateo County Local Coastal Program

Pursuant to the LCP, riparian corridors are defined as an association of plant and animal species containing at least 50 percent cover of the following species: red alder, jaumea, pickleweed, big leaf maple, narrow-leaf cattail, arroyo willow, broadleaf cattail, horsetail, creek dogwood, black cottonwood, and box elder. For perennial streams, the LCP requires a buffer 50 feet outward from the limit of riparian vegetation. For intermittent streams, the LCP requires a buffer 30 feet outward from the limit of riparian vegetation. Where no riparian vegetation exists, buffer zones along intermittent streams extend 30 feet from the stream midpoint as shown in Figure 2.

Within riparian corridors, the following uses are permitted: 1) education and research; 2) consumptive uses as provided for in the Fish and Game Code and Title 14 of the California Administrative Code, 3) fish and wildlife management activities, 4) trails and scenic overlooks on public lands, and 5) necessary water supply projects. Relevant permitted uses in buffer zones include 1) uses permitted in riparian corridors, 2) residential uses on existing legal building sites, set back 20 feet from the limit of riparian vegetation only if no feasible alternative exists and if no other building site on the parcel exists, 3) on parcels designated as Agriculture, Open Space, or Timber Production on the LCP Land Use Plan Map, residential structures or impervious surfaces only if no feasible alternative exists.

Riparian Corridor and Buffer Zones Applicable to the Study Area

Arroyo de en Medio drains west to the Pacific Ocean; however, it is dammed approximately 1.5 miles upstream from the Study Area. The portion of Arroyo de en Medio adjacent to the Study Area contained a small amount of running water at the time of the site visit on December 31, 2015. Based on available USGS topographic maps (USGS 1991) and aerial photographs (Google Earth 2015), Arroyo de en Medio is considered intermittent waters. Accordingly, a 30-

foot setback from edge of riparian is required. The arroyo willow identified in the Study Area is considered a riparian corridor under the LCP; however, a majority of the Arroyo de en Medio in the Study Area does not contain riparian vegetation and in these areas the buffer is extended 30-feet from the midpoint of the creek (Figure 2). For the purposes of this assessment, the limit of riparian vegetation is defined as the dripline of the arroyo willows to encompass the riparian corridor and sensitive habitat definitions in the LCP.

Special-Status Species

Special-Status Plants

Based upon a review of the resources and databases discussed previously, all special-status plant species documented in the vicinity of the Study Area were assessed. Figure 3 shows occurrences documented within 2 miles of the Study Area in the CNDDB (CDFW 2015). No special-status plant species were observed in the Study Area. Many species requiring certain habitat types not present in the Study Area, such as serpentine endemics and plants requiring coastal bluff or scrub habitats, were determined to have no potential to occur. Of the 27 special-status plant species evaluated, all were determined to have no potential or a low potential to occur based on the high disturbance levels in and around the Study Area and/or a lack of suitable habitat components in the Study Area. Although the site visit did not constitute a protocol-level rare plant survey, no special-status plants or their habitats were observed.

San Mateo County Heritage Tree and Significant Tree Ordinances

Pursuant to the County of San Mateo Heritage Tree Ordinance (Ordinance No. 2427), "Heritage" trees may be subject to regulation under the tree ordinance pursuant to the ordinance. Several native species above certain diameter breast height (dbh) are considered "Heritage" trees and include madrone, coast live oak, and California bay laurel trees. Permits may be required by the County for the trimming or removal of trees which qualify for heritage status under the Ordinance. Under the same ordinance, "Significant" trees are subject to regulation. "Significant" trees are any species which have dbh 38 inches or greater. The trees currently within the Study Area are silver wattle, blackwood acacia, white alder (Alnus rhombifolia), blue gum, California coffeeberry, Monterey cypress (Hesperocyparis macrocarpa), arroyo willow, lollypop tree (Myoporum laetum), Monterey pine (Pinus radiata), and coast redwood (Sequoia sempervirens). None of these species are covered under the San Mateo County Heritage Tree Ordinance; therefore no "Heritage" trees occur in the Study Area. However, one 72-inch Monterey cypress does occur in the Study Area and is considered a "Significant" tree. Removal of this tree may require a permit.

Special-Status Wildlife

Based upon a review of the databases and literature, 39 special-status wildlife species have been documented to occur in the vicinity of the Study Area. Figure 3 shows occurrences documented within 2 miles of the Study Area in the CNDDB (CDFW 2015). Of the 39 special-status wildlife species documented to occur in the vicinity, only one species, Allen's hummingbird (*Selasphorus sasin*), has a moderate potential to occur within the Study Area and is discussed further below. Most species do not have potential to occur because a lack of suitable habitat including no aquatic features for breeding, no serpentine habitat, no dense

understory vegetation, and barriers to dispersal. Cavities are not present in the trees within the Study Area; therefore, the Study Area is unlikely to support cavity nesting bird or bat species.

California red-legged frog (Rana draytonii; CRLF) is unlikely to be present because of a lack of suitable pond breeding habitat in the vicinity of the Study Area. Typical CRLF breeding habitat is characterized by deep and still or slow-moving water associated with emergent marsh and/or riparian vegetation. CRLF often seek upland refugia during the dry months, over-summering in small mammal burrows, moist leaf litter, incised stream channels, or large cracks in the bottom of dried ponds (Jennings and Hayes 1994). Adult and sub-adult CRLF may disperse between breeding habitats and nearby riparian and/or estivation habitats during the respective rainy season and summer. During such dispersals, frogs can travel up to one mile over a variety of topographic and habitat types during rain events or wet weather (Bulger et al. 2003, Fellers and Kleeman 2007, USFWS 2010); however, typical dispersal distances are less than 0.5 mile (Fellers 2005). Dispersal habitat is defined as accessible upland or riparian habitats between occupied locations within one mile of each other that allow for movement between these sites and do not contain barriers to movement (USFWS 2010). Moderate to high density urban or industrial developments, large reservoirs and heavily traveled roads without bridges or culverts are considered barriers to dispersal (USFWS 2010). Arroyo de en Medio in the vicinity of the Study Area is an intermittent creek and does not contain suitable breeding habitat based upon water levels and vegetation. The lower Arroyo de en Medio system is not known to support CRLF (CDFW 2015), and urban development is present between the Study Area and occupied habitats one mile to the northeast and southeast. Based upon the intermittent status of Arroyo de en Medio and the lack of suitable breeding habitat in the vicinity of the Study Area, it is unlikely CRLF is present within the Study Area and unlikely to use this section of Arroyo de en Medio as dispersal habitat.

San Francisco gartersnake (*Thamnophis sirtalis tetrataenia*; SFGS) is also unlikely to occur within the Study Area based upon a lack of suitable habitat in the vicinity. The preferred habitat of SFGS is a densely vegetated pond near an open hillside where they can sun themselves, feed, and find cover in rodent burrows; however, considerably less ideal habitats can be successfully occupied. Temporary ponds and other seasonal freshwater bodies are also used. Emergent and bankside vegetation such as cattails (*Typha* spp.), bulrushes (*Scirpus* spp.) and spike rushes (*Juncus* spp.and *Eleocharis* spp.) apparently are preferred and used for cover. The area between stream and pond habitats and grasslands or bank sides is used for basking, while nearby dense vegetation or water often provide escape cover (USFWS 2006). During periods of heavy rain or shortly after, SFGS may make long-distance movements of up to 1.25 miles along drainages within the dense riparian cover, and are not documented to travel over open terrain (McGinnis 2001). The nearest SFGS occurrence is over 1.5 miles to the south and dispersal barriers including development are present between the occurrence and the Study Area. It is unlikely SFGS will occur in the Study Area or vicinity because of the lack of suitable pond habitat and distance from occupied habitat.

Allen's hummingbird (*Selasphorus sasin*), USFWS Bird of Conservation Concern. Allen's hummingbird, common in many portions of its range, is a summer resident along the majority of California's coast and a year-round resident in portions of coastal southern California and the Channel Islands. Breeding occurs in association with the coastal fog belt, and typical habitats used include coastal scrub, riparian, woodland and forest edges, and eucalyptus and cypress groves (Mitchell 2000). It feeds on nectar, as well as insects and spiders. The willows and blue gum in the Study Area provide suitable nesting habitat and Allen's hummingbird is known to

nest in suburban habitats in the vicinity. Allen's hummingbird has a high potential to nest in the arroyo willow scrub and blue gum grove within the Study Area.

Impacts and Recommendations

The Study Area contains a riparian corridor and has potential to support one special-status bird species. In addition, most native bird nests are protected under the Migratory Bird Treaty Act. No rare, endangered, or unique species are anticipated to be present in the Study Area. Recommendations to protect the riparian corridor and nesting birds are described below.

Riparian Corridor

Per LCP guidelines, Arroyo de en Medio is an Environmentally Sensitive Habitat Area and setbacks are recommended to avoid impacts to the Arroyo de en Medio riparian corridor. The setback for an intermittent creek is 30 feet from edge of riparian habitat or centerline of the creek where no riparian vegetation is present. Based upon the vegetation in the Study Area, the setback is recommended to be 30 feet from the dripline of the arroyo willow habitat and from the centerline of the creek elsewhere in the Study Area. The setback is shown in Figure 2.

• It is recommended that any proposed construction or project activities remain outside of the 30-foot setback to remain in compliance with the LCP.

Special-Status and Non-Special-Status Nesting Birds

One special-status and several non-special-status bird species have potential to nest within the Study Area. Therefore, the following measures are recommended to avoid impacts to active nests of both special-status and non-special-status bird species:

- Trees or shrubs proposed for removal or trimming should be removed or trimmed during the bird non-nesting season (September 1 February 14).
- If tree or shrub removal or Project activities are initiated during the nesting season (February 15 August 31), a pre-construction nesting bird survey is recommended to avoid impacts to both special-status and non-special-status bird species.
 - If active nests are observed, a qualified biologist will determine suitable buffers based upon nest location and bird species. Buffers will be dependent upon species, nest location and project activities, but may range between 25-75 feet for passerine birds and up to 250 feet for raptors.

Summary

Based upon a review of databases and a site visit to the Study Area on December 31, 2015, one sensitive habitat is present within the Study Area, the Arroyo de en Medio riparian corridor. It is recommended that any proposed construction or project activities maintain a 30-foot setback from the riparian corridor as shown in Figure 2. Avoidance of the bird nesting season or pre-construction surveys for nesting birds are recommended for tree or shrub removal and initiation of Project activities. No special-status plant species have potential to be present. No rare, endangered, or unique species have potential to be present. No heritage trees are present; however, one "Significant" tree is present. If the tree is planned for removal, it may require a permit from the County of San Mateo. No further measures are recommended.

Please feel free to contact me with any questions you may have.

Sincerely,

Patricia Valcarcel Wildlife Biologist

Enclosures:

Attachment A - Figures

- Valine

Attachment B - List of Observed Species Attachment C - Study Area Photographs


References

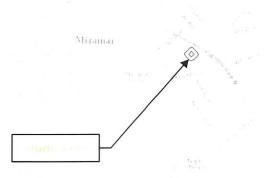
- Bulger, J. B., S. J. Norman, and R. B. Seymour. 2003. Terrestrial activity and conservation of adult California red-legged frogs (*Rana aurora draytonii*) in coastal forests and grasslands. Biological Conservation 110 (2003) 85–95.
- California Department of Fish and Wildlife (CDFW). 2010. List of Vegetation Alliances and Associations. Vegetation Classification and Mapping Program, California Department of Fish and Game. Sacramento, CA. September.
- California Department of Fish and Wildlife (CDFW). 2015. Natural Diversity Database, Wildlife and Habitat Data Analysis Branch. Sacramento.
- County of San Mateo. 2013. Local Coastal Program. https://planning.smcgov.org/documents/local-coastal-program-lcp. Accessed January 2016.
- Fellers, G. 2005. Rana draytonii Baird and Girard, 1852b California red-legged frog. Pages 553-554 in M. Lanoo (ed). Amphibina declines: the conservation status of United States species. University of California Press, Berkeley, California.
- Fellers, G. M. and Kleeman, P. M. 2007. California Red-Legged Frog (Rana draytonii) Movement and Habitat Use: Implications for Conservation. Journal of Herpetology 41(2):276-286.
- Holland, RF. 1986. Preliminary Descriptions of the Terrestrial Natural Communities of California. Prepared for the California Department of Fish and Game, Sacramento, CA.

- Jennings, M. R. and M. P. Hayes. 1994. Amphibian and reptile species of special concern in California. Final report submitted to the California Department of Fish and Game, Inland Fisheries Division, Rancho Cordova, California. Contract No. 8023.
- McGinnis, S. M. 2001. Past and Present Habitats for the San Francisco Garter Snake and California Red-Legged Frog on the Original Cascade Ranch Property, With Additional Comments on Potential Movement Pathways and Suggestions for Critical Habitat Enhancement Measures. Unpublished. January.
- Mitchell, D.E. 2000. Allen's Hummingbird (Selasphorus sasin), The Birds of North America Online (A Poole, Ed.). Ithaca: Cornell Lab of Ornithology; Retrieved from the Birds of North America Online: http://bna.birds.cornell.edu/bna/species/501
- USFWS. 2006. San Francisco Garter Snake (*Thamnophis sirtalis tetrataenia*) 5-Year Review: Summary and Evaluation. Sacramento Fish and Wildlife Office. September.
- U.S. Fish and Wildlife Service (USFWS). 2010. Endangered and Threatened Wildlife and Plants: Revised Designation of Critical Habitat for California Red-legged Frog; Final Rule. Federal Register, Vol. 75, No. 51. 12815-12959.
- U.S. Geological Survey (USGS). 1991. Montara Mountain. 7.5 minute topographic map. Available at: http://www.usgsquads.com/index.php. Accessed December 2015.

Attachment A

Figures





This map may contain data from publicly available sources including, but not limited to, parcel boundaries. These data sources may be inaccurate. They are intended for reference purposes only and do not represent legal boundaries or absolute locations.

Figure 1. Study Area Location Map

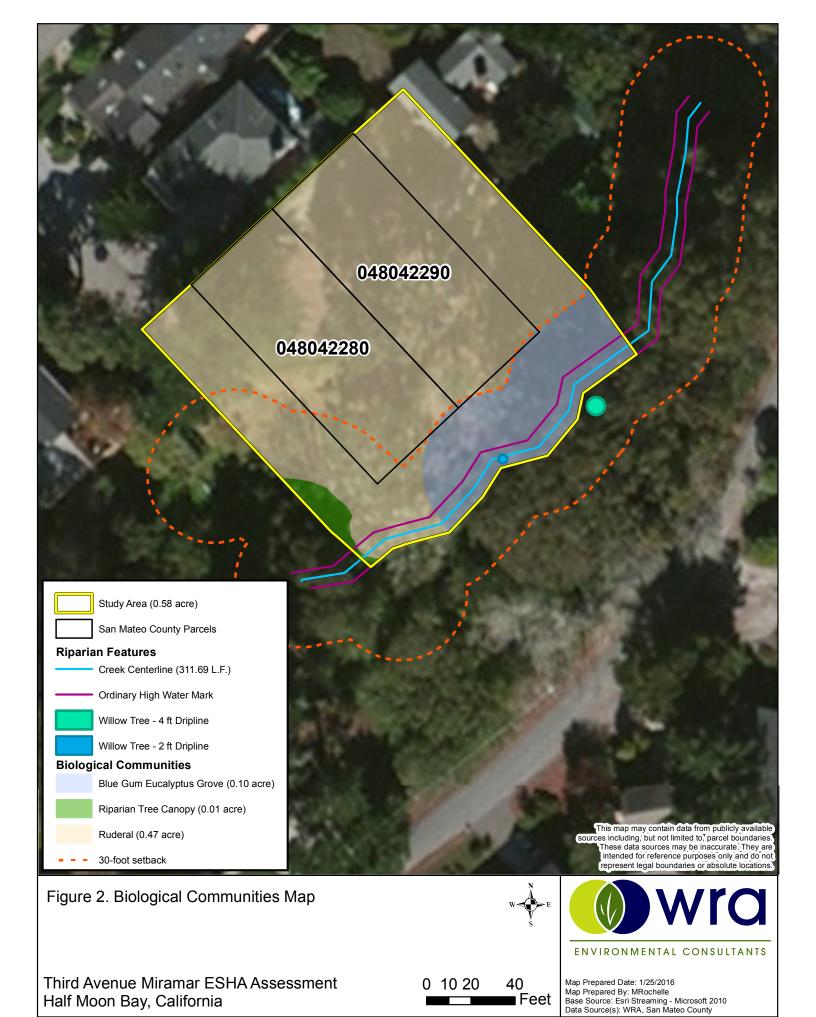


ENVIRONMENTAL CONSULTANTS

Third Ave Miramar ESHA Assessment Half Moon Bay, California

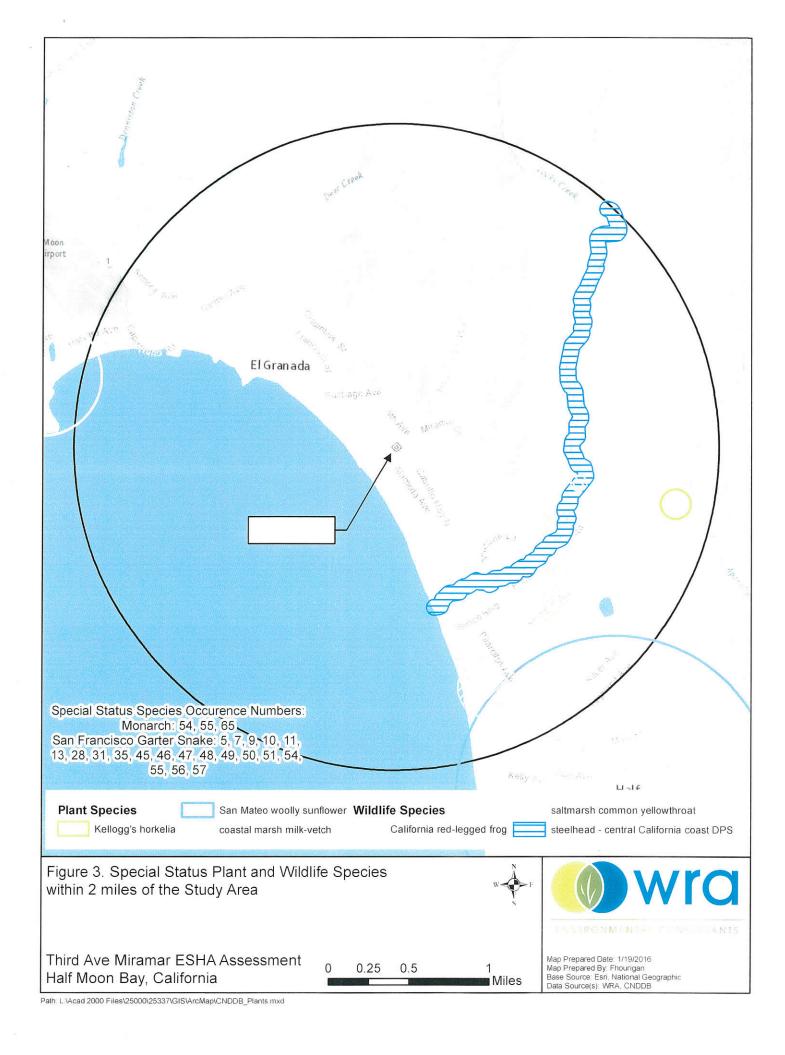
0 875 1,750 3,500 Feet

Map Prepared Date: 1/20/2016 Map Prepared By: Fhourigan Base Source: Esri Streaming - National Geographic Data Source(s): WRA



Path: L:\Acad 2000 Files\25000\25337\GIS\ArcMap\BioComm.mxd

Half Moon Bay, California



Attachment B

List of Observed Species

Attachment B. Plant Species Observed in the Study Area on December 31, 2015.

Family	Scientific Name	Common Name
Adoxaceae	Sambucus racemosa	Red elderberry
Aizoaceae	Carpobrotus chilensis	Sea fig
Apiaceae	Conium maculatum	Poison hemlock
Apiaceae	Daucus carota	Carrot
Araceae	Zantedeschia aethiopica	Callalily
Araliaceae	Hedera helix	English ivy
Asteraceae	Delairea odorata	Cape ivy
Asteraceae	Erigeron canadensis	Canada horseweed
Asteraceae	Eriophyllum staechadifolium	Lizard tail
Betulaceae	Alnus rhombifolia	White alder
Boraginaceae	Echium pininana	Pine echium
Brassicaceae	Nasturtium officinale	Watercress
Brassicaceae	Raphanus sativus	Jointed charlock
Cornaceae	Cornus sericea ssp. sericea	Red osier dogwood
Cucurbitaceae	Marah fabacea	California man-root
Cupressaceae	Hesperocyparis macrocarpa	Monterey cypress
Cupressaceae	Sequoia sempervirens	Coast redwood
Cyperaceae	Cyperus eragrostis	Tall cyperus
Dryopteridaceae	Polystichum munitum	Western sword fern
Fabaceae	Acacia dealbata	Silver wattle
Fabaceae	Acacia melanoxylon	Blackwood acacia
Iridaceae	Chasmanthe floribunda	African cornflag
Myrtaceae	Eucalyptus globulus	Blue gum
Onagraceae	Epilobium ciliatum ssp. ciliatum	Willow herb
Oxalidaceae	Oxalis pes-caprae	Bermuda buttercup
Papaveraceae	Fumaria officinalis	Fumitory
Pinaceae	Pinus radiata	Monterey pine
Poaceae	Bromus diandrus	Ripgut brome
Poaceae	Ehrharta erecta	Upright veldt grass
Polygonaceae	Persicaria hydropiper	Common smartweed
Polygonaceae	Rumex crispus	Curly dock
Polygonaceae	Rumex pulcher	Fiddleleaf dock
Rhamnaceae	Frangula californica	California coffeeberry
Rosaceae	Rubus ursinus	California blackberry
Salicaceae	Salix lasiolepis	Arroyo willow
Scrophulariaceae	Myoporum laetum	Ngaio tree
Scrophulariaceae	Scrophularia californica	California bee plant
Solanaceae	Solanum douglasii	Douglas' nightshade
Tropaeolaceae	Tropaeolum majus	Garden nasturtium
Urticaceae	Urtica dioica	Stinging nettle

Attachment C

Representative Photographs




Photo 1. Photo of upland ruderal areas dominated by weedy grasses and forbs. Photo taken in westerly direction



Photo 2. Photo showing ruderal upland area. Arroyo de en Medio is on the right. Photo taken in easterly direction.



Photo 3. Photo showing arroyo willow scrub along Arroyo de en Medio on the western side of the Study Area. Photo taken in a south west direction.



Photo 4. Photo showing Arroyo de en Medio. The Study Area is on the right. Photo taken in a westerly direction.





GEOTECHNICAL STUDY

VELLA PROPERTY 3RD AVENUE APN 048-042-280 MIRAMAR, CALIFORNIA

RECEIVED

APR 1 5 2015

San Mateo County Planning and Building Department

PUN2015-00152

PREPARED FOR:
FRANK VELLA
758 VASQUEZ DRIVE
HALF MOON BAY, CALIFORNIA 94019

PREPARED BY:
SIGMA PRIME GEOSCIENCES, INC.
111 VASSAR STREET
HALF MOON BAY, CALIFORNIA 94019

APRIL 2010



April 21, 2010

Frank Vella 758 Vasquez Drive Half Moon Bay, CA 94019

Re:

Geotechnical Report: Vella Residence, 3rd Avenue, Miramar, California

APN 048-042-280

Sigma Prime Job No. 10-114

Dear Mr. Vella:

As per your request, we have performed a geotechnical study for your proposed residence at 3rd Avenue in Miramar, California. The accompanying report summarizes the results of our field study, laboratory testing, and engineering analyses, and presents geotechnical recommendations for the planned structure.

Thank you for the opportunity to work with you on this project. If you have any questions concerning our study, please call.

Yours,

Sigma Prime Geosciences, Inc.

Charles M. Kissick, P.E.



GEOTECHNICAL STUDY
VELLA RESIDENCE
3rd AVENUE
APN 048-042-280
MIRAMAR, CALIFORNIA

PREPARED FOR: FRANK VELLA 758 VASQUEZ DRIVE HALF MOON BAY, CA 94019

PREPARED BY:
SIGMA PRIME GEOSCIENCES, INC.
111 VASSAR STREET
HALF MOON BAY, CALIFORNIA 94019

APRIL 21, 2010



TABLE OF CONTENTS

		Page No
1.	INTRODUCTION	1
	1.1 PROJECT DESCRIPTION	1
	1.2 SCOPE OF WORK	1
2.	FINDINGS	2
	2.1 GENERAL	2
	2.2 SITE CONDITIONS	
	2.3 REGIONAL AND LOCAL GEOLOGY	2
	2.4 SITE SUBSURFACE CONDITIONS	2
	2.5 GROUNDWATER	2
	2.6 FAULTS AND SEISMICITY	
	2.7 2007 CBC EARTHQUAKE DESIGN PARAMETERS	
3.	CONCLUSIONS AND RECOMMENDATIONS	4
	3.1 GENERAL	
	3.2 GEOLOGIC HAZARDS	
	3.3 EARTHWORK	
	3.3.1 Clearing & Subgrade Preparation	
	3.3.2 Fills	6
	3.3.3 Compaction	
	3.3.4 Surface Drainage	
	3.4 FOUNDATIONS	
	3.4.1 Lateral Loads	
	3.4.2 Slabs-on-Grade	
	3.5 RETAINING WALLS	
	3.6 CONSTRUCTION OBSERVATION AND TESTING	9
4.	LIMITATIONS	
5.	REFERENCES	11

TABLES

TABLE 1 - HISTORICAL EARTHQUAKES TABLE 2 - SEISMIC PARAMETERS

FIGURES

FIGURE 1 - SITE LOCATION MAP

FIGURE 2 - SITE MAP

APPENDICES

APPENDIX A - FIELD INVESTIGATION APPENDIX B - LABORATORY TESTS



1. INTRODUCTION

We are pleased to present this geotechnical study report for the proposed residence at 3rd Avenue in Miramar, California, at the location shown in Figure 1. The purpose of this investigation was to evaluate the subsurface conditions at the site, and to provide geotechnical design recommendations for the proposed construction.

1.1 PROJECT DESCRIPTION

We understand that you plan to construct a home on 3rd Avenue, in Miramar. The lot is on the west side of Highway 1, about two blocks from the beach. The 2-story structure is expected to be of wood frame construction and have wooden floors constructed over a crawl space. The lot has two level areas with a slope in between, as shown in Figure 2. Therefore, the house would have a lower level on the lower bench. Structural loads are expected to be relatively light as is typical for this type of construction.

1.2 SCOPE OF WORK

In order to complete this project we have performed the following tasks:

- Reviewed published information on the geologic and seismic conditions in the site vicinity;
- Geologic site reconnaissance;
- Subsurface study, including 2 soil borings at the site;
- Engineering analysis and evaluation of the subsurface data to develop geotechnical design criteria; and
- Preparation of this report presenting our recommendations for the proposed structure.



2. FINDINGS

2.1 GENERAL

The site reconnaissance and subsurface study were performed on April 1, 2010. The subsurface study consisted of advancing 2 soil borings with an augur bit. The soil borings were advanced to a depths of 20 feet and 21.5 feet. The approximate locations of the borings, numbered B-1 and B-2, are shown in Figure 2, Site Plan. The boring logs and the results of the laboratory tests on soil samples are attached in Appendix A.

2.2 SITE CONDITIONS

At the time of our study, the site was undeveloped, with homes built on properties to the east and north. The property consists of two level benches with a slope in between the benches. The slope is about 8 feet high and is inclined at about 30%, or about 3.3:1 (H:V). The vegetation consists of wild grasses and large pine trees.

2.3 REGIONAL AND LOCAL GEOLOGY

Based on Pampeyan (1994), the site vicinity is underlain by Holocene younger alluvial fan deposits. This unit is described as a poorly consolidated, fine to coarse grained sand, silt, and gravel.

2.4 SITE SUBSURFACE CONDITIONS

Based on the two soil borings, the subsurface conditions on the upper slope consist of about 5.5 feet of loose sandy clay fill, underlain by alternating layers of medium stiff sandy clay and loose sand. The clay has low plasticity. The soil under the lower bench consists of 11 feet of loose sand, underlain by 9 feet of very stiff sandy clay.

2.5 GROUNDWATER

Free groundwater was encountered at a depth of approximately 15.2 feet in the boring on the upper bench, and 6.4 feet in the boring on the lower bench. Groundwater may be encountered during construction, depending on the foundation system selected, as discussed in Section 3.4 below.



2.6 FAULTS AND SEISMICITY

The site is in an area of high seismicity, with active faults associated with the San Andreas fault system. The closest active fault to the site is the San Gregorio fault, located about 2.5 km to the west. Other faults most likely to produce significant seismic ground motions include the San Andreas, Hayward, Rodgers Creek, and Calaveras faults. Selected historical earthquakes in the area with an estimated magnitude greater than 6-1/4, are presented in Table 1 below.

TABLE 1 HISTORICAL EARTHQUAKES

Date June 10, 1836 June 1838 October 8, 1865 October 21, 1868 April 18, 1906 July 1, 1911 October 17, 1989 (1) Borchardt & Top (2) Toppozada et al		Fault San Andreas San Andreas San Andreas Hayward San Andreas Calaveras San Andreas	Locale San Juan Bautista Peninsula Santa Cruz Mountains Berkeley Hills, San Leandro Golden Gate Diablo Range, East of San Jose Loma Prieta, Santa Cruz Mountains
(3) Petersen (1996)	(1001)		
(4) Toppozada (1984	4)		
(5) USGS (1989)			

2.7 2007 CBC EARTHQUAKE DESIGN PARAMETERS

Based on the 2007 California Building Code (CBC) and our site evaluation, we recommend using Site Class Definition D (stiff soil) for the site. The other pertinent CBC seismic parameters are given in Table 2 below.

Table 2
CBC SEISMIC DESIGN PARAMETERS

Ss	S ₁	Fa	F _v	S _{MS}	S _{M1}	S _{DS}	S _{D1}
1.990	0.932	1.0	1.5	1.990	1.398	1.327	0.932

Because the S_1 value is greater than 0.75, Seismic Design Category E is recommended, per CBC Section 1613.5.6. The values in the table above were obtained from a USGS software program which provides the values based on the latitude and longitude of the site, and the Site Class Definition. The latitude and longitude were 37.4950 and -122.4565, respectively, and were accurately obtained from Google EarthTM. These same values can be obtained directly from maps in the CBC, however the scale of the map makes it impractical to



achieve satisfactory accuracy. The map in the CBC was derived from the same work that led to the USGS software. The remaining parameters were also obtained by the same USGS program.

3. CONCLUSIONS AND RECOMMENDATIONS

3.1 GENERAL

It is our opinion that, from a geotechnical standpoint, the site is suitable for the proposed construction, provided the recommendations presented in this report are followed during design and construction. Detailed recommendations are presented in the following sections of this report.

Because subsurface conditions may vary from those encountered at the location of our borings, and to observe that our recommendations are properly implemented, we recommend that we be retained to 1) Review the project plans for conformance with our report recommendations and 2) Observe and test the earthwork and foundation installation phases of construction.

3.2 GEOLOGIC HAZARDS

We reviewed the potential for geologic hazards to impact the site, considering the geologic setting, and the soils encountered during our investigation. The results of our review are presented below:

- <u>Fault Rupture</u> The site is not located in an Alquist-Priolo special studies area or zone where fault rupture is considered likely (California Division of Mines and Geology, 1974). Therefore, active faults are not believed to exist beneath the site, and the potential for fault rupture to occur at the site is low, in our opinion.
- Ground Shaking The site is located in an active seismic area. Moderate to large earthquakes are probable along several active faults in the greater Bay Area over a 30 to 50 year design life. Strong ground shaking should therefore be expected several times during the design life of the structure, as is typical for sites throughout the Bay Area. The improvements should be designed and constructed in accordance with current earthquake resistance standards.



- <u>Differential Compaction</u> Differential compaction occurs during moderate and large earthquakes when soft or loose, natural or fill soils are densified and settle, often unevenly across a site. Due to the upper 11 feet of loose sand, differential compaction is likely to occur during an earthquake, with about 1 to 2 inches of differential settlement estimated. The likelihood of significant structural damage to the structure from differential compaction is low, however precautions should be made to prevent expensive cosmetic damage.
- <u>Liquefaction</u> Liquefaction occurs when loose, saturated sandy soils lose strength and flow like a liquid during earthquake shaking. Ground settlement often accompanies liquefaction. Soils most susceptible to liquefaction are saturated, loose, silty sands, and uniformly graded sands. Loose sands were found below the water table. Therefore, in our opinion, the likelihood of liquefaction occurring at the site is high. Liquefaction is estimated to result in as much as 2 inches of vertical settlement, based on Idriss and Boulanger (2008). Lateral spreading toward the nearby creek is difficult to quantify. The maximum amount that may be expected adjacent to the creek is about 21 inches (Idriss and Boulanger, 2008). At the house location, this value is likely to be lower. It is our opinion that about 5 to 10 inches of lateral spreading may be possible.
- Slope Stability Based on the geologic map and our site reconnaissance, there are no indications that landslide activity will adversely impact the subject site during the design lifetime. The slope that crosses the site is inclined at about 30%, and is about 8 feet high. This slope is likely to remain stable. The construction of the house will help to stabilize the slope by acting as a buttress. Therefore, the likelihood of a landslide impacting the house is low. Ground movement may be associated with earthquake-induced liquefaction, as discussed above. The precautions that we will recommend to counteract liquefaction induced ground movement will also account for any slope movements.

3.3 EARTHWORK

3.3.1 Clearing & Subgrade Preparation

All deleterious materials, including topsoil, roots, vegetation, designated utility lines, etc., should be cleared from building and driveway areas. The actual stripping depth required will depend on site usage prior to construction, and should be established by the Contractor during construction. Topsoil should be stockpiled separately for later use in landscaping areas.



3.3.2 Fills

Fills are not recommended beneath the base of foundations, unless the foundation is designed for this condition. (See Section 3.4) In landscaping areas, any fills greater than 3 feet in depth should be placed in loose lifts not exceeding 12 inches in height, and compacted to at least 90% of the maximum dry density, as determined by ASTM D1157-78.

3.3.3 Compaction

Scarified surface soils should be moisture conditioned to 3-5 percent above the optimum moisture content and compacted to at least 95 percent of the maximum dry density, as determined by ASTM D1157-78. All trench backfill should also be moisture conditioned to 3-5 percent above the optimum moisture content and compacted to at least 95 percent of the maximum dry density.

3.3.4 Surface Drainage

The finish grades should be designed to drain surface water away from foundations and slab areas to suitable discharge points. Slopes of at least 2 percent within 10 feet of the structures are recommended. Ponding of water should not be allowed adjacent to the structure.

3.4 FOUNDATIONS

We recommend either a reinforced mat foundation or a pier and grade beam foundation. The site may be subject to liquefaction-induced ground deformation. Either foundation type will minimize potential structural damage to the house, if built properly. However, the house may move slightly, resulting in cosmetic damage.

Mat Foundation:

Although a mat slab would rest on fill material, the mat would be designed to bear on fill. Because the house would be built on two levels, the foundation system would consist of two mats. The mats should be tied together structurally to create one rigid unit.

A reinforced slab or mat foundation may be designed for allowable bearing pressures of 2,000 pounds per square foot for dead plus live loads, with a one-third increase allowed for total loads including wind or seismic forces.



We recommend that the mat be underlain by at least 12 inches of non-expansive granular fill that is compacted as per the recommendations in Section 3.3.3 of this report. Where floor wetness would be detrimental, a vapor barrier, such as 10 mil visqueen, should be placed over the gravel. The vapor barrier should be covered with a 2-inch sand buffer to protect it during construction. The sand should be lightly moistened just prior to placing the concrete. The 2 inches of sand should be considered as additional to the 12 inches of granular fill recommended above.

The mat should be reinforced to provide structural continuity and to permit spanning of local irregularities. The mat should be capable of spanning 25 feet, point to point, and should cantilever a minimum of 8 feet. As a guideline to the structural engineer, we anticipate that the mat slab would be a minimum of 12 inches thick, with two layers of #5 reinforcing bars at top and bottom, both ways, spaced at 10 inches on center, or equivalent. The structural engineer may opt to include thicker perimeters. As discussed in Section 3.3.3 above, the subgrade should be compacted prior to the placement of granular fill. Our representative should observe the excavation prior to placing reinforcing steel to see that the subgrade has been properly prepared.

Pier and Grade Beam:

It should be noted that pier holes will penetrate loose sands and is likely to cave in while drilling. If this foundation method is selected, the contractor should expect to case the holes while drilling.

Piers should be drilled and cast-in-place, and be a minimum of 16 inches in diameter. The piers should be a minimum of 18 feet deep, as measured from the bottom of the adjacent grade beam. The actual pier depths should be determined by the structural engineer, based on the criteria given below.

The piers may gain support in skin friction acting along the sides of the piers within the clayey soil. A skin friction of 500 psf between the piers and the soil should be used in design. The uplift capacity of the piers may be based on a skin friction value of 350 pounds per square foot acting below a depth of 2 feet. The skin friction value may be increased by 1/3 for seismic loads and wind loads. Because of the difficulty in cleaning the bottoms of the pier holes, end bearing should be neglected, however the pier holes should be kept as clean as possible.

Drilled piers should have a center-to-center spacing of not less than three pier diameters. The concrete should not be allowed to free-fall more than 5 feet.



3.4.1 Lateral Loads

Mat Foundation:

Resistance to lateral loads may be provided by passive pressure acting against the sides of foundation, neglecting the upper 1 foot of the soil, and by base friction below the foundations. We recommend that an equivalent fluid weight of 300 pcf be used in design to calculate the passive pressure. Although the upper 1 foot of soil should be neglected for passive resistance, the passive pressure should be calculated from the ground surface. We recommend using a base friction coefficient of 0.30, multiplied by the vertical dead load, to calculate the base friction lateral resistance.

Pier and Grade Beam:

Resistance to lateral loads may be provided by passive pressure acting against the piers, neglecting the upper 2 feet of the pier, and acting across 1.5 pier diameters. We recommend that an equivalent fluid pressure of 300 pcf be used in design.

3.4.2 Slabs-on-Grade

We recommend that the slab-on-grade be underlain by at least 4 inches of non-expansive fill, preferably Class 2 base rock. Where floor wetness would be detrimental, a vapor barrier, such as 10-mil visqueen, should be placed over the fill. The vapor barrier should be covered with a 2-inch sand buffer to protect it during construction. The sand should be lightly moistened just prior to placing the concrete. The 2 inches of sand should be considered as additional to the 4-inches of fill recommended above.

3.5 RETAINING WALLS

Retaining walls should be designed to resist lateral earth pressure from the adjoining natural soils and/or backfill. The walls should be founded on drilled piers with the same requirements as those discussed above. We recommend that walls that are restrained from lateral movement be designed to resist an atrest equivalent fluid pressure of 65 pounds per cubic foot (pcf). Retaining walls that are not restrained from lateral movement should be designed to resist an active equivalent fluid pressure of 45 pcf.

To account for seismic loads, we recommend adding a dynamic pressure increment of 18H, where H is the height of the wall. The dynamic load is a rectangular distribution acting halfway up the wall. This value is obtained using a modified Mononobe-Okabe procedure, by first estimating the peak ground



acceleration at the site, based on the average of four published attenuation relationships. The peak ground acceleration at the project site is estimated to be 0.58g. This peak value is reduced by 0.65 (denoted as k_h) because peak accelerations are too short in duration to have an impact. Therefore, k_h = 0.377g. The static coefficient of lateral earth pressure, K_A , equal to 0.271 in this case, is applied. A relationship between k_h and K_A is used to obtain the total lateral earth pressure coefficient, K_{AE-TOT} , due to both the dynamic and the static increments. The static increment is then subtracted to obtain the dynamic increment, K_{AE-DYN} . The dynamic increment, K_{AE-DYN} , is then applied to obtain the dynamic pressure, P_{AE-DYN} , using the equation,

 $P_{AE-DYN}=0.5(gamma)(K_{AE-DYN})(H^2),$

where gamma is the unit weight of soil.

Retaining walls should include a subsurface drainage system behind the walls to prevent any buildup of water pressure from surface water infiltration. drainage system should consist of a 4-inch (Schedule 40 PVC) perforated pipe (perforations placed down) located below the adjacent slab elevation. The pipe should be embedded in a 12-inch width of 1/2-inch crushed rock. The remaining backfill may consist of 1/2-inch crushed rock, extending to within 2 feet of the level of the outside finish grade. A filter fabric should be wrapped around the crushed rock to protect it from infiltration of native soil. The upper 2 feet of backfill should consist of native soil. The subdrain should slope to a free draining outlet. Cleanouts should be provided. Damp proofing of walls should be included in areas where wall moisture would be undesirable. Enkadrain or other drainage fabrics approved by our office may be used for wall drainage as an alternative. If used, the drainage fabric should extend from a depth of 2 feet to the drain pipe at the base of the wall. The 12-inch width of 1/2inch crushed rock and filter fabric should be placed around the drainpipe, as discussed in the earlier section.

3.6 CONSTRUCTION OBSERVATION AND TESTING

The earthwork and foundation phases of construction should be observed and tested by us to 1) Establish that subsurface conditions are compatible with those used in the analysis and design; 2) Observe compliance with the design concepts, specifications and recommendations; and 3) Allow design changes in the event that subsurface conditions differ from those anticipated. The recommendations in this report are based on a limited number of borings. The nature and extent of variation across the site may not become evident until construction. If variations are then exposed, it will be necessary to reevaluate our recommendations.



4. LIMITATIONS

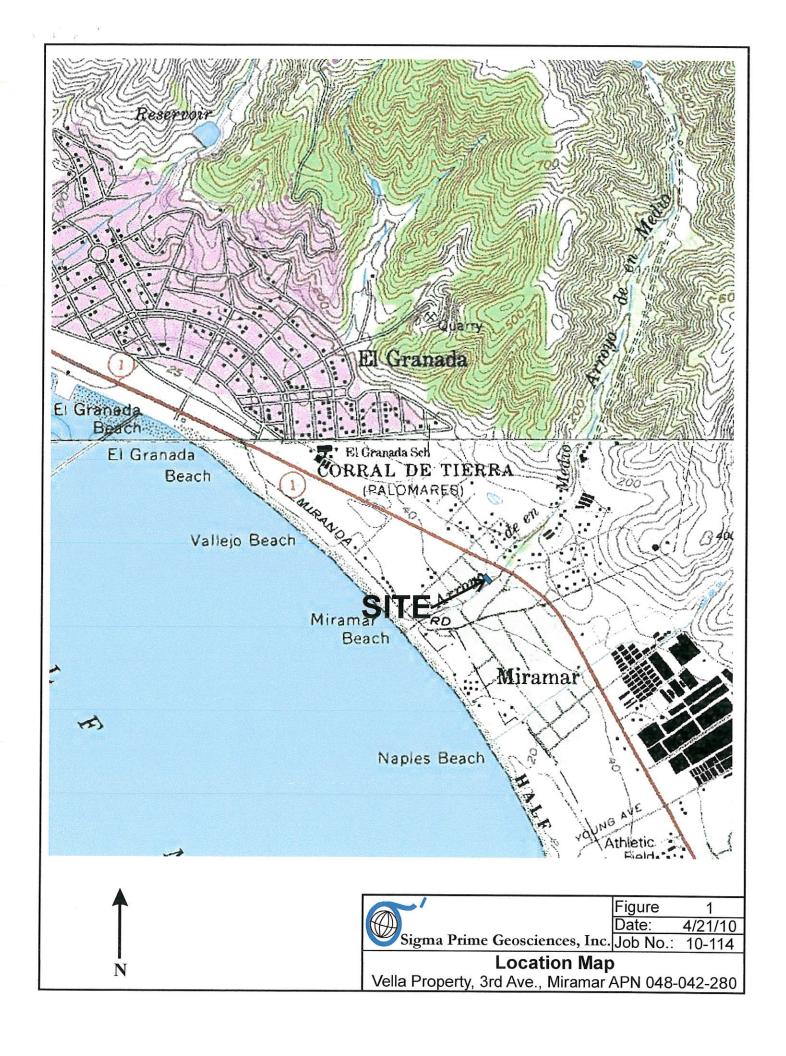
This report has been prepared for the exclusive use of the owner for specific application in developing geotechnical design criteria, for the currently planned residence on 3rd Avenue in Miramar, California (APN 048-042-280). We make no warranty, expressed or implied, except that our services were performed in accordance with geotechnical engineering principles generally accepted at this time and location. The report was prepared to provide engineering opinions and recommendations only. In the event that there are any changes in the nature, design or location of the project, or if any future improvements are planned, the conclusions and recommendations contained in this report should not be considered valid unless 1) The project changes are reviewed by us, and 2) The conclusions and recommendations presented in this report are modified or verified in writing.

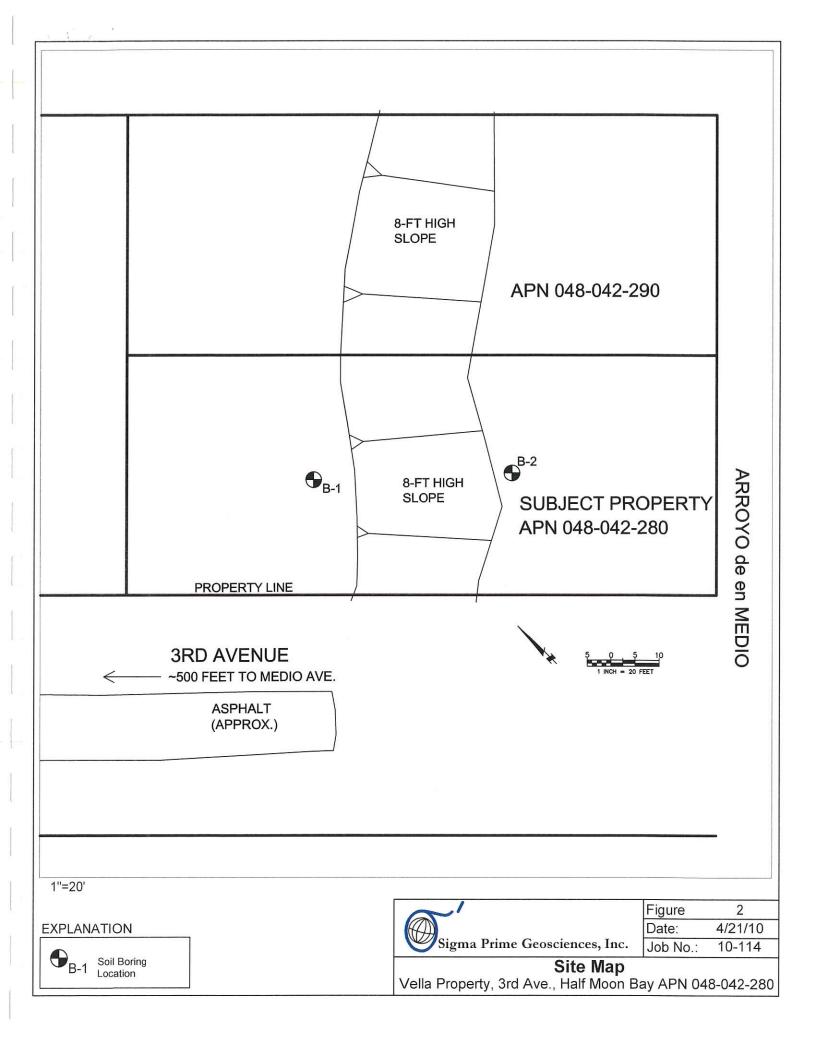
The analyses, conclusions and recommendations contained in this report are based on site conditions as they existed at the time of our investigation; the currently planned improvements; review of previous reports relevant to the site conditions; and laboratory results. In addition, it should be recognized that certain limitations are inherent in the evaluation of subsurface conditions, and that certain conditions may not be detected during an investigation of this type. Changes in the information or data gained from any of these sources could result in changes in our conclusions or recommendations. If such changes do occur, we should be advised so that we can review our report in light of those changes.



5. REFERENCES

- Borchardt, G. and Toppozada, T.R., 1996, Relocation of the "1836 Hayward Fault Earthquake" to the San Andreas Fault, Abstracts, American Geophysical Union Fall Meeting, December, San Francisco.
- California Building Code, 2007. California Code of Regulations. Title 24, Part 2 Volume 2, Effective January 1, 2008.
- Jennings, C.W., 1996, Preliminary Fault and Geologic Map, State of California, California Division of Mines and Geology, Scale 1:750,000.
- International Conference of Building Officials, April, 1997, 1997 Uniform Building Code, Volume 2 Structural Engineering Design Provisions.
- International Conference of Building Officials, February, 1998, Maps of Known Active Fault Near-Source Zones in California and Adjacent Portions of Nevada. (To be used with 1997 Uniform Building Code)
- Pampeyan, Earl H., 1994, Geologic Map of the Montara Mountain and San Mateo 7-1/2' Quadrangles, San Mateo County, California, USGS Miscellaneous Investigations Series Map I-2390, Scale 1:24,000.
- Petersen, M.D., Bryant, W.A., Cramer, C.H., Cao, T., Reichle, M.S., Frankel, A.D., Lienkaemper, J.J., McCrory, P.A., and Schwartz, D.P., 1996, Probabilistic Seismic Hazard Assessment for the State of California, USGS Open File Report 96-706, CDMG Open File Report 96-08, 33p.
- Toppozada, T.R., Real, C.R., and Park, D.L., 1981, Preparation of Isoseismal Maps and Summaries of Reported Effects for pre-1900 California Earthquakes, CDMG Open File Report 81-11 SAC.
- Toppozada, T.R., 1984, History of Earthquake Damage in Santa Clara County and Comparison of 1911 and 1984 Earthquakes.
- United States Geological Survey, 1989, Lessons Learned from the Loma Prieta, California Earthquake of October 17, 1989, Circular 1045.
- United States Geologic Survey, 11/20/2007, Earthquake Ground Motion Parameters, Version 5.0.8.
- Working Group on California Earthquake Probabilities, 1999, Earthquake Probabilities in the San Francisco Bay Region: 2000 to 2030 A Summary of Findings, U.S. Geological Survey Open File Report 99-517, version 1.







APPENDIX A

FIELD INVESTIGATION

The soils encountered during drilling were logged by our representative, and samples were obtained at depths appropriate to the investigation. The samples were taken to our laboratory where they were carefully observed and classified in accordance with the Unified Soil Classification System. The logs of our borings, as well as a summary of the soil classification system, are attached.

Several tests were performed in the field during drilling. The standard penetration resistance was determined by dropping a 140-pound hammer through a 30-inch free fall, and recording the blows required to drive the 2-inch (outside diameter) sampler 18 inches. The standard penetration resistance is the number of blows required to drive the sampler the last 12 inches of the 18-inch drive. The results of these field tests are presented on the boring logs.

The boring logs and related information depict our interpretation of subsurface conditions only at the specific location and time indicated. Subsurface conditions and ground water levels at other locations may differ from conditions at the locations where sampling was conducted. The passage of time may also result in changes in the subsurface conditions.

	Project Name / Boring Location Vella: #2 048-042-280 / Top of Slope						Project Number 10-114				,/	
	ing Method	Hole Size		Soil Footage	Rock F	ootage	Elevation	Datu		Si	igma	Prime Geosciences, Inc.
	Auger	4"	21.5'	21.5'	(56'	assu	med	Boring No.		B-1
			ic Drilling			Logged	C. Kiss			P	age	1 of 1
Type of	Drill Rig Simco	2400	Type of Samp MC, S	ler(s) PT		Hamme	r Weight an 140 lb,	d Fall 30"		Dat	te(s)	4/1/10
Depth (feet)		С	escription			Grap		Blow Count	Samp No.	le Sample Type		Comments
5—	0'-5.5': <u>Sal</u> moist; coa	ndy Clay rse sand	<u>(FILL)</u> : dar	k brown; so	ft;		CL	2 3 3	1	MC	_ [<u>_ab, Sample #1:</u> Moisture%=15.3% Dry Density=92.3 pcf _L=32, PL=19, PI=13
- - - 10—	5.5'-10.5' loose; mo	: <u>Sand (</u> P	NATIVE): ye to medium (ellowish brov grained.	vn; .		SP	2 2	2	SPT	-	
-	10.5'-13': moist; coa		<u>nd</u> : dark bro d.	own; loose;			SM	3 3	3	SPT	- -	
15—	13'-20': <u>C</u> loose; mo		a <u>nd</u> : modera	ate brown;	-	_		3 4	4	SPT		✓ Groundwater @ 15.2'
20 -							SC	5				<u>Lab, Sample #4:</u> % Passing #200: 32.2
20 -	Medium d	ense.						6 8 9	5	SPT		ottom of Hole @ 21.5' roundwater @ 15.2'.

	Project Name / Boring Location Vella #2 048-042-290 / Bottom of Slope						Project Number 10-114					
-	ing Method	Hole Size		Soil Footage		ootage	Elevation	Datu		S S	igma	Prime Geosciences, Inc.
				C)	49'	assu	med	Boring	No.	B-2	
Drilling	Drilling Company Cenozoic Drilling				_ogged	_{By:} C. Kiss	ick		Page		1 of 1	
Type o	Type of Drill Rig Simco 2400 Type of Sampler(s) MC, SPT				Hamme	r Weight ar 140 lb,	id Fall		Date(s)		4/1/10	
Depth (feet)		D	escription	Rumaidisku esta majasasan	AND THE PERSON NAMED IN	Grap	hic Class	Plow	Samp No.	le Sample Type		Comments
5— - -	0'-11': <u>San</u> coarse sar Loose.	d: tan; m	nedium den	se; moist;	- -		SP	10 11 13 6 6 6 3	2	MC	١	.ab, Sample #1: Moisture%=6.2% Dry Density=109.4 pcf ☐ Groundwater
15	11'-20': <u>Cl</u> medium d	ayey <u>Sa</u> ense; m	<u>nd</u> : modera	te brown;	-		SC	5 8 10	4	SPT		ole caved; terminated
_	Bottom of Groundwa	Hole @ iter @ 6.	20' 4'.		_						_	

r r	UNIFIED SOIL CLASSIFICATION (ASTM D-2487-85)									
MATERIAL TYPES	CRITER	RIA FOR ASSIGNING SOI	L GROUP NAMES	GROUP SYMBOL	SOIL GROUP NAMES & LEG	END				
S.	GRAVELS	CLEAN GRAVELS	Cu > 4 AND 1 < Cc < 3	GW	WELL-GRADED GRAVEL					
SOILS	> 50% OF COARSE FRACTION RETAINED ON NO. 4 SIEVE	< 5% FINES	Cu < 4 AND/OR 1 > Cc > 3	GP	POORLY-GRADED GRAVEL					
INED SC TAINED SIEVE		GRAVELS WITH FINES	FINES CLASSIFY AS ML OR CL	GM	SILTY GRAVEL					
▼	01111011101212	> 12% FINES	FINES CLASSIFY AS CL OR CH	GC	CLAYEY GRAVEL					
% GR.	SANDS	CLEAN SANDS	Cu > 6 AND 1 < Cc < 3	sw	WELL-GRADED SAND					
% 88	> 50% OF COARSE FRACTION RETAINED ON NO. 4 SIEVE	< 5% FINES	Cu < 6 AND/OR 1 > Cc > 3	SP	POORLY-GRADED SAND					
COAF		SANDS WITH FINES	FINES CLASSIFY AS ML OR CL	SM	SILTY SAND					
Ö	0,,,,0,,,0,,,	> 12% FINES	FINES CLASSIFY AS CL OR CH	sc	CLAYEY SAND					
ILS.	SILTS AND CLAYS	INORGANIC	PI > 7 AND PLOTS > "A" LINE	CL	LOW-PLASTICITY CLAY					
ED SOII SSING SIEVE	LIQUID LIMIT < 50		PI > 4 AND PLOTS < "A" LINE	ML	LOW-PLASTICITY SILT					
PASS 20 SIE	EIQOID EIMIT 4 30	ORGANIC	LL (oven dried)/LL (not dried)<0.75	OL	ORGANIC CLAY OR SILT					
8° ≤	SILTS AND CLAYS	INORGANIC	PI PLOTS > "A" LINE	СН	HIGH-PLASTICITY CLAY					
약요 의	LIQUID LIMIT > 50		PI PLOTS < "A" LINE	МН	HIGH-PLASTICITY SILT					
H A	LIQUID LIMIT > 50	ORGANIC	LL (oven dried)/LL (not dried)<0.75	ОН	ORGANIC CLAY OR SILT					
HIGHLY	ORGANIC SOILS	PRIMARILY ORGANIC MAT	FER, DARK COLOR, ORGANIC ODOR	PT	PEAT	* *				





ST PUSHED SHELBY TUBE

STANDARD PENETRATION

MODIFIED CALIFORNIA

PITCHER SAMPLE

ROCK CORE

ADDITIONAL TESTS

CA - CHEMICAL ANALYSIS

CN - CONSOLIDATION

CP - COMPACTION

DS - DIRECT SHEAR

PM - PERMEABILITY

PP - POCKET PENETROMETER

Cor. - CORROSIVITY

SA - GRAIN SIZE ANALYSIS

(20%) - (PERCENT PASSING #200 SIEVE

SW - SWELL TEST

TC - CYCLIC TRIAXIAL

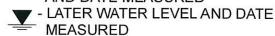
TU - CONSOLIDATED UNDRAINED TRIAXIAL

TV - TORVANE SHEAR

UC - UNCONFINED COMPRESSION

WA - WASH ANALYSIS

7 - WATER LEVEL AT TIME OF DRILLING AND DATE MEASURED



PLASTICITY CHART 60 PLASTICITY INDEX CH 50 40 CL 30 OH or MH 20 OL or ML 40 50 60 70 80 90 100 110 120 LIQUID LIMIT (%)

LEGEND TO SOIL DESCRIPTIONS





APPENDIX B

LABORATORY TESTS

Samples from the subsurface study were selected for tests to establish some of the physical and engineering properties of the soils. The tests performed are briefly described below.

The natural moisture content and dry density were determined in accordance with ASTM D 2216 on selected samples recovered from the borings. This test determines the moisture content and density, representative of field conditions, at the time the samples were collected. The results are presented on the boring logs, at the appropriate sample depth.

The plasticity of selected clayey soil samples was determined on two soil samples in accordance with ASTM D 422. These results are presented on the boring logs, at the appropriate sample depth.

The percentage of fines in one sample was determined in accordance with ASTM D 1140. The results are presented on the boring log, at the appropriate sample depth.

ATTACHMENT D of the Re-Cir. IS/MND

Northwest Information Center

Sonoma State University 150 Professional Center Drive, Suite E Rohnert Park, California 94928-3609 Tel: 707.588.8455 nwic@sonoma.edu

http://www.sonoma.edu/nwic



May 3, 2016 File No.: 15-1610

Dennis Aguirre, Project Planner San Mateo County Planning and Building Division 455 County Center Redwood City, CA 94063

re: County File Number: 2015-00152 / Third Avenue; APN: 048-042-280 / Edward C. Love, Architect

Dear Mr. Aguirre,

Records at this office were reviewed to determine if this project could adversely affect cultural resources.

Please note that use of the term cultural resources includes both archaeological sites and historical buildings and/or structures.

The review for possible historic-era building/structures, however, was limited to references currently in our office and should not be considered comprehensive.

HUMBOLDT

MENDOCINO

MONTEREY

SAN BENITO

LAKE

MARIN

NAPA

SAN FRANCISCO

SAN MATEO

SANTA CLATA

SANTA CRUZ

SOLANO

SONOMA

Previous Studies:

XX Study #003082 (Dietz 1970), covering approximately 100% of the proposed project area, identified no cultural resources (see recommendation below).

Archaeological and Native American Resources Recommendations:

- XX Due to the passage of time since the previous survey (Dietz 1970) and the changes in archaeological theory and method since that time, we recommend a qualified archaeologist conduct further archival and field study for the entire project area to identify archaeological resources.
- XX We recommend you contact the local Native American tribes regarding traditional, cultural, and religious heritage values. For a complete listing of tribes in the vicinity of the project, please contact the Native American Heritage Commission at 916/373-3710.

Built Environment Recommendations:

XX Since the Office of Historic Preservation has determined that any building or structure 45 years or older may be of historical value, if the project area contains such properties, it is recommended that prior to commencement of project activities, a qualified professional familiar with the architecture and history of San Mateo County conduct a formal CEQA evaluation.

Due to processing delays and other factors, not all of the historical resource reports and resource records that have been submitted to the Office of Historic Preservation are available via this records search. Additional information may be available through the federal, state, and local agencies that produced or paid for historical resource management work in the search area. Additionally, Native American tribes have historical resource information not in the California Historical Resources Information System (CHRIS) Inventory, and you should contact the California Native American Heritage Commission for information on local/regional tribal contacts.

The California Office of Historic Preservation (OHP) contracts with the California Historical Resources Information System's (CHRIS) regional Information Centers (ICs) to maintain information in the CHRIS inventory and make it available to local, state, and federal agencies, cultural resource professionals, Native American tribes, researchers, and the public. Recommendations made by IC coordinators or their staff regarding the interpretation and application of this information are advisory only. Such recommendations do not necessarily represent the evaluation or opinion of the State Historic Preservation Officer in carrying out the OHP's regulatory authority under federal and state law.

For your reference, a list of qualified professionals in California that meet the Secretary of the Interior's Standards can be found at http://www.chrisinfo.org. If archaeological resources are encountered during the project, work in the immediate vicinity of the finds should be halted until a qualified archaeologist has evaluated the situation. If you have any questions please give us a call (707) 588-8455.

Sincerely

Scott McGaughey NWIC Researcher

cc: Edward C. Love 720 Mill Street

Half Moon Bay, CA 94019

EECAP DEVELOPMENT CHECKLIST

100			Compliance					
	Measure	Description & Performance Criteria	Complies	Does Not Comply	N/A	See Discussion		
1.1	Energy Upgrade California	Participate in an energy retrofit rebate program, to achieve a minimum of 30% energy savings.			X			
1.2	Residential Energy Efficiency Financing	Participate in a residential energy efficiency financing program, to achieve 30% energy savings.			X			
1.3	Low-Income Weatherization	Complete weatherization, to achieve average energy savings of 25%.			X			
1.4	Tree Planting	Tree plantings to shade new or existing homes.	X		E	X		
1.5	Propane Switch	Switch from propane heater to more energy-efficient options, such as Energy Star furnaces or electric air-source pumps.			X			
2.1	Commercial and Industrial Efficiency	Complete energy efficiency upgrades through third-party programs.			X			
2.2	Commercial Financing	Participate in commercial energy efficiency financing programs, to achieve a minimum of 30% energy savings.			X	,		
2.3	Institutional Energy Efficiency	Complete energy efficiency retrofits at large institutional facilities.			X			
3.1	Green Building Ordinance	Comply with the Green Building Ordinance and achieve CALGreen Tier 1 energy efficiency standards, for all construction projects subject to the Green Building Ordinance.	X					

		Compliance					
Measure	Description & Performance Criteria	Complies	Does Not Comply	N/A	See Discussion		
Green Building Incentives	Comply with the Green Building Ordinance and achieve CALGreen Tier 1 energy efficiency standards, regardless of applicability of the Green Building Ordinance.	X					
Urban Heat Island	Install shading, "cool" surfaces design, and/or open-grid paving to reduce hardscape through strategies such as interlocking concrete pavement, stones, or blocks.	X	-				
Regional Energy Efficiency Efforts	Procure and install energy-efficient equipment, through programs such as bulk-purchasing, to achieve a minimum of 8% energy savings.			X			
Solar PV Incentives	Install a solar photovoltaic system, using private resources and/or local or state incentives, including County incentives, and state rebates through the California Solar Initiative.				X		
Solar Water Heater Incentives	Install solar water heaters, using private resources and/or local or state incentives, including County incentives and state rebates through the California Solar Initiative.				X		
Pre-Wired Solar Homes	Pre-wire and pre-plumb for solar thermal or PV systems.	X					
Pilot Solar Program	Install a solar photovoltaic system through a development project program.				X		
Renewable Financing	Install a solar photovoltaic system or solar water heater using financing programs such as power purchase agreements or Property Assessed Clean Energy.				X		
	Green Building Incentives Urban Heat Island Regional Energy Efficiency Efforts Solar PV Incentives Solar Water Heater Incentives Pre-Wired Solar Homes Pilot Solar Program Renewable	Green Building Incentives Comply with the Green Building Ordinance and achieve CALGreen Tier 1 energy efficiency standards, regardless of applicability of the Green Building Ordinance. Install shading, "cool" surfaces design, and/or open-grid paving to reduce hardscape through strategies such as interlocking concrete pavement, stones, or blocks. Regional Procure and install energy-efficient equipment, through programs such as bulk-purchasing, to achieve a minimum of 8% energy savings. Install a solar photovoltaic system, using private resources and/or local or state incentives, including County incentives, and state rebates through the California Solar Initiative. Solar Water Heater Incentives Pre-Wired Solar Homes Pre-wire and pre-plumb for solar thermal or PV systems. Pilot Solar Program Pre-wire and pre-plumb for solar thermal or PV systems. Install a solar photovoltaic system through a development project program. Install a solar photovoltaic system or solar water heater using financing programs such as power purchase agreements or Property	Green Building Incentives Comply with the Green Building Ordinance and achieve CALGreen Tier 1 energy efficiency standards, regardless of applicability of the Green Building Ordinance. Install shading, "cool" surfaces design, and/or open-grid paving to reduce hardscape through strategies such as interlocking concrete pavement, stones, or blocks. Regional Procure and install energy-efficient equipment, through programs such as bulk-purchasing, to achieve a minimum of 8% energy savings. Install a solar photovoltaic system, using private resources and/or local or state incentives, including County incentives, and state rebates through the California Solar Initiative. Solar Water Heater Incentives through the California Solar Initiative. Pre-Wired Solar Pre-wire and pre-plumb for solar thermal or PV systems. Pilot Solar Program Pre-wire and pre-plumb for solar thermal or PV systems. Install a solar photovoltaic system through a development project program. Install a solar photovoltaic system or solar water heater using financing programs such as power purchase agreements or Property	Green Building Incentives Comply with the Green Building Ordinance and achieve CALGreen Tier 1 energy efficiency standards, regardless of applicability of the Green Building Ordinance. Install shading, "cool" surfaces design, and/or open-grid paving to reduce hardscape through strategies such as interlocking concrete pavement, stones, or blocks. Regional Procure and install energy-efficient equipment, through programs such as bulk-purchasing, to achieve a minimum of 8% energy savings. Install a solar photovoltaic system, using private resources and/or local or state incentives, including County incentives and state rebates through the California Solar Initiative. Install solar water heaters, using private resources and/or local or state incentives, including County incentives and state rebates through the California Solar Initiative. Pre-Wired Solar Pre-wire and pre-plumb for solar thermal or PV systems. Pilot Solar Program Pre-wire and pre-plumb for solar thermal or PV systems. Pilot Solar Program Install a solar photovoltaic system through a development project program. Install a solar photovoltaic system or solar water heater using financing programs such as power purchase agreements or Property	Green Building Incentives Comply with the Green Building Ordinance and achieve CALGreen Tier 1 energy efficiency standards, regardless of applicability of the Green Building Ordinance. Install shading, "cool" surfaces design, and/or open-grid paving to reduce hardscape through strategies such as interlocking concrete pavement, stones, or blocks. Regional Procure and install energy-efficient equipment, through programs such as bulk-purchasing, to achieve a minimum of 8% energy savings. Install a solar photovoltaic system, using private resources and/or local or state incentives, and state rebates through the California Solar Initiative. Install solar water heaters, using private resources and/or local or state incentives after ebates through the California Solar Initiative. Pre-Wired Solar Pre-wire and pre-plumb for solar thermal or PV systems. Pilot Solar Program Program. Install a solar photovoltaic system through a development project program. Install a solar photovoltaic system or solar water heater using financing programs such as power purchase agreements or Property		

			Compliance					
	Measure	Description & Performance Criteria	Complies	Does Not Comply	N/A	See Discussion		
4.7	Incentivize Wind Energy	Install small distributed generation wind power systems on existing development.			X			
4.9	Emissions Offset Programs	Participate in an energy offset program to purchase electricity generated from renewable sources off site.			X			
5.1	General Plan and Zoning Updates	Provide transit-oriented, mixed-use developments.			X			
5.3	Pedestrian Design	Incorporate pedestrian design elements to enhance walkability and connectivity, while balancing impacts on vehicle congestion.			X			
6.1	Neighborhood Retail	Provide neighborhood retail, daily service and commercial amenities in residential communities.			X			
6.2	Traffic Calming in New Construction	Incorporate appropriate traffic- calming features, such as marked crosswalks, countdown signal timers, planter strips with street trees, and curb extensions.			X			
6.4	Expand Transit	Enhance bus and safety shelter amenities to support public transit ridership.			X			
7.1	Parking Ordinance	Provide staggered parking demand, reduced parking, or parking based on demand levels that is lower than required in the code, if supported by parking study findings or proximity to mixed-use and public transit services.			X			
7.3	Unbundled Parking	Price parking separately from rentals or leases, using strategies such as metered parking or parking permits.			X			
					1			
						F-		

			Compliance					
	Measure	Description & Performance Criteria	Complies	Does Not Comply	N/A	See Discussion		
8.1	Employee Commute	Provide a Commute Trip Reduction program to discourage single-occupancy vehicle trips and encourage other modes of alternative transportation.			X			
8.2	Workplace Parking	Implement workplace parking pricing programs.			X			
8.3	Employer Transit Subsidies	Provide transit subsidies or transit passes to employees.			X			
8.4	Work Shuttles	Expand worker shuttle programs.			X	the same		
10.1	Low Carbon Fuel Infrastructure	Install electric vehicle charging stations or provide neighborhood electric vehicle networks.			X			
13.1	Use of Recycled Materials	Incorporate a minimum of 15% recycled materials into construction.	X					
13.2	Zero Waste	Provide trash, recycling, and composting collection enclosures.			X			
14.1	Smart Water Meters	Install smart water meters.			X			
14.2	Water Reuse	Use grey, rain, and recycled water for landscaping or agricultural purposes.			/	X		
15.1	Construction Idling	Construction equipment for new development to comply with best management practices from Bay Area Air Quality Management District guidance.			X			
15.2	Electrification in New Homes	Provide outdoor electrical outlets for charging outdoor household equipment.	X					
5								

Discussion (please list policy #)

1.4 EXISTING TREES TO BE MAINTAINED

4.1 TO SHADE NEW HOUSE

4.2 OWNER MAY CHOOSE TO INSTALL

4.4 SOLAR PANELS AT & LATER DATE

4.5

14.2 SURFACE RUN-OFF IS DIRECTED
TO DEY WELLS WHICH RE-CHARGE
THE AQUIFER.

of the Re-Cir.

IS/MND

From: Charlie Kissick <sigmaprm@pacbell.net>

Sent: Tuesday, May 03, 2016 11:56 AM

To: Dennis Aguirre

Subject: RE: PLN2015-00152Miramar **Attachments:** Rational Method - Runoff.pdf

Hello Dennis,

Abbie asked me to make an estimate of the effect of a dam failure during a 100-year storm.

I estimate the volume of the reservoir to be 2 acre-feet. I estimate the area of the watershed to be about 800 acres. At first glance, the volume of the reservoir appears to be negligible, compared to the size of the watershed. To get the most accurate estimate of the impact of a dam failure, a computer model would have to be used. We do not perform such analyses, however I made a rough estimate of the impact, using the Rational Method.

To get a rough estimate, I added the equivalent area that the 2 acre-foot reservoir would be if it were spread out to become 0.81 inches deep, per the hourly rainfall intensity of a 100-year storm. Therefore, the 800 acre watershed becomes the equivalent of 829 acres. This increase in area results in an increase in runoff from 194.4 ft^3/sec to 201.4 ft^3/sec, or an increase of 3.6%.

This, to me, does represent a negligible impact. It should be noted that the peak flow during a 100-year storm is not likely to coincide with the peak flow resulting from a dam break. Therefore, the 3.6% increase is likely to flow at a time when the flow rate is less than the maximum flow rate during the design storm. The potential impact on the life and safety of people downstream is negligible.

See my calculations, attached. And keep in mind this is a rough estimate.

Charles Kissick Sigma Prime Geosciences, Inc. 332 Princeton Avenue Half Moon Bay, CA 94019 650-728-3590

From: Dennis Aguirre

Sent: Tuesday, May 3, 2016 10:10 AM

To: Ab Goldstein

Subject: PLN2015-00152Miramar

Hi Abbie,

Attaching your report and WRA's. Their comment is at the bottom of page 3. The question in the Initial Study is as follows: Would the project expose people or structures to a significant risk of loss, injury or death involving flooding, including flooding as a result of the failure of a levee or dam? Hope you can help me here.

Thanks, Dennis

Rational Method / Flow Estimate

Job: Vella

No.: 10-114
Date <u>5/3/2016</u>
by: <u>CMK</u>
Rational Method to Estimate Storm Runoff (page 20-13)
Q _p =CIA _d Reference: Civil Engineering Reference Manual
Area, A _d (acres): 800
C (Appendix 20.A): 0.3
Storm Fraguency 100 years
Storm Frequency: <u>100</u> years Time of Concentration, t _c t _{c=} L _o /vel
L_o : 12000 feet, longest flow distance in watershed
elev change: 1100
Slope: 9.2 percent
vel.: 0.7 ft/sec (from Fig 20.4, page 20-4)
t _c : 17142.9 seconds
285.7 minutes
therefore, I= 0.81 in/hr
$Q_p = 194.4000$ ft ³ /sec = 87025.10 gal/min
Add Reservoir's equivalent area, at 2 acre-feet converted to 0.81 inches
Area, A _d (acres): 829
C (Appendix 20.A): 0.3
Storm Frequency: 100 years
Time of Concentration, t _c t _{c=} L _o /vel
L _o : 12000 feet, longest flow distance in watershed
elev change: 1100
Slope: 9.2 percent vel.: 0.7 ft/sec (from Fig 20.4, page 20-4)
1000 (nom 1 ig 201 i) page 20 i)
t _c : 17142.9 seconds
t _c : 17142.9 seconds 285.7 minutes
285.7 minutes
therefore, I= 0.81 in/hr
therefore, I= $\boxed{0.81}$ in/hr $Q_p = \boxed{201.4470}$ ft ³ /sec = $\boxed{90179.76}$ gal/min

TO: DEHMIC

ATTACHMENT G
of the Re-Cir. IS/MND

ARCHAEOLOGICAL RESOURCES STUDY OF APNS 048-042-280 AND -290, THIRD AVENUE SOUTH, CITY OF HALF MOON BAY, SAN MATEO COUNTY, CALIFORNIA

Prepared for
Stephen Semprevivo
Revised August 2016



ARCHAEOLOGICAL RESOURCES STUDY OF APNS 048-042-280 AND -290, THIRD AVENUE SOUTH, CITY OF HALF MOON BAY, SAN MATEO COUNTY, CALIFORNIA

Prepared for

Stephen Semprevivo 1861 Bel Air Road Los Angeles, CA 90077

Prepared by

Robert Watson, B.A., and Michael Newland, M.A., RPA
Anthropological Studies Center
Sonoma State University
1801 East Cotati Avenue, Building 29
Rohnert Park, California 94928

phone: (707) 664-2381 fax: (707) 664-4155 www.sonoma.edu/asc e-mail: asc@sonoma.edu

> revised August 2016 NT235 ASC1537

This project was completed under the supervision of Dr. Adrian Praetzellis (Registered Professional Archaeologist), Director, Anthropological Studies Center.

CONFIDENTIAL

This report contains confidential cultural resource location information; distribution should be restricted to those with a need to know. Cultural resources are nonrenewable, and their cultural, scientific, and aesthetic values can be significantly reduced by disturbance. To deter vandalism, artifact collection, and other activities that can damage cultural resources, their locations should be kept confidential. The legal authority to restrict cultural resource information is in the National Historic Preservation Act of 1966, Section 304; the Archaeological Resource Protection Act of 1979, Section 9(a); and California Government Code 6254.10.

CONTENTS

INTRODUCTION AND SUMMARY	1
REGULATORY CONTEXT	1
PROJECT AREA AND STUDY AREA	2
Geological and Ecological Setting	
RECORDS SEARCH AND LITERATURE REVIEW	4
Methods	
Resultsof Records Search	
Recorded Cultural Resources in the Project Area	
Recorded Cultural Resources in the Study Area	6
Recorded Cultural-Resource Studies in the Project Area	6
Recorded Cultural-Resource Studies in the Study Area	6
Resultsof Literature Review	8
Ethnographic Overview	8
Prehistoric Overview	8
Historic-era Overview	9
Portola Expedition	9
Early Euro-American Settlement	
Agency and Tribal Communication	
Sensitivity for Buried Archaeological Resources	10
Potential for Archaeological Resources	10
PEDESTRIAN ARCHAEOLOGICAL SURVEY	
Methods	11
Results of Pedestrian Survey	11
AUGER TESTING	14
Methods	
Results of Auger Testing	
CONCLUSIONS	
ENCOUNTERING UNRECORDED ARCHAEOLOGICAL Resources	
Encountering Human Remains	
REFERENCES CITED	
ADPEADINGED CITED	18
Figures	
	_
Figure 1. Location of the Project Area and Study Area	
Figure 3. Cleaned creek bank cut showing bedded sand and gravel	13
Figure 4. Location of auger-testing units, trench, and cleared natural cut	15

T	CI	bl	05

Table 1.	Recorded cultural resources in the Study Area	6
Table 2.	Recorded cultural-resource studies in the Study Area	6

Appendixes

NAHC/Organization Correspondence

INTRODUCTION AND SUMMARY

The Anthropological Studies Center (ASC) of Sonoma State University conducted an archaeological-resources study of two adjacent 6150-square-foot (0.14-acre) parcels on 3rd Avenue South, in the community of Miramar, City of Half Moon Bay, San Mateo County at the request of Stephen Semprevivo, owner of the properties. It was completed as part of the environmental review documentation required by the County of San Mateo Planning and Building Department pursuant to the California Environmental Quality Act of 1970 (CEQA), including the recent amendments to it by Assembly Bill 52. The proposed project includes the construction of two single-family houses on the property.

The archaeological-resources study comprised five main parts: a records and literature search at the Northwest Information Center (NWIC) of the California Historical Resources Information System (CHRIS), administered by the California Office of Historic Preservation (CA-OHP); a further literature review of publications, files, and maps at ASC and online for ethnographic, historic-era, and prehistoric resources and background information; communication with the Native American Heritage Commission (NAHC) to request a review of the Sacred Lands File and contact information for the appropriate Tribal communities, who ASC then contacted regarding the project; a pedestrian archaeological survey of the parcel; and a program of auger testing for subsurface deposits. Based on the results of this study, this report concludes with an assessment of the potential for surficial and buried archaeological resources in the project area.

ASC Staff Archaeologist Michael Newland conducted the records and literature search at the NWIC on 22 June 2016, supplemented by further literature review at ASC and online. Michael Newland handled the NAHC contacts and, with ASC Project Coordinator Robert Watson, carried out the pedestrian archaeological field survey of the parcels on 27 June 2016.

The records search found no previously recorded cultural resources on the parcel. The pedestrian archaeological survey and the auger-testing program identified no archaeological resources on the property.

REGULATORY CONTEXT

The California Environmental Quality Act (CEQA) regulates discretionary projects proposed to be carried out or approved by public agencies of the state of California or political subdivisions of the state, whether directly undertaken by the agency, undertaken by a person supported, in whole or in part, by the agency; or involving the issuance of a lease, permit, license, certificate, or other entitlement for use by the agency, which may directly or indirectly cause a physical change in the environment (California Public Resources Code (PRC), Division 13, §21063, §21065, and §21080). A project "that may cause a substantial adverse change in the significance of an historical resource" is considered one

that "may have a significant effect on the environment" (California Code of Regulations [CCR] Title 14, Chapter 3, §15064.5[b]).

A historical resource under CEQA (also called a cultural resource [14 CCR Appendix A]) is "any object, building, structure, site, area, place, record, or manuscript which a lead agency determines to be historically significant or significant in the architectural, engineering, scientific, economic, agricultural, educational, social, political, military, or cultural annals of California . . . Generally, a resource shall be considered by the lead agency to be 'historically significant' if the resource meets the criteria for listing on the California Register of Historical Resources [CRHR]" (CCR §15065.5[a][3]). The eligibility criteria for listing cultural resources, both archaeological and historical, in the CRHR are defined in CRHR publications (CA-OHP 1998) and in the CEQA guidelines (CCR §15064.5).

Any resource that is eligible for listing in the California Register must be given consideration under the CEQA process (PRC §21084.1; CCR §15064.5; CCR §15021); adverse effects to cultural resources eligible for listing on the CRHR must be avoided or the effect must be mitigated (CCR §15021).

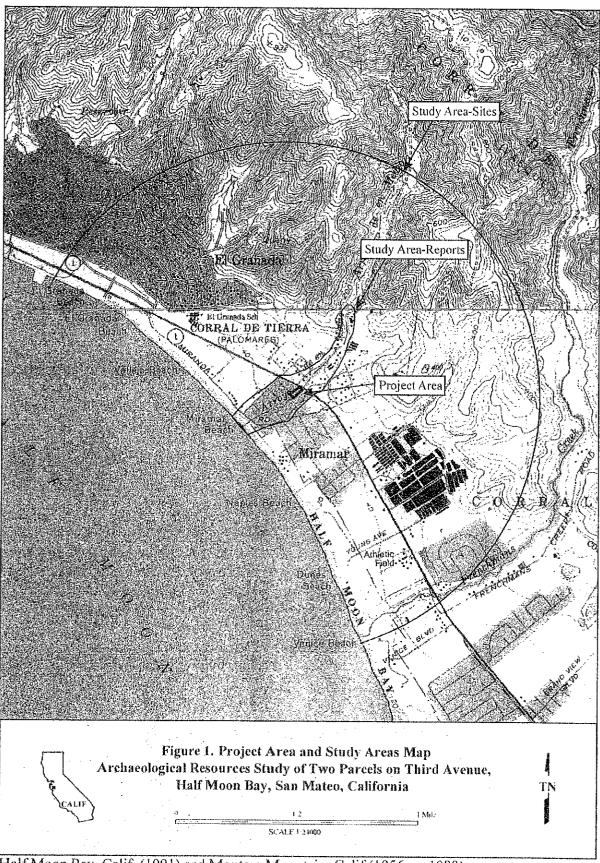
The first step in satisfying these regulations is to ascertain whether any historical resource might be affected by the activity. The present archaeological resources study is intended to facilitate compliance with this requirement by identifying any previously recorded or currently observable archaeological resources that might be affected, and by assessing the likelihood of encountering currently unknown resources in the course of the activity.

PROJECT AREA AND STUDY AREA

The Project Area (Figure 1) comprises two adjacent parcels on 3rd Avenue, Half Moon Bay that total 12,300 square feet (0.28 acre). It lies within unsectioned land within the Rancho Corral de Tierra (Palomares) land grant of Township 5 North, Range 5 West, Mt. Diablo Base and Meridian, as depicted on the United States Geological Survey (USGS) Half Moon Bay, California 7.5-minute topographic quadrangle map (USGS 1991). Elevation is between approximately 40 and 60 feet above mean sea level.

The Project Area steps down the northern bank of the Arroyo de en Medio in two terrace levels separated by steeper slopes. It does not reach all the way down to the stream bed, from which it is separated by a narrow strip of property connected to a parcel on the other side of the arroyo.

The Study Area for reports (Figure 1) comprises the Project Area and a 0.2-mile-wide strip along the Arroyo de Medio to a distance of 0.5 mile from the ocean edge inland, deemed sufficient to capture any recorded resources likely to be affected by the project, to provide contextual background, and to indicate the potential for unknown resources in the Project Area based on the sensitivity of this landform. The Study Area for site records extends 0.5 mile from the Project Area.



Half Moon Bay, Calif. (1991) and Montara Mountain, Calif (1956, pr 1980)

GEOLOGICAL AND ECOLOGICAL SETTING

The Project Area and Study Area rest on undifferentiated Holocene alluvial fan deposits (Knudsen et al. 2000; Witter et al. 2006). The soils are of the Watsonville-Elkhorn-Tierra land complex, a well-drained, shallow, silty sandy loam soil that extends 18 to 39 inches below the surface before reaching decomposing bedrock (United States Department of Agriculture 2016). The slope for this soil profile is nearly level to slightly sloping, ranging from 5 to 10 percent.

The natural vegetation in the Study Area in historical times has been California coastal prairie and scrub. The prairie is somewhat open and occasionally dense expanses of a medium tall bunchgrass, dominated by oatgrass (*Danthonia californica*) and red fescue (*Festuca rubra*). The coastal scrub habitat is characterized by medium-tall bunchgrass and broad-leaved evergreen shrubs, primarily coyote brush (*Baccharis pitularis*) (Küchler 1977).

Current vegetation in the Project Area is mostly native trees, bushes, and grasses. The Project Area vegetation is consistent with a Coastal Prairie-Scrub Mosaic (Baccharis, Dantonia-Festuca), which includes: Coastal Prairie (Danthonia-Festuca), which is made up of low-to-medium-height perennial bunchgrasses and forbs that grow up to 50 cm and 10 cm, respectively, and Coastal Scrub (Baccharis pilularis ssp. Consanguinea), which is made up of dense, broad-leaved evergreen shrubs, subshrubs, vines, forbs and graminoids that grow up to 30-50 cm high.

RECORDS SEARCH AND LITERATURE REVIEW

This study began with a records search and literature review in order to (1) determine whether cultural resources had been recorded within or near the Project Area; (2) assess the likelihood of unrecorded resources existing in the Project Area, based on archaeological, ethnographic, and historical documents and literature, and on the distribution and environmental setting of nearby sites; and (3) develop regional background and context information to aid in identifying resources and making preliminary assessments of them.

METHODS

Prior to the pedestrian archaeological survey, ASC Staff Archaeologist Michael Newland conducted a records search and literature review on 22 June 2016 at the NWIC. The NWIC, at Sonoma State University in Rohnert Park, California, is administered by the State of California Office of Historic Preservation (CA-OHP) as part of the system that maintains the California Historical Resources Information System (CHRIS), the official state repository for records and reports on historical resources, including archaeological resources. The NWIC's records cover an 18-county area that includes San Mateo County.

Additional research was conducted using maps, files, reports, and publications at ASC and online.

The records search and literature review examined the following documents:

- NWIC maps (USGS 7.5-minute topographic maps with NWIC annotations), to identify recorded archaeological sites, recorded archaeological surveys, and recorded historicera resources of the built environment (buildings, structures, and objects) within the Study Area.
- Site records and study reports on file at the NWIC corresponding to those marked on the NWIC maps within the Study Area.
- The California Department of Parks and Recreation's (1976) California Inventory of Historic Resources and the OHP's (2012) Historic Properties Directory (HPD, updated 5 April 2012), to identify California Historical Landmarks, California Points of Historic Interest, and California historic properties that are listed in, or determined eligible for listing in, the National Register of Historic Places (NRHP) or the California Register of Historical Resources (CRHR) located within the Study Area. This edition of the HPD includes the most updated consolidated listings of these registries available.
- Historic-era maps (diseños, General Land Office maps, and 19th- and early-20th-century USGS 15- and 7.5-minute topographic maps), to identify additional historic-era buildings, structures, objects, and areas of archaeological sensitivity located in or near the Study Area.
- Handbook of North American Indians, Volume 8: California (Heizer 1978) to identify ethnographic village locations in or near the Study Area.
- Online resources including historical map collections, the United States Department of Agriculture (USDA) Web Soil Survey website, United States Geological Survey online map and geological information, websites of local historical museums and societies, tribal websites, and subject-specific search results.

RESULTSOF RECORDS SEARCH

The records search identified four recorded cultural resources in the Study Area, none of which are in the Project Area.

Recorded Cultural Resources in the Project Area

The records search identified no previously recorded cultural resources within the Project Area.

Recorded Cultural Resources in the Study Area

The records search identified four prehistoric cultural resources outside the Project Area, but within the 1-mile radius of the Study Area (Table 1).

Table 1. Recorded cultural resources in the Study Area.

Primary No.	Trinomial	Era	OHP Status	Description	Recorder	Relation to Project Area
P-41-000140	CA-SMA-138	Prehistoric	Not evaluated	Sholl midden	Hines and Rivers 1985	1 mile south
P-41-000143	CA-SMA-141	Prehistoric	Not evaluated	Shell midden, noted as possible habitation site	Melandry and Gardener 1982	1 mile southeast
P-41-000151	CA-SMA-149	Prehistoric	Not evaluated	Shell midden and lithic concentration	Bourdeau 1997	0.10 mile
P-41-000429	CA-SMA-340	Prehistoric	Not evaluated	Lithic and shell concentration	Clark 1993	1 mile southeast

Recorded Cultural-Resource Studies in the Project Area

The records search identified no previously recorded cultural-resource studies that included any of the Project Area.

Recorded Cultural-Resource Studies in the Study Area

The records search identified 27 recorded cultural-resource studies outside the Project Area but within the study area defined on Figure 1 (Table 2).

Table 2. Recorded cultural-resource studies in the Study Area.

Study No:	Date	Author	Relation to Project Area	Findings
S-18399	1996	Cartier et al.	0.05 miles northwest of the Project Area	None
S-3121	1979	Chaloupka	0.10 miles northwest of the Project Area	Auger tests of an impacted section of CA-SMA-149 found no cultural remains
S-19510	1997	Clark	0.05 miles northwest of the Project Area	None
S-22653	2000	Clark	0.10 miles southwest of the Project Area	None
S-9376	1987	Cartier	0.07 miles southwest of the Project Area	None
S-23897	2001	Desmond	0.1 mile east of the Project Area	None
S-21452	1987	Hylkema	0.1 mile southwest of the Project Area	None
S-20197	1998c	Clark	0.07 miles southwest of the Project Area	None
5-20484	1998a	Clark	0.10 miles southwest of the Project Area	None
S-17649	1995	Clark	0.10 miles northwest of the Project Area	Discovered and recovered one burial during construction over a portion of CA-SMA-149
S-9569	1988	Bordeau	0.07 mile southwest of the Project Area	None

S-10539	1989	Clark	0.1 mile west of the Project Area	None
S-10671	1988	Baker and	0.15 mile west of the Project Area	None
		Smith		
S-13714	1992	Clark	0.15 mile southwest of the Project Area	None
S-18864	1997a	Bourdeau	0.08 mile northeast of the project Area	Component of CA-SMA- 149 identified
S-19214	1997b	Bourdeau	0.08 mile northeast of the project Area	Monitoring finds at CA- SMA-149
S-19221	1997c	Bourdeau	0.08 mile northeast of the project Area	Components of CA-SMA- 149 identified
S-21450	1999Ь	Clark	0.13 mile southwest of the Project Area	None
S-22252	1998	Clark	0.01 mile south of the Project Area	None
S-22392	1999a	Clark	0.18 mile southwest of the Project Area	None
S-22585	2000a	Clark	0.12 mile east of the Project Area	None
S-22586	2000ხ	Clark	016 mile northeast of the Project Area	None
S-14107	1992	Clark	0.10 miles northwest of the Project Area	Test excavations and augering at CA-SMA-149 identified shell midden and sparse lithic artifacts
S-22382	1999	Losee	0.08 mile south of the Project Area	None
S-24405	2001	Clark	0.11 mile southwest of the Project Area	None
S-3112	1979	Brown and Landry	0.10 miles northwest of the Project Area	Referred to CA-SMA-149, but did not investigate it
S-3113	1979	Chaloupka	0.10 miles northwest of the Project Area	Monitoring recommendations for CA-SMA-149 do not mention any investigation
S-3114	1979	Clark and Holman	0.10 miles northwest of the Project Area	Mitigation recommendations for CA- SMA-149 do not mention any investigation
S-18395	1995	Cartier	0.05 mile northwest of the Project Area	None
S-11974	1989	Cartier	0.08 mile east of the Project Area	None

RESULTS OF LITERATURE REVIEW

The literature review provides context for cultural resources in the region.

Ethnographic Overview

The Study Area is within the northern area of the territory occupied at the period of European contact by people collectively called the Ramaytush Ohlone by ethnographers. The term Ohlone includes several distinct groups who spoke separate languages within the Costanoan language family, the speakers of which included populations from the southern and eastern San Francisco Bay areas to south of Monterey Bay and east into the Coast Range (Levy 1978:485). The primary sociopolitical unit appears to have been the multi-village tribelets that characterized much of California (Levy 1978:487). The recorded villages closest to the Project Area were *Polxon* to the south near Half Moon Bay and *Kotxen* to the north near La Granada.

The Ohlone hunted and gathered plants in a variety of environments. Their territory included both coastal and open-valley environments. The latter provided a wide variety of resources, including acorns, grass seeds, bulbs and tubers, deer, elk, antelope, several bird species, rabbits, and other small mammals. Marine foods were particularly important. Ohlone captured surf and bay fish, bullhead, steelhead, and salmon, and gathered shellfish, including mussels and clams, from rocks and beaches (Levy 1978:491).

Prehistoric Overview

Fredrickson (1974a) outlined an analytical framework for interpreting the prehistory of the San Francisco Bay and North Coast Ranges that divides human history in California into three broad periods: The Paleoindian period, the Archaic period, and the Emergent period. It differentiates cultural units based on sociopolitical complexity, trade networks, population, and the introduction and variations of artifact types. The scientific significance of prehistoric sites rests partly on their ability to help archaeologists explain the reasons for these changes in different places and at different times in prehistory. With minor revisions (Fredrickson 1994), this scheme remains the dominant framework for prehistoric archaeological research in the region.

The Paleoindian period (10,000 to 6,000 B.C.) was characterized by small, highly mobile groups occupying broad geographic areas. During the Archaic period, subdivided into the Lower Archaic (6000 to 3000 B.C.), Middle Archaic (3000 B.C. to 500 B.C.), and Upper Archaic (500 B.C. to A.D. 1000), some groups may have remained mobile, while others began to establish longer-term base camps in places from which a more diverse range of resources could be exploited. The addition of milling tools and concave-base projectile points of obsidian and chert, together with the occurrence of sites in a wider range of environments, suggest that the economic base had become more diverse. By the Upper Archaic, mobility was being replaced by a more sedentary adaptation. With the development of numerous small villages, the beginnings of a more complex society and

economy began to emerge. During the Emergent period (A.D. 1000 to 1800), social complexity developed toward the ethnographic pattern of large, central villages where political leaders resided, with associated hamlets and specialized activity sites. Artifacts associated with the Emergent period include the bow and arrow, small corner-notched points, mortars and pestles, and a diversity of beads and ornaments.

Historic-era Overview

The historic era began at different times in different parts of California, as Euro-Americans moved into regions where indigenous populations had been reduced or eliminated completely by waves of Old World diseases that preceded them. Subsequent government policies and ad-hoc vigilante efforts by settlers led to forced removals and violence towards local indigenous communities, resulting in new, mostly immigrant communities embedded in the new economies of ranching, timber harvesting, and farming.

Portola Expedition

The first known Euro-American exploration in the vicinity of the Study Area was likely that of the Portola expedition, which passed east and south of the Study Area in 1769 as they hiked north along the California coast to find Monterey Bay. The expedition failed to recognize Monterey Bay and continued past it, but on November 2, a hunting party discovered the inner San Francisco Bay from a peak on Sweeny Ridge, some 2 miles east of the Project Area (Hoover et al. 1990:369). The expedition crossed Sweeny Peak and travelled east to explore the southern San Francisco Bay area.

Early Euro-American Settlement

The stretch of coastline between Pedro Mountain and Pilarcitos Creek was divided into extensive horse and ox ranches during the late 1700s and early 1800s. The Rancho Corral de Tierra was granted in two parts, the first of which was given to Josefa Haro de Guerrero, the widow of Francisco Guerrero Palomares in the 1860s; some sources place it earlier in time, during the 1830s and 40s (Dietz and Jackson 1970:22; Hoover et al. 1990:372). The Project Area lies within this earlier portion of the Rancho Corral de Tierra grant, on the northern bank of the Arroyo de en Medio, which, as the name suggests, ran in between the two portions of the land grant.

James Johnston, a Scottish immigrant, arrived in California in 1849 and made a fortune in business enterprises in San Francisco. He started a large cattle ranch near the current location of Half Moon Bay, starting work on a large home there by 1853. Johnston and his brothers were involved in a variety of local businesses and held a number of public offices during the mid- and late 1800s (Dietz and Jackson 1970:24-25). The town plat for what was then known as Spanishtown was laid out and initial plots sold during the 1860s; the name was later changed to Half Moon Bay (Dietz and Jackson 1970:36). Stage lines reached the area in the 1860s, and a whaling station was established at Pillar Point, roughly two miles to the south (Dietz and Jackson 1970:30, 31).

A number of agricultural enterprises were launched throughout the second half of the 19th century, particularly emphasizing potato and flax, but they did not survive. The discovery of oil in the Purisima area in 1880s led to a flurry of claims, but this industry, too, was short-lived (Dietz and Jackson 1970;38).

AGENCY AND TRIBAL COMMUNICATION

ASC contacted the Native American Heritage Commission (NAHC) on 28 June 2016, requesting a review of the Sacred Lands File for information on Native American cultural resources in the project area. On 7 July 2016, the NAHC responded with a list of groups and individuals who may wish to be contacted about the project. On 11 July, Robert Watson sent letters to individuals identified on the NAHC contact list. (See Appendix for these documents). As of this report date, no responses have been received.

SENSITIVITY FOR BURIED ARCHAEOLOGICAL RESOURCES

The likelihood that an area includes surface or buried archaeological remains is referred to as its archaeological sensitivity. Landform and physical processes play fundamental roles in the creation, preservation, burial, and eventual discovery of archaeological sites in much of California (Meyer and Rosenthal 1997; Rosenthal and Meyer 2004).

Although the presence of known archaeological sites is an indicator of the sensitivity of the general landscape, the results of the records search and NAHC review of the Sacred Lands File reflect only available information on resources that have already been documented. Predictions of an area's sensitivity are based on additional factors, including geological and soil conditions determined from maps and environmental factors based on terrain surface modeling (Meyer et al. 2011: 126).

The Project Area lies on Holocene alluvial fan deposits (Witter et al. 2006). The age and composition of these deposits affects their potential to contain prehistoric buried sites. Landforms that developed in the Holocene may contain buried archaeological remains, as they formed during the time that humans were present. Due to the presence of the Arroyo de en Medio corridor, the overall sensitivity for buried archaeological resources in the Holocene deposits that characterize the Project Area is High.

POTENTIAL FOR ARCHAEOLOGICAL RESOURCES

Records of four small prehistoric lithic deposits within one mile of the Project Area indicate that the sensitivity for similar limited archaeological remains on the surface is high. As discussed above, the sensitivity of the Project Area for buried archaeological resources is high. Historical research and the absence of known historic-era resources within a mile of the Project Area, despite the numerous cultural-resources studies that have sought them in

the Study Area, indicate that the potential for historic-era archaeological resources to be found on the surface within the Project Area is low.

PEDESTRIAN ARCHAEOLOGICAL SURVEY

Following the records search and literature review, ASC staff conducted a pedestrian archaeological survey of the Project Area in order to (1) identify prehistoric and historic-era archaeological resources visible on the surface, and (2) assess the likelihood that additional resources not currently visible on the surface exist in the Project Area.

METHODS

Michael Newland, ASC Staff Archaeologist, and Robert Watson, ASC Project Coordinator, conducted a pedestrian archaeological survey of the entire 0.28-acre Project Area on 27 June 2016. They walked parallel linear transects separated by 5 m, examining the ground surface for archaeological artifacts and features. Ground visibility was uniformly poor (approximately 10%) due to dense grass and duff, with only pockets of exposed soil or rodent back dirt visible. To offset the poor visibility, the field crew cleared sections of vegetation with hand tools at varying distances along the transects in order to expose the ground surface and inspect it for indicators of archaeological deposits. They also inspected soil brought to the surface by burrowing animals and other natural processes. They examined the profiles of trench that had been excavated adjacent to the northwestern edge of the Project Area, and cleared a natural cut in the southern portion of the Project Area. In addition, the surveyors were prepared to note non-archaeological cultural resources of the built environment at a basic level, although none were encountered.

RESULTS OF PEDESTRIAN SURVEY

The pedestrian archaeological survey found no evidence of archaeological resources on the surface or in soil brought to the surface by burrowing rodents. Because of the poor visibility, however, the existence of buried or hidden cultural resources cannot be entirely ruled out.

An open trench (Figure 2) bordering the northwestern edge of the Project Area lay within the easement for the property and was available for review at the time of survey. The 50-cm-wide trench appears to have been excavated for a water line related to a project on a neighboring property that shares the easement. It exposed profiles of blackish brown sandy silt extending about I m below the surface, capped by apparently artificial fill. No midden, artifacts, or features were noted in the sidewalls of the trench.

A cleared cut (Figure 3) along the creek bank of the arroyo revealed a thick cap of bedded sand and pea gravel deposits, indicating that the upper levels of sediment reflect a

dynamic alluvial environment on the lower terrace that would be unlikely to contain in-situ archaeological resources.

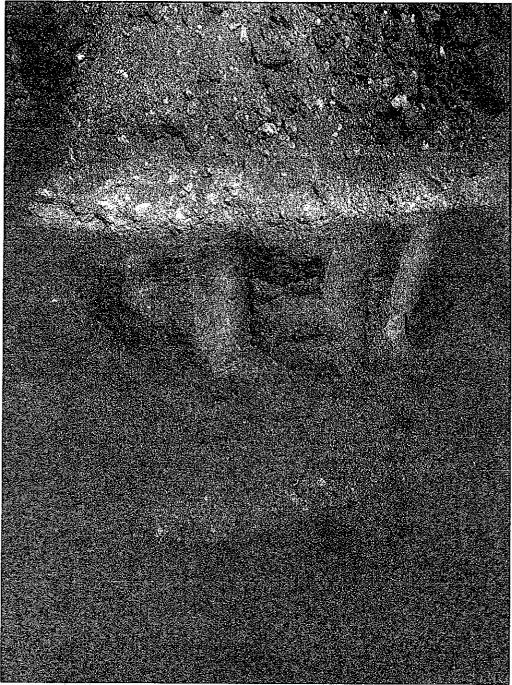


Figure 2. North profile of a trench outside the northwest edge of the Project Area, extending about one meter below the surface, showing artificial fill capping featureless sediment (photo acc. #1537-01).




Figure 3. Cleaned creek bank cut showing bedded sand and gravel, north side of the Arroyo de Medio, looking north (Image acc. #1537-02).

AUGER TESTING

In consideration of the proximity of CA-SMA-138, -141, -149, and -340, the inconclusive findings from earlier studies regarding the potential for buried deposits, and the poor visibility encountered in the pedestrian survey, the authors conducted a program of subsurface survey using auger testing to directly evaluate the possibility of buried archaeological deposits being present.

METHODS


The authors placed eight auger-testing units in two roughly parallel lines across the parcels (Figure 4). The pattern was designed to sample areas of in-situ deposits on the upper and lower terrace levels that were neither inaccessible due to heavy vegetation cover nor buried too deeply by redeposited sediment. The northwest row of four auger tests sampled the upper terrace level. The two lines of two auger tests to the southeast sampled the lower terrace. Each auger test was taken to 35 to 120 cm below surface, with each unit terminated at the encounter with obstructions. The auger tests were excavated by hand using a posthole auger and documented with notes describing the soil stratigraphy in 10-cm arbitrary levels. The excavated material was passed through a 1/4-inch screen to separate any cultural remains such as shell, bone, or lithic fragments.

RESULTS OF AUGER TESTING

No evidence of archaeological deposits was found in any of the auger-testing units.

All four auger tests in the upper terrace level near the northwest edge of the Project Area were negative. They ranged in depth from 35 cm to 80 cm. The sediments encountered suggested that the top 60 cm of soil along the northwestern, upper terrace of the property is likely to be artificial fill that would not contain any in-situ archaeological resources.

The four auger tests on the lower terrace near the creek were also all negative. This extended 100 to 120 cm in depth. The stratigraphy was dominated by silty sand deposits that appear bedded, which corresponds with the flat, low-lying terrain and steep slope up to the upper terrace to suggest that this landform is a flood terrace of the arroyo. Such a geologically active location would not be likely to accumulate in-situ archaeological remains.



CONCLUSIONS

The records and literature search identified no previously recorded cultural resources in the Project Area. No information has been received from the NAHC or the people on the list of contacts provided by the NAHC that suggests the presence of cultural resources in the Project Area. While background research indicates some sensitivity for small prehistoric archaeological resources within the Project Area, no evidence of archaeological deposits was found on the surface in the pedestrian survey, in the sidewalls of a trench adjacent to the Project Area, in a cleared natural cut within the Project Area, or in any of the auger-testing units. The trench and sediments observed in the auger units in the upper terrace suggest that it is capped by roughly 60 cm of artificial fill that would not contain in-situ archaeological deposits. The landform of the lower terrace, the sediments observed in the auger units there, and the cleared natural cut suggest that the upper meter or more of sediments on the lower terrace reflect an active alluvial environment that is unlikely to have accumulated in-situ archaeological deposits.

In sum, while the corridor on either side of the Arroyo de en Medio in general should be considered sensitive for archaeological resources, the current Project Area does not appear to contain any, and sediment observations suggest that buried archaeological resources are unlikely to be present in the upper portions of the deposits in these parcels.

ENCOUNTERING UNRECORDED ARCHAEOLOGICAL RESOURCES

There is a low possibility that unrecognized surficial resources or subsurface archaeological deposits are present within the Project Area. Prehistoric and historic-era resources may be obscured by colluvium, alluvium, vegetation, or other factors.

If concentrations of prehistoric or historic-era materials are encountered during project activities, it is recommended that all work in the immediate vicinity stop until a qualified archaeologist can evaluate the finds and make recommendations.

Prehistoric materials might include obsidian and/or chert flaked-stone tools such as projectile points, knives, or scrapers; the debris from making, sharpening, and using them ("debitage"); culturally darkened soil containing shell, dietary bone, heat-altered rock, and carbonized plant material ("midden"); or stone milling equipment such as mortars, pestles, handstones, or milling slabs.

Historic-era materials might include adobe, stone, brick, or concrete footings or walls; buildings or other remains with cut nails; filled privies or wells; or deposits of metal, glass, and/or ceramic artifacts.

ENCOUNTERING HUMAN REMAINS

While there is no indication of human remains within the Project Area, the possibility of encountering archaeological resources that contain human remains cannot be discounted. Section 7050.5 of the California Health and Safety Code states that it is a misdemeanor to knowingly disturb a human burial. If human remains are encountered, work must halt in the vicinity and, as required by law, the County Corner must be notified immediately. At the same time, an archaeologist should be contacted to evaluate the situation.

If human remains are of Native American origin, the Coroner must notify the Native American Heritage Commission within 24 hours of that determination. The Commission then notifies the Most Likely Descendant, who has 48 hours to make recommendations to the landowner for the disposition of the remains.

REFERENCES CITED

Baker, Suzanne, and Michael Smith

Archaeological Reconnaissance of the Hutchins Property, Parcel No. 048-015-120, Miranar, California. Perpared for Josh Hutchins, El Granada, California.

Bourdeau, Larry F.

- Results of Phase I Archaeological Reconnaissance with Recommendations for Cultural Resource Management, 468 Alameda Avenue Project Parcel, APN 048-052-110, Town of Miramar, San Mateo County, California. Pacific Museum Consultants, Boulder Creek, California. Prepared for Martin Falvey, South San Francisco, California.
- 1997a Results of Phase I Archaeological Reconnaissance with Recommendations for Cultural Resource Management, APN 048-033-180, Medio Road at Second Street, Miramar Tract, City of Half Moon Bay, San Mateo County, California. Pacific Museum Consultants, Boulder Creek, California. Prepared for Martin Falvey, South San Francisco, California.
- 1997b Results of Archaeological Monitoring, with Recommendations for Cultural Resource Management, APN 048-033-180, Medio Road at Second Street, Miramar Tract, City of Half Moon Bay, San Mateo County, California. Pacific Museum Consultants, Boulder Creek, California. Prepared for Martin Falvey, South San Francisco, California.
- 1997c Archaeological Monitoring at APN 048-033-180, Medio Road at Second Street, Miramar Tract, City of Half Moon Bay, San Mateo County, California. Letter report sent to Martin Falvey dated 27 May 1997. Pacific Museum Consultants, Boulder Creek, California.

California Department of Parks and Recreation

1976 California Inventory of Historic Resources. State of California Department of Parks and Recreation, Sacramento, California.

California Office of Historic Preservation (CA-OHP)

- 1998 California Register of Historical Resources (CRHR). State Office of Historic Preservation, Sacramento, California.
- 2012 Historic Properties Directory Listing by City (through 5 April 2012). State Office of Historic Preservation, Sacramento, California.

Cartier, Robert

- Cultural Resource Evaluation of the Freeman Property, in the Town of Miramar, County of San Mateo. Archaeological Resource Management, San Jose, California. Prepared for Heather Troussman.
- 1989 Cultural Resource Evaluation of a Parcel on Furtado Lane, in the County of San Mateo. Archaeological Resource Management, San Jose, California. Prepared for Forrest Luck, El Granada, California.
- 1995 Cultural Resource Evaluation of an Area of Land on Medio Avenue, in the County of San Mateo. Archaeological Resource Management, San Jose, California. Prepared for the Sally Family Revocable Trust, Toms River, New Jersey.

1996 Archaeological Resting Program Evaluation for an Area of Land on Medio Avenue, in the County of San Mateo. Archaeological Resource Management, San Jose, California. Prepared for the Sally Family Revocable Trust, Toms River, New Jersey.

Chaloupka,, Chris L.

1979 San Mateo Mid-Coastline Project No. C-06-1022-110, Intertie Pipeline, Archaeological Site SMA-149. Letter sent to Fred Mortinsen, City Manager, Half Moon Bay, California, dated 31 August 1979. California Department of Water Quality, Sacramento.

Clark, Matthew

- 1989 Initial Archaeological Reconnaissance of the Neumann Property, 425 Alameda Avenue, Miranar, San Mateo County, California. MRC Consulting, El Granada, California. Prepared for Ralph and Sharron Neumann, Half Moon Bay, California.
- 1992 Archaeological Reconnaissance of the Murphy Property, Proposed Location of the Galway Bay Inn, in the Community of Miramar, San Mateo County, California. MRC Consulting, El Granada, California. Prepared for Jacobsen & Associates, Half Moon Bay, California.
- 1997 An Archaeological Reconnaissance of the Lands of McGuirk on 3rd Avenue, in the Community of Miramar (APN 048-042-220) San Mateo County, California. MRC Consulting, El Granada, California. Prepared for Patrick McGuirk, South San Francisco, California.
- 1998a An Archaeological Reconnaissance of a Portion of the English Parcel (048-061-120) at 305 Miramar Avenue, in the Community of Miramar, San Mateo County, California. MRC Consulting, El Granada, California. Prepared for Samuel English, Half Moon Bay, California.
- 1998b An Archaeological Reconnaissance of Parcel 048-054-130, on Miramar Drive, in the Community of Miranar, San Maleo County, California. MRC Consulting, El Granada, California. Prepared for Fredrick Herring, Redwood City, California.
- 1998c An Archaeological Reconnaissance of a Portion of the Welch Parcel (048-054-090) at 340 Miramar Avenue, in the Community of Miraniar, San Mateo County, California. MRC Consulting, El Granada, California. Prepared for David Welch, Montara California.
- 1999a An Archaeological Reconnaissance of Parcel 048-014-130 at Mirada Road and Medio Avenue, in the Community of Miramar, San Mateo County, California. MRC Consulting, El Granada, California. Prepared for Dan Floyd, Capitola, California.
- 1999b An Archaeological Reconnaissance of the Dyball Parcels (048-052-050 &048-052-060) at 239 Mirada Road, in the Community of Miraniar, San Maleo County, California. MRC Consulting, El Granada, California. Prepared for Christopher and Mary Dyball, Half Moon Bay, California.
- 2000a An Archaeological Reconnaissance of Parcel 048-0560-070, on Lee Avenue in the Community of Miramar, San Mateo County, California. MRC Consulting, El Granada, California. Prepared for Trula Floyd, Half Moon Bay, California.
- 2000b An Archaeological Reconnaissance of a Portion of the Harris Parcel (048-061-120) at 485 Miramar Drive, in the Community of Miramar, San Mateo County, California. MRC Consulting, El Granada, California. Prepared for David Harris, Half Moon Bay, California.
- 2001 An Archaeological Reconnaissance of the Mitchell Property (048-052-024) on Mirada Road in Miramar, San Mateo County, California. MRC Consulting, El Granada, California. Prepared for Michael Mitchell, Burlingame, California.

Clark, Matthew, and Miley Holmann

1979 San Mateo Coastsdie Project No. C-06-1022-110, Intertie Pipelines. Letter report sent to Joseph Pope, State Water Resources Control Board, Sacramento, dated 17 September 1979.

Desmond, Lawrence G.

2001 Report of a Cultural Resources Inventory at 415 Miranuar Drive, Half Moon Bay, San Mateo County, California 94019. Lawrence G. Desmond, Palo Alto, California. Prepared for Brian and Tammy Von Almen, Half Moon Bay, California.

Dietz, Stephen, and Tom Jackson

An Archaeological Assessment of the Proposed Fitzgerald Marine Reserve Additions.

Archaeological Consulting and Research Services, Mill Valley, California. Prepared for the County of San Mateo Parks and Recreation Department, Redwood City, California.

Fredrickson, David

- 1974 Cultural Diversity in Early Central California: A View from the North Coast Ranges. *Journal of California Anthropology* 1(1):41-53.
- 1994 Archaeological Taxonomy in Central California Reconsidered. In *Toward a New Taxonomic Framework for Central California Archaeology: Essays by James A. Bernyhoff and David A. Fredrickson*, assembled and edited by Richard E. Hughes, pp. 91-103. Contributions of the University of California Archaeological Research Facility No. 52. Berkeley, California.

Government Land Office

Plat Map for Rancho Corral de Tierra (Palomares). On file, Northwest Information Center, California Historical Resources Information System, Sonoma State University, Rohnert Park, California.

Hoover, Mildred Brooke, Hero Eugene Rensch, Ethel Grace Rensch, and William N. Abeloe
1990 *Historic Spots in California*. Fourth edition, revised by Douglas E. Kyle. Stanford University Press, Stanford, California.

Hylkema, Mark

1987 Archaeological review of Land Parcel. Letter report sent to Tom Lopez dated 5 September 1987. Archaeological Consulting and Research Services, Inc.

Jackson, Tom, and Steve Dietz

1970 An Archaeological and Historical Reconnaissance of a Portion of the San Mateo County Coastside.
 Robert E. Schenk Archives of California Archaeology 6, Society for California Archaeology,
 San Francisco, California.

Küchler, A.W.

1977 The Map of the Natural Vegetation of California. University of Kansas, Lawrence, Kansas.

Landry, Diane

1979 Letter in reference to CA-SMA-149. Letter report sent to Hans Kreupzberg, State Office of Historic Preservation, Sacramento, dated 18 September 1979.

Levy, Richard

1978 Costanoan in *California*, edited by Robert F. Heizer, pp. 485–495. Handbook of North American Indians, vol. 8, William C. Sturtevant, general editor. Smithsonian Institution, Washington, D.C.

Losee, Carolyn

1999 Archaeological Survey for Impink Property, APN No. 048-056-160: Negative Results. Letter report sent to Wayne Impink, El Granada, California, dated 24 September 1999. Phase One Archaeology, San Francisco, California.

Meyer, J., and J.S. Rosenthal

1997 Archaeological and Geoarchaeological Investigations for Stage 2 of the East Sonora Bypass Project State Route 108, Tuolunne County, California. Anthropological Studies Center, Sonoma State University, Rohnert Park, California. Prepared for Federal Highway Administration, Washington, DC.

Rosenthal, Jeffrey S. and Jack Meyer

Cultural Resources Inventory of Calirans District 10 Rural Conventional Highways, Vol. III:
 Geoarchaeological Study, Landscape Evolution and the Archaeological Record of Central California.
 Far Western Anthropological Research Group, Davis, California. Prepared for California
 Department of Transportation, District 10, Stockton, California.

United States Department of Agriculture (USDA)

2016 Web Soil Survey. USDA Natural Resources Conservation Service. http://websoilsurvey.sc.egov.usda.gov/App/WebSoilSurvey.aspx (accessed 30 June 2016).

United States Geological Survey (USGS)

1991 Half Moon Bay, California, Quadrangle Map. 7.5-minute series. 1:24,000 scale. U.S. Geological Survey, Washington, D.C.

Witter, Robert C., Keith L. Knudsen, Janet M. Sowers, Carl M. Wentworth, Richard D. Koehler, and Carolyn E. Randolph

2006 Maps of Quaternary Deposits and Liquefaction Susceptibility in the Central San Francisco Bay Region, California. Version 1.1 United States Geological Survey Open-file Report 2006-1037, United States Department of the Interior. Digital Database by Carl M. Wentworth, Suzanna K. Brooks, and Kathleen D. Gans. http://pubs.usgs.gov/of/2006/1037 (accessed 30 June 2016).



NAHC/Organization Correspondence

NATIVE AMERICAN HERITAGE COMMISSION

1650 Harbor Blvd., Suite 100 West Sacramento, CA 95691 (916) 373-3710 Fax (916) 373-5471



July 6, 2016

Mike Newland ASC

Sent by Email: newland@sonoma.edu

Number of Pages: 3

RE: 3rd Ave Miramar Project, San Mateo County

Dear Mr. Newland:

A record search of the Native American Heritage Commission (NAHC) Sacred Lands File was completed for the area of potential project effect (APE) referenced above with negative results. Please note that the absence of specific site information in the Sacred Lands File does not indicate the absence of Native American cultural resources in any APE.

I suggest you contact all of those listed, if they cannot supply information, they might recommend others with specific knowledge. The list should provide a starting place to locate areas of potential adverse impact within the APE. By contacting all those on the list, your organization will be better able to respond to claims of failure to consult. If a response has not been received within two weeks of notification, the NAHC requests that you follow-up with a telephone call to ensure that the project information has been received.


If you receive notification of change of addresses and phone numbers from any of these individuals or groups, please notify me. With your assistance we are able to assure that our lists contain current information. If you have any questions or need additional information, please contact via email: Sharaya.souza@nahc.ca.gov.

Sincerely.

Sharaya Souza

Staff Services Analyst





707.664.2381 • fax 707.664.4155 www.sonoma.edu/asc

Rosemary Cambra Muwekma Ohlone Indian Tribe of the SF Bay Area P.O. Box 360791 Milpitas, CA 95036

11 July 2016

Re: 3rd Ave Miramar Project. San Mateo County

Dear Chairperson Cambra,

The Anthropological Studies Center (ASC) conducted an archaeological survey of a two 0.13-acre parcels (APN 048-042-280 and 290) at 3rd Avenue, in Half Moon Bay, San Mateo County as depicted on the Half Moon Bay, California 7.5° topographic map (attached). The proposed project involves the construction of two single family residences. The archaeological study was completed as part of environmental review documentation required by the San Mateo County Planning and Building Department pursuant to the California Environmental Quality Act of 1970. The lead agency, San Mateo County, will consult directly with tribes under Assembly Bill 52.

A records search completed prior to survey indicated that no previously recorded archaeological resources are within the project area; four previously recorded prehistoric archaeological resources are within a 1.0-mile radius surrounding the project area. No resources were found in the project area during our pedestrian surface survey.

We would appreciate any information or concerns that your organization may wish to share with regard to cultural resources within the project area. If you have concerns or questions, please do not hesitate to give me a call at (707) 664-2734 or contact me via email at watsonro@sonoma.edu. We look forward to hearing from you.

Sincerely.

Robert Watson, B.A.. Project Coordinator

Enclosures:



ANTHROPOLOGICAL STUDIES CENTER

707.664,2381 • fax 707.664,4155 www.sonoma.edu/asc

Tony Cerda Costanoan Rumsen Carmel Tribe 244 E. 1st Street Pomona, CA 91766

11 July 2016

Re: 3rd Ave Miramar Project, San Mateo County

Dear Chairperson Cerda,

The Anthropological Studies Center (ASC) conducted an archaeological survey of a two 0.13-acre parcels (APN 048-042-280 and 290) at 3rd Avenue, in Half Moon Bay, San Mateo County as depicted on the Half Moon Bay, California 7.5' topographic map (attached). The proposed project involves the construction of two single family residences. The archaeological study was completed as part of environmental review documentation required by the San Mateo County Planning and Building Department pursuant to the California Environmental Quality Act of 1970. The lead agency, San Mateo County, will consult directly with tribes under Assembly Bill 52.

A records search completed prior to survey indicated that no previously recorded archaeological resources are within the project area; four previously recorded prehistoric archaeological resources are within a 1.0-mile radius surrounding the project area. No resources were found in the project area during our pedestrian surface survey.

We would appreciate any information or concerns that your organization may wish to share with regard to cultural resources within the project area. If you have concerns or questions, please do not hesitate to give me a call at (707) 664-2734 or contact me via email at watsonro@sonoma.edu. We look forward to hearing from you.

Sincerely,

Robert Watson, B.A., Project Coordinator

Enclosures:



ANTHROPOLOGICAL STUDIES CENTER

707.664.2381 • fax 707.664.4155 www.sonoma.edu/asc

Andrew Galvan Ohlone Indian Tribe P.O. Box 3152 Fremont, CA 94539 11 July 2016

Re: 3rd Ave Miramar Project, San Mateo County

Dear Mr. Galvan,

The Anthropological Studies Center (ASC) conducted an archaeological survey of a two 0.13-acre parcels (APN 048-042-280 and 290) at 3rd Avenue, in Half Moon Bay, San Mateo County as depicted on the Half Moon Bay, California 7.5' topographic map (attached). The proposed project involves the construction of two single family residences. The archaeological study was completed as part of environmental review documentation required by the San Mateo County Planning and Building Department pursuant to the California Environmental Quality Act of 1970. The lead agency, San Mateo County, will consult directly with tribes under Assembly Bill 52.

A records search completed prior to survey indicated that no previously recorded archaeological resources are within the project area; four previously recorded prehistoric archaeological resources are within a 1.0-mile radius surrounding the project area. No resources were found in the project area during our pedestrian surface survey.

We would appreciate any information or concerns that your organization may wish to share with regard to cultural resources within the project area. If you have concerns or questions, please do not hesitate to give me a call at (707) 664-2734 or contact me via email at watsonro@sonoma.edu. We look forward to hearing from you.

Sincerely.

Robert Watson, B.A., Project Coordinator

Enclosures:



ANTHROPOLOGICAL STUDIES CENTER

707.664.2381 • fax 707.664.4155 www.sonoma.edu/asc

Ann Marie Sayers Indian Canyon Mutsun Band of Costanoan P.O. Box 28 Hollister, CA 95024

11 July 2016

Re: 3rd Ave Miramar Project, San Mateo County

Dear Chairperson Sayers.

The Anthropological Studies Center (ASC) conducted an archaeological survey of a two 0.13-acre parcels (APN 048-042-280 and 290) at 3rd Avenue, in Half Moon Bay, San Mateo County as depicted on the Half Moon Bay, California 7.5' topographic map (attached). The proposed project involves the construction of two single family residences. The archaeological study was completed as part of environmental review documentation required by the San Mateo County Planning and Building Department pursuant to the California Environmental Quality Act of 1970. The lead agency, San Mateo County, will consult directly with tribes under Assembly Bill 52.

A records search completed prior to survey indicated that no previously recorded archaeological resources are within the project area; four previously recorded prehistoric archaeological resources are within a 1.0-mile radius surrounding the project area. No resources were found in the project area during our pedestrian surface survey.

We would appreciate any information or concerns that your organization may wish to share with regard to cultural resources within the project area. If you have concerns or questions, please do not hesitate to give me a call at (707) 664-2734 or contact me via email at watsonro@sonoma.edu. We look forward to hearing from you.

Sincerely,

Robert Watson, B.A., Project Coordinator

Enclosures: Project map



ANTHROPOLOGICAL STUDIES CENTER

707.664.2381 • fax 707.664.4155 www.sonoma.edu/asa

Irenne Zwierlein Amah Mutsun Tribal Band of Mission San Juan Bautista 789 Canada Road Woodside, CA 94062

11 July 2016

Re: 3rd Ave Miramar Project, San Mateo County

Dear Chairperson Zwierlein,

The Anthropological Studies Center (ASC) conducted an archaeological survey of a two 0.13-acre parcels (APN 048-042-280 and 290) at 3rd Avenue. in Half Moon Bay. San Mateo County as depicted on the Half Moon Bay. California 7.5' topographic map (attached). The proposed project involves the construction of two single family residences. The archaeological study was completed as part of environmental review documentation required by the San Mateo County Planning and Building Department pursuant to the California Environmental Quality Act of 1970. The lead agency, San Mateo County, will consult directly with tribes under Assembly Bill 52.

A records search completed prior to survey indicated that no previously recorded archaeological resources are within the project area; four previously recorded prehistoric archaeological resources are within a 1.0-mile radius surrounding the project area. No resources were found in the project area during our pedestrian surface survey.

We would appreciate any information or concerns that your organization may wish to share with regard to cultural resources within the project area. If you have concerns or questions, please do not hesitate to give me a call at (707) 664-2734 or contact me via email at watsonro@sonoma.edu. We look forward to hearing from you. Sincerely,

Robert Watson, B.A., Project Coordinator

Enclosures:

September 12, 2016

Ed Love P.O. Box 3023 Moss Beach, CA 94038

Subject:

Response to California Coastal Commission Comments: 3rd Avenue, Miramar.

PLN2015-00152

Dear Mr. Love:

This letter is in response to comments from the California Coastal Commission (CCC) in a letter dated August 31, 2016. The comments, with responses, are summarized blow.

- The CCC asks that our geologic hazard recommendations be reviewed to make sure they conform to current building standards. We reviewed our soils report and our writeup on geologic hazards, and find no reason to update our recommendations. Our geologic hazard analyses were based on scientific publications that are still valid.
- The CCC says that the site is likely to be flooded because it is in a flood plain of a creek. FEMA does not designate the area as a flood plain. The site is in an area designated as "Zone X", which is an area that does not flood. The creek is seasonal, draining a watershed of about 720 acres. We constructed a typical cross section of the creek, which is incised to a depth of about 5 feet, and with tops of banks about 20 feet apart. The cross-sectional area of the creek is about 60 square feet. Upstream of the site, there are two concrete culverts under Highway 1, each 5 feet in diameter, for a total area of 39.3 square feet. We performed a hydrologic analysis of the watershed, attached, and found that the depth of water in the cross is estimated to be about 2.5 feet during a 100-year storm. Therefore, the water would not leave the incised creek bed. The house site is not likely to become flooded.
- The CCC says that the channel of the creek is likely to migrate over the lifetime of the proposed house and possibly threaten the house, which will be a little over 30 feet from the current creek bank. There is no evidence that this would be the case. The property lines were established about 110 years ago, and were defined by the centerline of the creek. The property lines are still in the centerline of the creek, suggesting that the creek has not migrated at all in 110 years.
- We made a site visit and conclude that the recommendations in our soils report are still valid.

If you have any questions, please call me at (650) 728-3590. We look forward to working with you on this project.

Yours,

Sigma Prime Geosciences

Charles Kissick, P.E.

100-Year Flood Level in Natural Stream

Job: 3rd Avenue

No.: 10-114

Date 9/12/2016

by: CMK

Rational Method to Estimate Storm Runoff (page 20-13)

Qp=CIAd

Reference: Civil Engineering Reference Manual

Area, A_d (acres):

720 0.5

C (Appendix 20.A):

I (rainfall intensity): from SM County Map

Storm Frequency:

years

Time of Concentration, tc

10300 feet, longest flow distance in watershed Elev. Change: 800 feet 7.8 Slope:

2.5 vel.:

ft/sec (from Fig 20.4, page 20-4)

4120.0 minutes hours 68.7

Intensity, from NOAA Atlas 14

0.33 (for 24 hours)

ft³/sec 118.80

53182.01 gal/min

Flow Quantities

Q=vA=(1.49/n)AR2/3(S).5

Eq. 19.13b, page 19-4

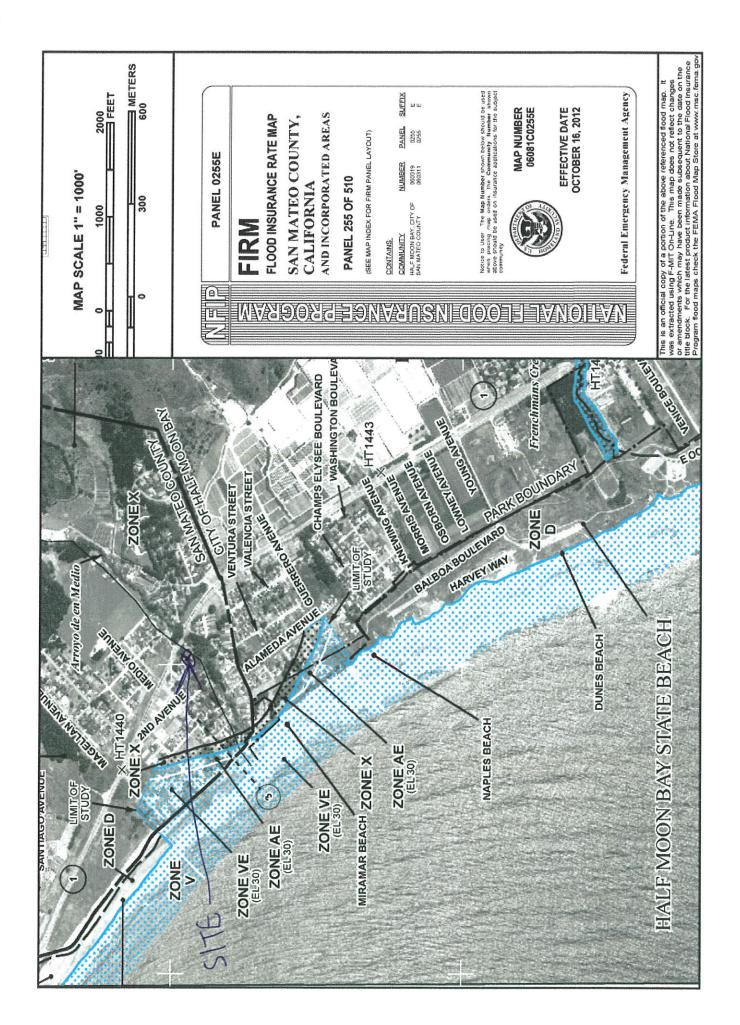
n: 0.06 Manning roughness coefficient, from Appendix 19.A Elev., water surface: 45 from cross section on site plan, iterate until flows equate A: 41.51 P: 19.07 wetted perimeter for area above 2.18 Hydraulic Radius, A/P R: S: 0.02 Slope of stream

> ft³/sec Q= 244.85

Table Data:

Elev.	Area	Р	Q
45	5.62	10.17	13
46	14.40	11.54	59
47	26.36	15.30	133
48	41.51	19.07	245
49	59.59	22.79	397





October 25, 2016

Ed Love P.O. Box 3023 Moss Beach, CA 94038

Subject:

Response to County Comments: 3rd Avenue, Miramar. PLN2015-00152

Dear Mr. Love:

It has come to our attention that the County would like us to address one remaining issue regarding the creek at the southern property line of the subject property. We have already addressed flood levels due to a 100-year storm, as well as the probability that the creek will meander across the site into the footprint of the proposed house. These issues were discussed in a letter dated September 12, 2016, answering comments from the California Coastal Commission. The remaining issue that the County is concerned about is a small reservoir in the watershed, and what the impact of a dam break at the reservoir would have on the subject property.

The reservoir is located about 7,500 feet upstream of the subject property. It covers an area of about 30,000 square feet. An aerial photograph of the reservoir when it was nearly dry shows a maximum depth of about 5 to 7 feet. Based on an average depth of the entire reservoir of 5 feet, the volume of the reservoir is about 3.4 acre-feet. The watershed area is about 720 acres.

Based on the method of Froehlich (1995), we estimate that the volume of flow at the subject site due to a dam break would be 212 cubic feet per second (cfs). The attached spread sheet outlines the procedure with the equation. The estimate is based on a very conservative reservoir volume, and the assumption that the entire dam would be removed instantly. In reality, the dam would breach over a period of time, and the breach is unlikely to be as wide as the whole dam. We had already estimated a peak flow during a 100-year storm of 119 cfs. In the somewhat unlikely event that the two peak flows coincided, a total flow volume of 331 cfs would result. Our earlier estimate of flow heights within the creek channel yields an estimated peak elevation within the creek bed of about 48.5 feet. The ground elevation of the property where the lower portion of the house is to be located ranges from 49.7 feet to 51.0 feet. Therefore, the house would not be flooded.

If you have any questions, please call me at (650) 728-3590. We look forward to working with you on this project.

Yours.

Sigma Prime Geosciences

Charles Kissick, P.E.

Ref:

Froehlich, David C., Peak Outflow from Breached Embankment Dam, ASCE Journal of Water Resources Planning and Management, vol. 121 no.1, p. 90-97, 1995.

332 Princeton Avenue, Half Moon Bay, CA 94019 tel: (650) 728-3590 fax: 728-3593 sigmaprm@pacbell.net

Dam Break Inundation Estimate

Job: 3rd Avenue

No.: 10-114

Date 10/25/2016 by: CMK

Dam Break Peak Discharge Equation:

Ref: https://fortress.wa.gov/ecy/publications/documents/9255e.pdf (Froelich, 1995, Equation 6)

$$Q_p = 40.1 V_w^{0.295} H_w^{1.24}$$

Where: Qp = dam break peak discharge (cfs)

V_w = Discharge Volume (acre-feet)

H_w = Height of water above breach elevation (ft)

V_w: 3.4 acre-feet H_w: 5 feet

Q_p: 423.3 cfs

Attenuation of Discharge at distance of 1.4 miles = 50%

Attenuated Qp: 211.7 cfs



ATTACHMENT I of the Re-Cir. IS/MND

100-Year Flood Level in Natural Stream

Job: 3rd Avenue

No.: 10-114

Date 9/12/2016

by: CMK

Rational Method to Estimate Storm Runoff (page 20-13)

Qp=CIAd

Reference: Civil Engineering Reference Manual

Area, A_d (acres): 720 C (Appendix 20.A): 0.5

I (rainfall intensity): from SM County Map

Storm Frequency: 100 years

Time of Concentration, tc tc=Lo/vel

10300 feet, longest flow distance in watershed 800 Elev. Change: feet Slope: 7.8 2.5 vel.: ft/sec (from Fig 20.4, page 20-4) 4120.0 t_c: minutes 68.7 hours Intensity, from NOAA Atlas 14 0.33 (for 24 hours)

Q_p= 118.80 ft³/sec = 53182.01 gal/min

Flow Quantities

Q=vA=(1.49/n)AR^{2/3}(S).5

Eq. 19.13b, page 19-4

n: 0.06

Elev., water surface: 45
A: 41.51
P: 19.07
R: 2.18
S: 0.02

Manning roughness coefficient, from Appendix 19.A from cross section on site plan, iterate until flows equate SF wetted perimeter for area above Hydraulic Radius, A/P Slope of stream

Q= 244.85 ft³/sec

Table Data:

Elev.	Area	Р	Q
45	5.62	10.17	13
46	14.40	11.54	59
47	26.36	15.30	133
48	41.51	19.07	245
49	59.59	22.79	397



CALIFORNIA COASTAL COMMISSION

NORTH CENTRAL COAST DISTRICT OFFICE 45 FREMONT STREET, SUITE 2000 SAN FRANCISCO, CA 94105 PHONE: (415) 904-5260 FAX. (415) 904-5400 WEB: WWW.COASTAL.CA.GOV



May 24, 2016

Dennis Aguirre San Mateo County Planning and Building Department 455 County Center Redwood City, CA 94063

RE: Notice of Intent to Adopt a Negative Declaration; and PLN2015-00152 (Love) -3rd Avenue, Miramar, San Mateo County

Dear Mr. Aguirre,

We received the County staff report for certification of a Mitigated Negative Declaration (MND) and consideration of a Coastal Development Permit and Design Review to allow construction of a new 1,724 sq.-ft., two-story, single-family residence, plus a 400-sq.-ft. attached two-car garage, and a 551-sq.-ft. second unit on an existing 6,150-sq.-ft. legal, parcel in Miramar. One dead Monterey pine tree would also be removed as part of the proposed project. The subject parcel is undeveloped and located on 3rd Avenue in Miramar, San Mateo County.

The Notice of Intent (NOI) to adopt an MND, Attachment E of the staff report, indicates that public comments are due May 24, 2016, as the public review period for the environmental document is May 4 –May 24, 2016 (20 days). Please note that Commission staff did not receive the NOI to Adopt the MND until May 20, 2016, as part of the County staff report and as such had only five calendar days (including Saturday and Sunday) to review the document and submit comments. We respectfully request that Coastal Commission staff be included on the County's circulation list for review of future CEQA documents (including NOIs), as applicable, for development projects under the County's review. We appreciate the opportunity to provide you with our comments below and ask that you share them with the Planning Commission.

The staff report (on page 10) states that Commission staff did not forward a response to County staff's referral for this project. Please note that we received the County project referral on June 11, 2015 and provided comments to the County in our letter dated June 17, 2015, which was the specified deadline to submit comments.

Aesthetics

The discussion on page 4 of the MND states that with mitigation the project would protect the creek and associated vegetation. This discussion should specifically address how the project will protect visual resources in the area consistent with LCP requirements.

Biological Resources

Section 4.a., Mitigation Measures 2 and 3 appear to contradict each other. Measure 2 requires that the project shall be initiated only during the non-nesting season. Mitigation Measure 3

Dennis Aguirre, San Mateo County PLN2015-00152 (Love) May 23, 2016

requires the applicant submit a pre-construction nesting survey if the project is initiated during the nesting season. These mitigation measures should be modified by either including a qualifier in Measure 2 that requires the applicant submit a written request and obtain approval if for some unforeseen reason it is necessary to initiate the project during the nesting season; or completely eliminate Measure 3.

The proposed project site is in proximity to Arroyo de en Medio Creek. Although Section 4.f. of the MND states that the project does not involve vegetation removal and will be located a minimum of 30 feet from the riparian vegetation as required by the LCP, the discussion does not fully respond to the question posed in the MND. Please provide information regarding whether or not the proposed project would conflict with the provisions of an adopted Habitat Conservation Plan, or Natural Conservation Community Plan for this area. Please provide this information.

The Landscape Plan includes *Thunbergia gregorii*, *Vinca major*, and *Agapanthus orientalis* which are non-native species. We recommend the County require the applicant use only native plant species for the Landscape Plan plant species palette.

Geologic Hazard

The geotechnical study (Attachment C) was prepared by Sigma Prime over six years ago (in April 2010). The analysis, conclusions, and recommendations provided in the report were based on site conditions at that time. We suggest that the applicant confirm that this report is still applicable and that geotechnical engineering principals and recommendations that were acceptable in 2010 are still currently accepted.

The issue of the Arroyo de en Medio Creek channel potentially re-aligning itself should be discussed with respect to how and where the structure is sited on the parcel.

Please feel free to contact me regarding these comments. You can reach me by telephone at 415-904-5260; in writing at the address listed in the letter head; or via e-mail at rananda@coastal.ca.gov.

Román I Andreda

Renée T. Ananda

Coastal Program Analyst

CC: Camille Leung, San Mateo County Planning and Building Department

Lisa Ketcham, Mid-Coast Community Council Lennie Roberts, Committee for Green Foothills


وي بالمنافق المنافقة المعالم المنافق المنافقة المنافقة المنافقة المنافقة المنافقة المنافقة المنافقة المنافقة ا

CALIFORNIA COASTAL COMMISSION

NORTH CENTRAL COAST DISTRICT OFFICE 45 FREMONT STREET, SUITE 2000 SAN FRANCISCO, CA 94105 PHONE: (415) 904-5260 FAX: (415) 904-5400 WEB: WWW.COASTAL.CA.GOV

August 31, 2016

Dennis Aguirre San Mateo County Planning and Building Department 455 County Center Redwood City, CA 94063



RE: Notice of Intent to Adopt a Negative Declaration; and PLN2015-00152 (Love) -3rd Avenue, Miramar, San Mateo County

Dear Mr. Aguirre,

The Planning Commission continued this item from its May 25, 2016 hearing to a "date uncertain" so as to allow additional time for the applicant to submit an Archaeological Resources Report and to address public comments regarding geological and flooding concerns. The issues of concern include the proposed development's proximity to Arroyo de en Medio Creek. This letter serves as a follow-up to written comments we provided to you in June 2015 and May 2016 (see attachments) regarding the above-referenced planning case.

Commission staff had the opportunity to visit the site in addition to reviewing the Sigma Prime Geosciences, Inc., 2010 geotechnical report, *Geotechnical Study, Vella Property, 3rd Avenue, APN 048-042-280, Miramar, California*, dated 21 April 2010. We are providing you with specific comments, based upon our review, with respect to geologic hazards.

Geologic Hazard

The soils would be subject to strong ground motion (amplification) during a major earthquake. Seismic design parameters for use in foundation and structure design are included in the geotechnical report. We suggest that these recommendations be reviewed to make sure they conform to current building standards.

Given the high groundwater levels encountered in the borings conducted by Sigma Prime and the proximity to Arroyo de en Medio creek, the soils would be subject to liquefaction in a major earthquake. Mitigation measures for liquefaction should be part of the proposed development. Similarly, lateral spread associated with liquefaction is to be expected against the free face of the channel of the creek and/or the (mostly) fill slope on the northwestern side of the parcel. Mitigation measures for lateral spread should be part of the project.

The subject parcel is likely to be flooded during extreme rainfall events because it is located within the floodplain of the creek. We recommend that the Civil Engineer for the proposed project review the FEMA FIRM for the area to determine if the base flood elevation has been mapped and to design the finished floor elevation accordingly. If the FIRM does not provide a base flood elevation for the site, hydrodynamic modeling to establish that elevation might be

Dennis Aguirre, San Mateo County PLN2015-00152 (Love) — — — August 31, 2016

appropriate. The channel of the creek is likely to migrate and or avulse over the expected economic life of the development, therefore, the possibility of erosion and scour should be considered for design elements of the foundation elements.

The geotechnical study was prepared by Sigma Prime over six years ago, as we previously mentioned, (in our May 24, 2016 letter). The analysis, conclusions, and recommendations provided in the report were based on site conditions at that time. We recommend that, at a minimum, the Applicant conduct a reconnaissance review (that includes a site visit) to determine whether the conclusions and recommendations in the geotechnical report remain valid.

Please feel free to contact me regarding these comments. You can reach me by telephone at 415-904-5260; in writing at the address listed in the letter head; or via e-mail at rananda@coastal.ca.gov.

Sincerely,

Renée T. Ananda

Coastal Program Analyst

Attachments

CC: Camille Leung, San Mateo County Planning and Building Department Lisa Ketcham, Mid-Coast Community Council

Lennie Roberts, Committee for Green Foothills

1 Aranda

Midcoast Community Council

An elected Advisory Council to the San Mateo County Board of Supervisors representing Montara, Moss Beach, El Granada, Princeton, and Miramar P.O. Box 248, Moss Beach, CA 94038-0248 - www.MidcoastCommunityCouncil.org

Chris Johnson Lisa Ketcham Dan Haggerty Erin Deinzer Dave Olson Laura Stein Claire Toutant

Chair Vice-Chair Secretary Treasurer

Date: June 8, 2016

To: Dennis Aguirre, Project Planner

Cc: SMC Planning Commission

Camille Leung, SMC Planning Dept

Renée Ananda, CA Coastal Commission staff

From: Midcoast Community Council/ Chris Johnson, Chair

Subject: PLN2015-00152, new single family dwelling & 2nd unit at 3rd Ave, Miramar

The Midcoast Community Council (MCC) first became aware of the May 25, 2016, Planning Commission staff report and Mitigated Negative Declaration (NegDec) for this project when it was published online May 18, leaving inadequate time for the Council to consider and submit comments for that hearing.

Whenever a NegDec for a Midcoast project is released for public review, please notify the MCC at midcoastcommunitycouncil@gmail.com with a link to the documents. Whenever a staff report states that the MCC was notified of a public hearing, please verify that notice actually was sent and in a timely manner, either by mail or email. Any statement in this or other staff reports that the MCC was notified is unwarranted if the MCC must depend solely on publicly posted agendas.

Our concern with this project focuses on the portion of the house located below the bank of Arroyo de en Medio. Although recent development has been permitted increasingly close to Medio creek, this house is the first to be proposed for development down within the floodplain of the arroyo where the creek channel naturally shifts its alignment over time. Adequate setbacks must be maintained in order to allow for natural processes to occur without damage to structures.

The site plan for this project indicates a natural "grade break" which is proposed to be graded and a retaining wall added where the house is stepped down to its lower level. This "grade break", approximately 8 feet high, is the bank of Arroyo de en Medio. In the original 1907 subdivision the irregular parcel line meandering down Arroyo de en Medio indicates the location of the creek channel at that time when it was directly adjacent to the southwest corner of this parcel. Over the years the creek channel has moved and no longer coincides with the parcel lines.

The soil boring by Sigma Prime on the "lower bench" (within the arroyo) showed 11 feet of loose sand underlain by 9 feet of very stiff sandy clay, with groundwater encountered at 6.4 feet. The NegDec does not address the issue of a shifting creek channel within the loose sand of the arroyo where the house is proposed to be located.

The May 2016 Sigma Prime estimate of impacts of upstream dam failure considers the dam volume as negligible when spread out over the entire watershed. The NegDec does not address how the terrain of the watershed would channel all runoff into the arroyo, backing up the flow where Highway 1 blocks the ravine, with sustained full flow through the culvert onto the flood plain of the arroyo where the house is proposed.

The 2007 subdivision that created this parcel, and the one adjacent, used the creek channel alignment surveyed in 2006 to define a non-development zone for the two new parcels. In approving the subdivision there was no consideration of the historical movement of the creek channel within the floodplain of the arroyo. The bank of the arroyo is not even shown on the survey map. Given the additional constraint of providing access easement to the third parcel, it would seem this subdivision should have been limited to two parcels in order to provide adequate safe buildable area.

MCC recommends the house be redesigned to avoid location within the historical floodplain of Arroyo de en Medio in order to be consistent with the hazards policies of the Local Coastal Program.

Thank you for your consideration of these comments.









Owner/Applicant: Vella/Sempervivo/Love Attachment:









Owner/Applicant: Vella/Sempervivo/Love Attachment:








Owner/Applicant: Vella/Semprevivo/Love Attachment:





Owner/Applicant: Vella/Semprevivo/Love Attachment:









Owner/Applicant: Vella/Semprevivo/Love Attachment: I