COUNTY OF SAN MATEO PLANNING AND BUILDING DEPARTMENT

DATE: May 24, 2017

TO: Planning Commission

FROM: Planning Staff

SUBJECT: <u>EXECUTIVE SUMMARY</u>: Consideration of (1) a General Plan Map Amendment changing the land use designation of a portion of one parcel from Multi-Family Residential to Commercial Mixed-Use and (2) a Zoning Map Amendment to rezone same from R-2/S-50 to C-2/S-1 to allow construction of a 20-space parking lot. The project is located at 3295 El Camino Real in the unincorporated North Fair Oaks area of San Mateo County.

> County File Number: PLN 2015-00512 (Brogno/Darrck Pearl Investments LLC)

PROPOSAL

The applicant is requesting approval to amend the Zoning and General Plan maps, to rezone a portion of a 22,696 sq. ft. parcel currently zoned R-2/S-50 (Two-Family Residential) and C-2/S-1 (General Commercial) located at 3295 El Camino Real. The parcel is split zoned with the commercial portion abutting El Camino Real and the residential portion facing Amherst Avenue. The commercial portion was previously used for retail and is currently being renovated to an office building and the residential portion is undeveloped but has historically been used as a parking lot serving the commercial use. The use of the residentially zoned portion as a parking lot is unauthorized because of its current zoning designation; the applicant proposes the rezone to remedy this situation.

The map amendments are proposed to allow construction of a 20-space parking lot and 10-space bicycle parking area to serve the existing 10,900 sq. ft. office building which currently has insufficient off-street parking which is a legal non-conforming situation. Minimum site grading is proposed for parking lot construction. Two significant trees are proposed for removal and three significant trees will remain and are incorporated into the parking lot design.

RECOMMENDATION

- 1. Recommend to the Board of Supervisors that it approve the proposed General Plan Land Use Map Amendment and Zoning Map Amendment, and adopt the Mitigated Negative Declaration by adopting the required findings and conditions of approval.
- 2. Recommend to the Board of Supervisors that it adopt a resolution to amend the San Mateo County General Plan Land Use Map to change the land use designation of a portion of one parcel from "Multi-Family Residential" to "Commercial Mixed Use," in the unincorporated North Fair Oaks area.
- 3. Recommend to the Board of Supervisors that it adopt an ordinance amending Chapter 2 of Division VI of the San Mateo County Ordinance Code (Zoning Annex) to revise the Zoning Maps, Appendix A, to change the zoning of a portion of one parcel from "R-2/S-50" to "C-2/S-1," in the unincorporated North Fair Oaks area.

SUMMARY

<u>General Plan</u>: The rezone and development are consistent with General Plan Visual Quality, Urban Land Use, and Transportation polices. Ten secure bicycle spaces are proposed to serve the existing commercial building and the construction of the 20-space parking lot is compliant with policies regulating minimum on-site parking needed for the existing commercial building which currently does not have any on-site parking. The parking lot will utilize permeable pavers, wood fence screening, and bioretention areas.

<u>North Fair Oaks Community Plan</u>: The North Fair Oaks Community Plan encourages mixed-used development along major commercial corridors and the redevelopment of underutilized and vacant land. Rezoning of the rear portion of the parcel will serve to encourage mixed use development if proposed in the future. The Plan also identifies rezoning as a method to overcoming potential development barriers.

<u>Zoning Regulations</u>: The rezone will correct a split-zoned parcel into one zone and general plan designation. The proposed C-2 District allows office uses and mixed-use residential at a greater density compared to the existing two-family residential zoning district, subject to Use Permit approval. Both existing and future development is capable of meeting the proposed development standards of the C-2/S-1 District.

<u>Major Development Pre-Application Workshop and North Fair Oaks Community County</u> <u>Meeting</u>: As a requirement for land use designation change and rezoning proposals, a public workshop was held during the January 28, 2016, North Fair Oaks Community Council meeting. The major concerns expressed from the public at the workshop centered on the loss of residentially zoned property, the encroachment of commercial uses into residential areas, and parking and traffic impacts to residents. However, as discussed in the report, the change in use at the existing commercial building from commercial retail to commercial office creates a less intensive use of the property, thus eliminating the volume of commercial vehicle traffic generated from retail operations. Additionally, as discussed in greater detail in the report, the subject parcels have historically been held in common, with the vacant parcel used informally for parking.

Environmental Review: A Mitigated Negative Declaration was circulated for the project. No comments were received.

COUNTY OF SAN MATEO PLANNING AND BUILDING DEPARTMENT

DATE: May 24, 2017

TO: Planning Commission

FROM: Planning Staff

SUBJECT: Consideration of (1) a General Plan Map Amendment changing the land use designation of a portion of one parcel from Multi-Family Residential to Commercial Mixed-Use and (2) a Zoning Map Amendment to rezone same from R-2/S-50 to C-2/S-1 to allow construction of a 20-space parking lot. The project is located at 3295 El Camino Real in the unincorporated North Fair Oaks area of San Mateo County.

County File Number: PLN 2015-00512 (Brogno/Darrck Pearl Investments LLC)

PROPOSAL

The applicant is requesting approval to amend the Zoning and General Plan maps, to rezone a portion of a 22,696 sq. ft. parcel currently zoned R-2/S-50 (Two-Family Residential) and C-2/S-1 (General Commercial) located at 3295 EI Camino Real. The parcel is split zoned with the commercial portion abutting EI Camino Real and the residential portion facing Amherst Avenue. The commercial portion is developed with an office building and the residential portion is undeveloped but has historically been used as a parking lot serving the commercial use. The use of the residentially zoned portion as a parking lot is unauthorized use because of its current residential zoning designation; the applicant proposes the rezone to remedy this situation.

The map amendments are proposed to allow construction of a 20-space parking lot and 10-space bicycle parking area to serve the existing 10,900 sq. ft. office building which currently has insufficient off-street parking which is a legal con-conforming situation. Minimum site grading is proposed for parking lot construction. A total of five significant trees are located within the parking lot footprint. Two trees are proposed for removal (one 28 inch and 30 inch dbh codominant trunk redwood; one 14.8-inch dbh Valley oak) and three trees will remain and have been incorporated into the parking lot design (44.9-inch dbh, 31.9-inch dbh, and 25.7-inch dbh Coast live oaks). The parking lot will be constructed using permeable pavers and concrete. Additionally, the proposal includes a trash enclosure with a wood fence and security gate around the parking lot perimeter.

RECOMMENDATION

- 1. Recommend to the Board of Supervisors that it approve the proposed General Plan Land Use Map Amendment and Zoning Map Amendment, and adopt the Mitigated Negative Declaration by adopting the required findings and conditions of approval.
- 2. Recommend to the Board of Supervisors that it adopt a resolution to amend the San Mateo County General Plan Land Use Map to change the land use designation of a portion of one parcel from "Multi-Family Residential" to "Commercial Mixed Use," in the unincorporated North Fair Oaks area.
- 3. Recommend to the Board of Supervisors that it adopt an ordinance amending chapter 2 of Division VI of the San Mateo County Ordinance Code (Zoning Annex) to revise the Zoning Maps, Appendix A, to change the zoning of a portion of one parcel from "R-2/S-50" to "C-2/S-1," in the unincorporated North Fair Oaks area.

BACKGROUND

Report Prepared By: Bryan R. Albini, Project Planner, Telephone 650/363-1807

Applicant: Ken Brogno

Owner: Darcck Pearl Investments, LLC

Location: 3295 El Camino Real, Redwood City

APNs: 060-281-210 (undeveloped portion), 060-281-220 (developed portion); parcels merged and constitute one legal parcel.

Size: Total parcel size: 22,696 sq. ft. (10,700 sq. ft. to be rezoned)

Existing Zoning: R-2/S-50 (Two-Family Residential/5,000 sq. ft. lot minimum); C-2/S-1 (General Commercial Districts/5,000 sq. ft. lot minimum).

General Plan Designation: Multi-Family Residential (24-60 dwelling units/acre); Commercial Mixed Uses (80 dwelling units/acre).

Sphere-of-Influence: City of Redwood City.

Existing Land Use: Undeveloped (historical parking lot) and commercial building.

Water Supply: Existing California Water Service Company service.

Sewage Disposal: Existing Fair Oaks Sewer District service.

Flood Zone: Flood Zone X (area of minimal flooding) pursuant to FEMA Community Panel 06081C0304E, effective October 16, 2012.

Environmental Evaluation: Initial Study and Mitigated Negative Declaration issued with a public review period between August 15, 2016 and September 6, 2016. No comments were received.

Setting: The undeveloped portion of the parcel has a relatively flat topography with five significant trees within the property. This portion of the property has historically been used as a parking lot serving the adjacent commercial building. The surrounding parcels within the immediate vicinity of the subject parcel are zoned C-1/S-1 (Neighborhood Business District), C-2/S-1(General Commercial District), P (Parking District), and R-2/S-50 (Multi-Family Residential). Commercial and Parking (C-1/S-1 and P) zones abut the northwestern boundary, while the C-2/S-1 zone fronts El Camino Real along the subject parcel's southwestern boundary. The majority of the parcels along Amherst Avenue are within the R-2/S-50 zone. The subject parcel abuts commercial and multiple-family residential development. Refer to Attachment D for the surrounding zoning districts.

Major Development Pre-Application Meeting: A public meeting was held on January 28, 2016 at the North Fair Oaks Community Council Meeting (NFOCC). The item was continued to the August 25, 2016 NFOCC meeting where the Council recommended denial of the project. Refer to Section B, below for further discussion.

Chronology:

Date		Action
November 9, 2015	-	Applicant submits application to the Planning Department.
January 28, 2016	-	Planning staff facilitates a neighborhood public workshop, pursuant to Section 6415 of the San Mateo County Zoning Regulations, requiring such action for major applications to allow neighbors and other interested parties to provide the applicant relevant input prior to final project submittal. This workshop was held in conjunction with the NFOCC public meeting.
July 28, 2016	-	Applicant revises the parking lot design based on feedback from staff and the public present at the NFOCC meeting in January. The Council requested a continuance to allow for additional neighborhood feedback.
August 16, 2016	-	An Initial Study and Mitigated Negative Declaration was prepared and circulated as required by CEQA. No comments were received.

August 25, 2016	-	The NFOCC again considered the revised project but voted to not recommend approval of the project proposal.
September 10, 2016	-	Applicant meeting with concerned neighbors about project proposal and tree removal. Staff was not present at this meeting.
March 31, 2017	-	Notice of Merger filed with County Recorder's office for APNs 060-281-210 & 060-281-220 (Document # 2017-028747).
May 24, 2017	-	Planning Commission Meeting.

DISCUSSION

- A. <u>KEY ISSUES</u>
 - 1. Compliance with the General Plan

The project complies with the applicable General Plan polices as discussed below.

a. Visual Quality

Policy 4.15 (*Appearance of New Development*) regulates development to promote and enhance good design, site relationships and other aesthetic considerations.

The project is located within a residential and commercially developed block. Residential development abuts the northeast property line with the neighborhood consisting of both one- and two-story residences. Commercial development to the east consists of a large supermarket, gas station, and laundromat businesses ranging from one- and twostory heights. Mature vegetation is found along the residential street (Amherst) and along the El Camino Real corridor. The overall design of the parking lot will retain and incorporate the three existing oak trees, utilize vegetated areas as part of the landscape drainage design, and incorporate pervious materials to reduce runoff. As conditioned, the project is required to comply with the San Mateo Countywide Water Pollution Prevention Program which identifies low impact development design measures to minimize impervious surface areas and incorporate landscaping and pervious materials as a way to reduce and treat parking lot runoff. A 6-foot tall wood fence with matching sliding wooden gates, typical of fencing found within residential areas, is proposed along the northeast and southeast property line for security (to minimize loitering and use of the lot after

business hours) as well as to provide screening to the residential properties to minimize the visual impacts of the parking lot and reduce light and glare from cars onto adjacent residences. The parking lot has been designed to incorporate a trash enclosure in the center of the lot to reduce potential noise and odor impacts to the residential neighbors. As conditioned and proposed, the project conforms to this policy.

Policy 4.29 (*Trees and Vegetation*) identifies the preservation of trees and natural vegetation except where removal is required for approved development or safety, to replace vegetation and trees removed during construction wherever possible using native plant materials or vegetation compatible with the surrounding vegetation, climate, soil, ecological characteristics of the region and acceptable to the California Department of Forestry, and to provide special protection to large and native trees.

The arborist report has identified three large native oaks and one imported redwood within the property (a fourth large native oak was removed under the approved tree removal permit PLN 2016-00414 due to truck decay and resulting instability). Of the remaining trees, the smaller Valley oak (14.8-inch dbh) and the redwood (28-30-inch dbh) are proposed for removal and were found to both have poor form. The redwood tree has been topped in the past and is suppressed with a poor crotch. The smaller Valley oak has included bark, very poor crotch, and a long swollen seam extending to the ground. The arborist has identified this oak as a hazard. The parking lot design will require the removal of these two trees but will retain the larger Coast live oaks. Tree protection measures, including hand digging, irrigation, and fencing are recommended conditions of approval based on the arborist report to ensure construction will not adversely impact the health of the remaining trees in conformance with this policy.

b. Urban Land Use

Policy 8.16 (*Commercial Land Use Compatibility*) ensures that commercial development is compatible with the adjacent land uses and supports a mixture of commercial activity with appropriate service-oriented land uses. Policy 8.31 (*Mixed Use*) encourages development which contains a combination of land uses (mixed-use development), particularly commercial and residential development along major transportation corridors.

Parcels adjacent to the subject property are designated either Commercial Mixed Use or Multi-Family Residential. Both land use designations provide for medium to high density residential uses in addition to the commercial uses allowed under the Commercial Mixed-Use designation (e.g., regionally-oriented commercial and institutional uses). Re-designation of the Multi-Family Residential portion of the property to Commercial Mixed Use provides an opportunity for greater overall land utilization of the existing office use given the proposed development of the vacant portion of the property with a vehicle and bicycle parking lot to serve the existing office use. Re-designation of the parcel also serves to encourage future mixed-use development along the El Camino transportation corridor in accordance with Policy 8.31 should this parcel be redeveloped in the future.

Policy 8.18 (*Commercial Buffers*) requires buffering of commercial land uses when needed to protect contiguous residential uses, while maintaining connectivity and walkability and Policy 8.39 (*Height, Bulk, Setbacks*) regulates the height, bulk, and setback requirements in zoning districts in order to: (1) ensure that the size and scale of development is compatible with parcel size, (2) provide sufficient light and air in and around structures, (3) ensure that development of permitted densities is feasible, and (4) ensure public health and safety.

Parcel orientation places the front of the parcel along El Camino with the opposite parcel line designated as the rear (adjacent to the existing R-2/S-50 parcel along Amherst Street). The property line facing Amherst Street is the corner side and opposite that line is the interior side property boundary. Given this orientation, both commercial and residential buildings, should they be proposed in the future, are required to maintain at least a 6-foot and 20-foot setback, respectively, from the residentially zoned property located on Amherst, thereby providing a buffer to the adjacent residential land use. This parcel orientation also provides the greatest maximum setback from the neighboring residential use. Additionally, height, floor area ratio, and lot coverage maximums will ensure a compatible structure size and scale in relation to the subject parcel size as well as providing sufficient light and air in and around any buildings. Although the commercial development remains unchanged with the current development proposal (parking lot), re-designation of the vacant portion from residential to commercial will achieve a consistent density of development throughout the parcel. Building permit requirements and development standards will ensure the public's health and safety. Zoning development standards are discussed further in Section A.3., below.

Policy 8.40 (*Parking Requirements*) establishes minimum on-site parking requirements and parking development standards in order to: (1) accommodate the parking needs of the development, (2) provide convenient and safe access, (3) prevent congestion of public streets,

(4) establish orderly development patterns, and (5) discourage overreliance on auto travel to the exclusion of other travel modes.

Development on the proposed rezoned parcel, if approved, will provide a formal parking lot in an area that had been historically used as unpermitted parking. The existing commercial building is undergoing tenant improvements (BLD 2015-02351) to change the retail use to a commercial office use. The parking required for the proposed use under the County's parking regulations is one parking space for each 200 sq. ft. of designated office area, or 47 parking spaces. Under the previous use as commercial retail, the existing building would have required one parking space for every 160 sq. ft. of designated retail area requiring approximately 52 spaces. The change in use from retail to office results in fewer parking spaces required. The County's Zoning Regulations, Section 6118 (e), states that in the case where a change in use creates a need for an increase of less than five (5) off-street parking spaces, no additional parking facilities shall be required. Pursuant to this provision, the conversion of the building from retail to office use is permitted without the provision of additional parking. However, the proposed parking lot will improve the parking situation and is compliant with the applicable design standards including minimum stall and drive aisle dimensions, an orderly and identified ingress and egress, and the inclusion of bicycle parking in conformance with this policy.

c. <u>Transportation</u>

Policy 12.45 (*Bicycle Storage Facilities*) promotes the provision of bicycle lockers and other storage facilities at transit stops, schools, shopping areas and other activity centers. The project complies with the above policy by proposing 10 secure bicycle parking spaces for tenant and employee use within the fenced in parking area. The entrance and exit access gates will be closed and locked during the night to prevent vandalism and loitering.

2. Conformance with the North Fair Oaks Community Plan

The North Fair Oaks (NFO) Community Plan land use map designates the residential portion of the property as Multi-Family Residential and the commercial portion as Commercial Mixed-Use. The project is consistent with the NFO Community Plan as discussed below.

a. Land Use Designations (Chapter 2)

Goal 2.1 of the Land Use Designations chapter encourages mixed-use development along major commercial corridors to support a vibrant,

urban community that integrates a range of amenities in close proximity to surrounding residential neighborhoods. Re-designation of the residential portion of the property will allow for the construction of the parking lot to serve the existing commercial use and provide a greater opportunity to accommodate future mixed-use development to the land use densities identifies in the Community Plan, further discussed in Section A.3, below.

Goal 2.2 promotes revitalization through redevelopment of underutilized and vacant land in North Fair Oaks to create jobs and housing and support community and economic development. The parking lot development, should the project be approved, will serve the existing commercial building which is currently undergoing renovations changing the previous retail use to office space. Changing the land use designation to Commercial Mixed-Use will allow for the vehicle and bicycle parking lot development thereby supporting the economic development of the commercial use.

Policy 1F states to identify key parcels with development potential, and potential barriers to such development. Address these barriers through creative solutions (rezoning, parcel consolidation, and other) to attract private developers and encourage higher intensity infill development. The partial rezoning of the property would allow greater utilization of the existing office building on a major transportation corridor and create the conditions to construct the necessary off-street parking that would otherwise be required under the Commercial Mixed-Use land use designation.

b. <u>Circulation and Parking (Chapter 3)</u>

Policy 3B discusses providing safe, secure bicycle parking in commercial areas, along designated bike routes and transit corridors, and at parks and schools. Although El Camino Real currently does not have bicycle lanes, the route is mapped in the Community Plan for proposed on-street lanes (Class II or Class III). If approved, the project will allow for development of the parking lot and 10 space bicycle parking which could connect to the formal bicycle route along El Camino Real if it were developed in the future.

Goal 3.5 discusses improving the efficiency of the existing parking system, provide sufficient parking to support future development without creating significant excess supply, and reduce overall parking demand by leveraging diverse parking management strategies. Policy 5D identifies implementing the reduced parking standards presented in the Community Plan (1 space/400 sq. ft. for commercial retail/office uses). The existing commercial building does not have any off-street parking and rezoning the rear portion of the parcel would allow for the proposed 20-space vehicle parking and 10-space bicycle parking lot, which is nearly in compliance with the required 27-spaces for office uses required by of the Commercial Mixed-Used designation. Should future development of the existing commercial building occur, the proposed parking lot would serve to support that development without creating a significant excess parking supply in compliance with Goal 3.5 of Policy 5D.

c. <u>Infrastructure (Chapter 4)</u>

Policy 3D discusses Low Impact Development standards that promote both treatment and storage of stormwater runoff through minimizing impervious surfaces and the preservation and creation of natural landscape features. As discussed in Section A.1.a, above, the project is subject to stormwater requirements and has incorporated pervious pavers and bioretention areas to treat and minimize stormwater runoff. As conditioned, the project is compliant with this policy as well as Policy 4D that requires implementation of mandated stormwater treatment control (C.3 requirements including a National Pollutant Discharge Elimination System permit and Operation and Maintenance Agreement to maintain the site design and treatment control measures).

d. Housing (Chapter 6)

Goal 6.2 states that modification to existing land use, zoning, and other regulations and ordinances applicable to North Fair Oaks will be needed to allow and encourage the densities and types of housing required to address current and future housing needs. Re-designation of the rear portion of the parcel from Multi-Family Residential to Commercial Mixed-Use will increase the potential number of residential units that can be built in the future for the parcel overall. As currently designated and zoned, the maximum residential units allowed within the commercially zoned portion of the property is 23 units; the residentially zoned portion has a maximum of two residential units. Without taking into consideration development standards (e.g., setbacks, lot coverage, etc.) that may reduce the actual number of units physically possible on the parcel, the maximum number of residential units given the current land use designation and zoning is 25 units. With the proposed land use designation and zoning, the maximum number of residential units is 45, again without taking into consideration development standards. The increased number of units resulting from the rezone, if approved, is consistent with Policy 2A which promotes additional multi-family housing by encouraging and permitting increased densities in mixed-used developments in

selected areas. The increased density though the proposed rezone is also consistent with Goal 6.2 in that future housing development, were that to be proposed, could be achieved at a greater density along the major transportation corridor.

3. <u>Compliance with the Zoning Regulations</u>

a. <u>Development Standards</u>

The 22,696 sq. ft. parcel is compliant with the proposed C-2/S-1 rezone regarding minimum parcel size requirements, maximum height, and lot coverage. Future development on the parcel is capable of meeting development standard requirements.

The following table is a comparative analysis of the existing development standards that govern the residential portion of the subject parcel under the R-2/S-50 versus C-2/S-1 zoning district and the standards of the NFO Commercial Mixed-Use land use designation current adopted. Where development standards conflict, the more restrictive standard applies.

	SMC Zon	ing Regulatio	North Fair Oaks Community Plan (2011)	
Development Standard	R-2/S-50	C-2/S-1		СМО
	Residential Uses (Section 6300.12)	Commercial Uses (Section 6252)	Residential Uses (Section 6300)	Commercial/Residential Mixed- Use
Minimum Parcel Size	5,000 sq. ft.	5,000 sq. ft.	5,000 sq. ft.	N/A
Minimum Front Setback	20 ft.	0 ft.	20 ft.	N/A
Minimum Rear Setback	20 ft.	6 ft.	20 ft.	N/A
Minimum Street Side Setback	10 ft.	0	10 ft.	N/A
Minimum Interior Side Setback	5 ft.	0	5 ft.	N/A
Required Stepbacks	N/A	N/A	N/A	At 30' and above ¹
Max. Bldg. Height	28 ft.	36 ft.	36 ft.	Residential: 50' Commercial: 60' Institutional 60' Industrial: 40' Mixed-Use: 60'
Max. Lot Coverage	50% (11,348 sq. ft.)	50% (11,348 sq. ft.)	50% (11,348 sq. ft.)	N/A
Floor Area Ratio	45% (10,213 sq. ft.)	See CMU	See CMU	Residential: 0 Commercial: 150% Institutional: 100% Industrial: 75% Mixed-Use: 200%
Density of Residential Development ²	2 Residential Units	N/A	45 Residential Units	Residential: 80 dwelling units/acre Mixed Use: 80 dwelling units/acre

¹ The North Fair Oaks Community Plan identifies stepbacks to reduce the impact of a building's massing by stepping back upper floors. In this plan area, stepbacks will be required at the point a building reaches 30' in height. Stepback standards will be defined once the CMU-1 Zoning District is approved by the Board of Supervisors at a date in the future.

² Density of Residential Development assumes the maximum number of units based on the parcel size and the S-1 Development Standard that calculates density at a rate of 500 sq. ft. per dwelling unit or on the maximum allowable in the CMU land use designation. This calculation does not take into consideration setbacks, lot coverage, maximum building height, parking requirements or the use of the first floor for commercial uses which could reduce the number of units possible.

b. Land Uses

The following table identifies the allowed uses for the current residential zoning district and the proposed commercial zoning district. The C-2 District identifies uses in addition to allowing uses of the C-1 zoning district; these additional uses are also included in the table below.

Should the rezone be approved, the uses allowed within the C-2 and C-1 zoning district would become applicable. If the rezone is denied, then the uses allowed in the R-2 column remain applicable to the rear portion of the parcel.

Uses List Comparison				
Existing Zoning District: R-2/S-50	Proposed Zoning District: C-2/S-1			
One-family dwellings	Residential uses, subject to Use Permit			
Two-family dwellings	Hospitals, rest homes, clinics, subject to Use Permit			
Public parks and public playgrounds	Philanthropic and charitable institutions, subject to Use Permit			
Crop and tree farming and truck gardening	Automobile courts, subject to Use Permit			
Home occupations	Large collection facilities for recyclable materials, subject to Use Permit			
Residential accessory buildings	Commercial uses: grocery, restaurant, offices, pet sales/grooming, laundries, printing shops, wholesale business, etc.			
In association with a dwelling: keeping of pets, animal fanciers, domestic poultry	Uses requiring a Use Permit: bed and breakfast inns, trailer camps, roofing contractor's establishments, etc.			
Large residential day care facilities, subject to permit	Additional uses allowed in the C-1 Zoning District, including but not limited to: banks, stores, business/professional offices, restaurants, pet sales/grooming establishments.			
Reverse vending machines at public facilities	Additional C-1 uses subject to Use Permit approval, including but not limited to: mortuaries, retail dry cleaning, veterinary hospitals, sale of used merchandise or vehicles, and non- chartered financial institutions.			

Small collection facilities for recyclable materials at public facilities	
Subject to a Use Permit: churches, schools, libraries, fire stations, golf courses, non-commercial clubs, nurseries and greenhouses (no retail sales), second dwelling units, keeping of confined animals	

4. <u>Conformity with the Parking Regulations</u>

Until a CMU Zoning District is adopted to implement the reduced parking standards contained in the NFO Community Plan, Zoning Regulations, Section 6119 governs parking by specifying the number of parking spaces required for each land use.

As calculated under Section 6119, at 1 space/200 sq. ft., the office use requires 47 parking spaces whereas the previous retail use, at 1 space/160 sq. ft. would have required approximately 52 spaces. As mentioned previously, Section 6118 (e) allows for a change in use without the addition of parking spaces, if the change necessitates less than five (5) additional spaces. The change in use from commercial retail to office requires fewer parking spaces under current parking regulations. If the project is approved, the anticipated parking lot will provide 20 parking spaces including one ADA (American with Disabilities Act) compliant space in addition to 10 spaces allotted for bicycle parking. The preliminary design of the parking lot retains the three trees located in the center of the residentially zoned portion. As discussed previously, the parking lot meets minimum design standards including stall and drive aisle dimensions and ADA compliant parking.

5. <u>Rezone and Potential Development</u>

Should the rezone not be approved, the residentially zoned property will continue to be designated for residential uses as identified in the Use List Comparison above and the parcel will remain split zoned.

Should the rezone be approved, and the proposed parking lot not be built, a landowner will have various options for development of the entire parcel including: 1) no changes to the current development, 2) enlargement of the existing development, 3) demolition of the existing development and construction of entirely new commercial or residential mixed-use development to the standards identified in the NFO Community Plan for Commercial Mixed-Use in conjunction with the allowed uses and standards of the C-2/S-1(where standards conflict the more restrictive standards apply). Residential mixed-use is subject to Use Permit approval under the C-2 district.

Future zoning development standards (e.g., stepbacks, setbacks, etc.) for this area of North Fair Oaks are pending and once adopted, this area would be rezoned in order to implement the new pending zoning district "CMU-1". At that time, the full use of the Commercial Mixed-Use land designation would become applicable such that a landowner may then construct development that is entirely commercial or institutional or mixed-use in addition to entirely residential or industrial, subject to applicable permits.

6. <u>Major Development Pre-Application Workshop and North Fair Oaks</u> <u>Community Council Meeting</u>

Pursuant to Section 6415.0. (*Major Development Pre-Application Procedures*) of the Zoning Regulations, staff conducted a Pre-Application Workshop in conjunction with the North Fair Oaks Community Council public meeting on January 28, 2016. The North Fair Oaks Community Council initially heard the project proposal for the project. After the public comment period, the Council Chair requested a continuance before they deliberated further because of insufficient noticing to the surrounding neighborhood and for feedback on possible impacts from the project to the residential areas.

During its August 25, 2016 meeting, the NFOCC heard staff's presentation of the project, along with a revised presentation from the applicant. Upon listening to public comment of the project, Council members wanted clarification on whether the amount of proposed parking was adequate given the square footage of the existing commercial building and existing parking standards for office uses, and whether an alternative to rezoning to C-2/Scould be proposed. The Council considered alternatives to the rezone by exploring whether the existing Parking Zoning District designation currently found along El Camino would be more appropriate to restrict the use to only parking. Staff explained that the North Fair Oaks Community Plan had identified this as one of many under-utilized/vacant parcels in the neighborhood. The new land use designations adopted in the plan encouraged mixed-use zoning, in place of previous single-use zones, such as parking. The Council members were informed that the project for consideration, was the project as submitted, and that revisions or modifications to the project would need to be proposed by the applicant. The Council voted unanimously to not recommend approval of the project to the Planning Commission out of concern for a loss of a residentially zoned parcel.

Public concerns regarding the rezone included: (1) the loss of residentially zoned property, (2) encroachment of commercial uses into residential areas, and (3) parking concerns for residents related to delivery vehicles.

Staff has determined that the project, as proposed and conditioned, furthers the policies and goals under the adopted North Fair Oaks Community Plan, a component of the County's General Plan. Allowing the land use and zoning designation of the undeveloped rear portion of the property to match the developed portion along El Camino Real, would allow greater use of the existing commercial building, while improving the existing parking non-conformity by accommodating parking spaces that are prohibited under the current residential zoning designation.

B. ENVIRONMENTAL REVIEW

An Initial Study was completed and a Negative Declaration posted in conformance with CEQA guidelines (see Attachment D). The public review period for this document was August 15, 2016 through September 6, 2016. As of the publication of this report, Staff has received no comments on the Negative Declaration.

C. REVIEWING AGENCIES

Building Department Department of Public Works Menlo Park Fire Protection District Fair Oaks Sewer District California Water Service San Mateo County Department of Housing North Fair Oaks Community Council City of Redwood City

ATTACHMENTS

- A. Recommended Findings to the Board of Supervisors
- B. Vicinity Map
- C. Project Plan
- D. Land Use/Zoning Change Comparison
- E. Initial Study and Mitigated Negative Declaration
- F. Photos
- G. Pre-Application Meeting Summary Letter March 7, 2016
- H. Notice of Merger March 31, 2017
- I. Draft Resolution and Ordinance

BRA:aow – BRABB0222_WAU.DOCX

County of San Mateo Planning and Building Department

RECOMMENDED FINDINGS AND CONDITIONS OF APPROVAL

Permit or Project File Number: PLN 2015-00512

Hearing Date: May 24, 2017

Prepared By: Bryan Albini Project Planner For Adoption By: Planning Commission

RECOMMENDED FINDINGS

Regarding the Environmental Review, Find:

- 1. That the Planning Commission does hereby find that this Mitigated Negative Declaration reflects the independent judgment of San Mateo County.
- 2. That the Mitigated Negative Declaration is complete, correct and adequate and prepared in accordance with the California Environmental Quality Act and applicable State and County Guidelines.
- 3. That, on the basis of the Initial Study, comments received hereto, and testimony presented and considered at the public hearing, there is no substantial evidence that the project will have a significant effect on the environment.
- 4. That the mitigation measures in the Mitigated Negative Declaration and agreed to by the applicant and placed as conditions on the project have been incorporated into the Mitigation Monitoring and Reporting Plan in conformance with California Public Resources Code Section 21081.6.

Regarding the General Plan Map Amendment, Find:

- 5. That the General Plan Land Use Map Amendment is compatible with adjacent land uses and will not be in conflict with the policies of the General Plan as discussed in this staff report.
- 6. That the Planning Commission recommends to the Board of Supervisors to adopt a resolution to amend the San Mateo County General Plan Land Use Map to change the land use designation of a portion of one parcel from "Multi-Family Residential" to "Commercial Mixed Use," in the unincorporated North Fair Oaks area.

Regarding the Zoning Map Amendment, Find:

- 7. That the proposed rezoning of the subject parcel meets the public necessity, convenience, and the general welfare of the community because the rezone will create a consistent zoning across the parcel, allow the construction of necessary off-street parking, and provide future opportunities to develop the parcel with mixed used development along a transportation corridor.
- 8. That the Planning Commission recommends to the Board of Supervisors that it adopt an ordinance amending Chapter 2 of Division VI of the San Mateo County Ordinance Code (Zoning Annex) to revise the Zoning Maps, Appendix A, to change the zoning of one parcel from "R-2/S-50" to "C-2/S-1," in the unincorporated North Fair Oaks area.

RECOMMENDED CONDITIONS OF APPROVAL

Current Planning Section

1. The approval applies only to the proposal as described in this report and materials submitted for review and approval by the Planning Commission on May 24, 2017. The Community Development Director may approve minor revisions or modifications to the project if they are found to be consistent with the intent of and in substantial conformance with this approval.

Mitigation Measures

- 2. <u>Mitigation Measure 1</u>: The applicant shall implement the following dust control measures during grading and construction activities:
 - a. Water all active construction and grading areas at least twice daily.
 - c. Cover all truck hauling soil, sand, and other loose materials or require all trucks to maintain at least two feet of freeboard.
 - d. Apply water two times daily, or apply (non-toxic) soil stabilizers on all unpaved access roads, parking areas and staging areas at the project site.
 - e. Sweep streets daily (with water sweepers) if visible soil material is carried onto adjacent public streets/roads.
 - f. Enclose, cover, water twice daily or apply (non-toxic) soil binders to exposed stockpiles (dirt, sand, etc.)
- 3. <u>Mitigation Measure 2</u>: Prior to commencement of the project, the applicant shall submit to the Planning Department for review and approval an erosion and drainage control plan that shows how the transport and discharge of soil and

pollutants from and within the project site shall be minimized. The plan shall be designed to minimize potential sources of sediment, control the amount of runoff and its ability to carry sediment by diverting incoming flows and impeding internally generated flows, and retain sediment that is picked up on the project site through the use of sediment-capturing devices. The plan shall also limit application, generation, and migration of toxic substances, ensure the proper storage and disposal of toxic materials, and apply nutrients at rates necessary to establish and maintain vegetation without causing significant nutrient runoff to surface waters. Said plan shall adhere to the San Mateo County Wide Stormwater Pollution Prevention Program "General Construction and Site Supervision Guidelines," including:

- a. Sequence construction to install sediment-capturing devices first, followed by runoff control measures and runoff conveyances. No construction activities shall begin until after all proposed measures are in place.
- b. Minimize the area of bare soil exposed at one time (phased grading).
- c. Clear only areas essential for project activities.
- d. Within five days of clearing or inactivity, stabilize bare soils through either non-vegetative BMPs (Best Management Practice), such as mulching, or vegetative erosion control methods such as seeding. Vegetative erosion control shall be established within two weeks of seeding/planting.
- e. Project site entrances shall be stabilized immediately after grading and frequently maintained to prevent erosion and control dust.
- f. Control wind-born dust through the installation of wind barriers such as hay bales and/or sprinkling.
- g. Soil and/or other construction-related material stockpiled on-site shall be placed a minimum of 200 feet from all wetlands and drain courses. Stockpiled soils shall be covered with tarps at all times of the year.
- h. Intercept runoff above disturbed slopes and convey it to a permanent channel or storm drains by using earth dikes, perimeter dikes or swales, or diversions. Use check dams where appropriate.
- i. Provide protection for runoff conveyance outlets by reducing flow velocity and dissipating flow energy.
- j. Install storm drain inlet protection that traps sediment before it enters any adjacent storm sewer systems. This barrier shall consist of filter fabric, straw bales, gravel, or sand bags.

- Install sediment traps/basins at outlets of diversions, channels, slope drains, or other runoff conveyances that discharge sediment-laden water.
 Sediment traps/basins shall be cleaned out when 50% full (by volume).
- I. Use silt fence and/or vegetated filter strips to trap sediment contained in sheet flow. The maximum drainage area to the fence should be 0.5-acre or less per 100 feet of fence. Silt fences shall be inspected regularly and sediment removed when it reaches 1/3 the fence height. Vegetated filter strips should have relatively flat slopes and be vegetated with erosion resistant species.
- m. Utilize coir fabric/netting on sloped graded areas to provide a reduction in water velocity, erosive areas, habitat protection, and topsoil stabilization.
- n. Throughout the construction period, the applicant shall conduct regular inspections of the condition and operational status of all structural BMPs required by the approved Erosion Control Plan.
- 4. <u>Mitigation Measure 3</u>: The applicant shall implement the following basic construction measures at all times:
 - a. Idling times shall be minimized either by shutting equipment off when not in use or reducing the maximum idling time to 5 minutes (as required by the California Airborne Toxic Control Measure Title13, Section 2485 of California Code of Regulations [CCR]). Clear signage shall be provided for construction workers at all access points.
 - b. All construction equipment shall be maintained and properly tuned in accordance with manufacturer's specifications. All equipment shall be checked by a certified visible emissions evaluator.
 - c. Post a publicly visible sign with the telephone number and person to contact at the lead agency regarding dust complaints. This person, or his/her designee, shall respond and take corrective action within 48 hours. The Air District's phone number shall also be visible to ensure compliance with applicable regulations.
- 5. <u>Mitigation Measure 4</u>: All grading and construction activities associated with the proposed project shall be limited to 7:00 a.m. to 6:00 p.m., Monday through Friday, and 9:00 a.m. to 5:00 p.m. on Saturday. Construction activities will be prohibited on Sunday and any nationally observed holiday. Noise levels produced by construction activities shall not exceed the 80-dBA level at any one moment.

Tree Protection

- 6. Tree protection zones should be established and maintained throughout the entire length of the project.
 - a. Fencing for the protection zones should be 4-foot orange plastic type fencing supported my metal stakes pounded into the ground. The support poles should be spaced no more than 10 feet apart on center.
 - b. The location for the protection fencing should be as close to the dripline as possible still allowing room for construction to safely continue.
 - c. Signs should be placed on fencing signifying "Tree Protection Zone Keep Out". No materials or equipment should be stored or cleaned inside the tree protection zones.
- 7. Trenching for irrigation, electrical, drainage or any other reason should be hand dug when beneath the driplines of protected trees. Hand digging and carefully laying pipes below or beside protected roots will dramatically reduce root loss of desired trees thus reducing trauma to the entire tree.
 - a. Trenches should be backfilled as soon as possible with native material and compacted to near its original level.
 - b. Trenches that must be left exposed for a period of time should also be covered with layers of burlap or straw wattle and kept moist. Plywood over the top of the trench will also help protect exposed roots below.
- 8. All tree protection must be in place prior to the start of any demolition. Demolition equipment will access the property from the existing driveway. If demolition equipment is to stray off the existing driveway, 6 inches of chips covered with steel plates or plywood will be installed beneath protected trees driplines.
- 9. Normal irrigation should be maintained throughout the entire length of the project. The native oaks should not require irrigation unless their root zones are traumatized. If root damage were to occur some irrigation may be required during the winter months depending on the seasonal rainfall. During the summer months the trees on this site should receive heavy flood type irrigation twice a month. During the fall and winter once a month should suffice. Mulching the root zone of protected trees will help the soil retain moisture, thus reducing water consumption.

Stormwater C.3 Conditions

10. The applicant shall prepare a Stormwater Management Plan (SWMP) that includes, at a minimum, exhibit(s) showing drainage areas and location of Low Impact Development (LID) treatment measures; project watershed; total project

site area and total area of land disturbed; total new and/or replaced impervious area; treatment measures and hydraulic sizing calculations; a listing of source control and site design measures to be implemented at the site; hydromodification management measures and calculations, if applicable; Natural Resources Conservation Service (NRCS) soil type; saturated hydraulic conductivity rate(s) at relevant locations or hydrologic soil type (A, B, C or D) and source of information; elevation of high seasonal groundwater table; a brief summary of how the project is complying with Provision C.3 of the Municipal Regional Permit (MRP); and detailed Maintenance Plan(s) for each site design, source control and treatment measure requiring maintenance.

- 11. Low Impact Development treatment measures to be shown on final improvement or grading plans shall not differ materially from the LID treatment measures presented on the project, approved on (to be determined), without written approval from the Planning Department.
- 12. Project shall comply with all requirements of the Municipal Regional Stormwater NPDES Permit Provision C.3. Please refer to the San Mateo Countywide Water Pollution Prevention Program's (SMCWPPP) C.3 Stormwater Technical Guidance Manual for assistance in implementing LID measures at the site: www.flowstobay.org/newdevelopment.
- 13. Treatment controls shall be designed and sized to treat runoff from the entire redevelopment project (including all existing, new, and/or replaced impervious areas) using flow or volume based sizing criteria specified in Provision C.3.d of the Municipal Regional Stormwater Permit.
- 14. Treatment controls shall be designed and sized to treat runoff from new and/or replaced impervious areas only.
- 15. Biotreatment measures (including bioretention areas, flow-through planters and non-proprietary tree well filters) shall be sized to treat runoff from 100% of the applicable drainage area (all impervious areas and applicable landscaped areas) using flow or volume based sizing criteria as described in the Provision C.3.d of the MRP, or using the simplified sizing method (4% rule of thumb), described in the C.3 Technical Guidance and based on the flow-based sizing criteria in Provision C.3.d.i.(2)(c).
- 16. Plant species used within the biotreatment measure area shall be consistent with Appendix A of the C.3 Technical Guidance.
- 17. Biotreatment soil mix for biotreatment measures shall have a minimum percolation rate of 5 inches per hour and a maximum percolation rate of 10 inches per hour, and shall be in conformance with Attachment L of the MRP, which is included in Appendix K of the C.3 Technical Guidance.

- 18. Design of biotreatment measures shall be consistent with technical guidance for the applicable type of biotreatment measure provided in Chapter 6 of the C.3 Technical Guidance.
- 19. Prior to the final of the building permit for the project, the property owner shall coordinate with the Project Planner to enter into an Operation and Maintenance Agreement (O&M Agreement) with the County (executed by the Community Development Director) to ensure long-term maintenance and servicing by the property owner of stormwater site design and treatment control measures according the approved Maintenance Plan(s), for the life of the project. The O&M Agreement shall provide County access to the property for inspection. The Maintenance Agreement(s) shall be recorded for the property.
- Property owner shall be responsible for conducting all servicing and maintenance as described and required by the treatment measure(s) Maintenance Plan(s). Maintenance of all site design and treatment control measures shall be the owner's responsibility.
- 21. The property owner is responsible for submitting an Annual Report accompanied by a review fee to the County by December 31 of each year, as required by the O&M Agreement. The property owner is also responsible for the payment of an inspection fee for County inspections of the stormwater facility, conducted as required by the NPDES Municipal Regional Permit.
- 22. Approved Maintenance Plan(s) shall be kept on-site and made readily available to maintenance crews. Maintenance Plan(s) shall be strictly adhered to. Site access shall be granted to representatives of the County, the San Mateo County Mosquito and Vector Control District, and the Water Board, at any time, for the sole purpose of performing operation and maintenance inspections of the installed stormwater treatment systems. A statement to that effect shall be made a part of the Maintenance Agreement recorded for the property.
- 23. Property owner shall be required to pay for all County inspections of installed stormwater treatment systems as required by the Regional Water Quality Control Board or the County.

Department of Public Works

24. Prior to the issuance of the Building permit or Planning permit (for Provision C3 Regulated Projects), the applicant shall have prepared, by a registered civil engineer, a drainage analysis of the proposed project and submit it to the Department of Public Works for review and approval. The drainage analysis shall consist of a written narrative and a plan. The flow of the stormwater onto, over, and off of the property shall be detailed on the plan and shall include adjacent lands as appropriate to clearly depict the pattern of flow. The analysis shall detail the measures necessary to certify adequate drainage. Post-development flows

and velocities shall not exceed those that existed in the pre-developed state. Recommended measures shall be designed and included in the improvement plans and submitted to the Department of Public Works for review and approval.

- 25. Prior to the issuance of the BLD permit or PLN permit (if applicable), the applicant shall submit a driveway "Plan and Profile", to the Department of Public Works, showing the driveway access to the parcel (garage slab) complying with County Standards for driveway slopes (not to exceed 20%) and to County Standards for driveways (at the property line) being the same elevation as the center of the access roadway. When appropriate, as determined by the Department of Public Works, this plan and profile shall be prepared from elevations and alignment shown on the roadway improvement plans. The driveway plan shall also include and show specific provisions and details for both the existing and the proposed drainage patterns and drainage facilities.
- 26. No proposed construction work within the County right-of-way shall begin until County requirements for the issuance of an encroachment permit, including review of the plans, have been met and an encroachment permit issued. Applicant shall contact a Department of Public Works Inspector 48 hours prior to commencing work in the right-of-way.
- 27. Prior to the issuance of the Building Permit, the applicant will be required to provide payment of "roadway mitigation fees" based on the square footage (assessable space) of the proposed building per Ordinance #3277.
- 28. The applicant shall install a new sidewalk along the property line from El Camino Real along Amherst (approximately 250 feet) in conformance with county standards.
- 29. The applicant shall submit hydrology and hydraulic calculations for stormwater detention (C-4.2).
- 30. The applicant shall revise the construction entrance from 3"-6" rock to 2"-3" rock (C-6).

Building Department

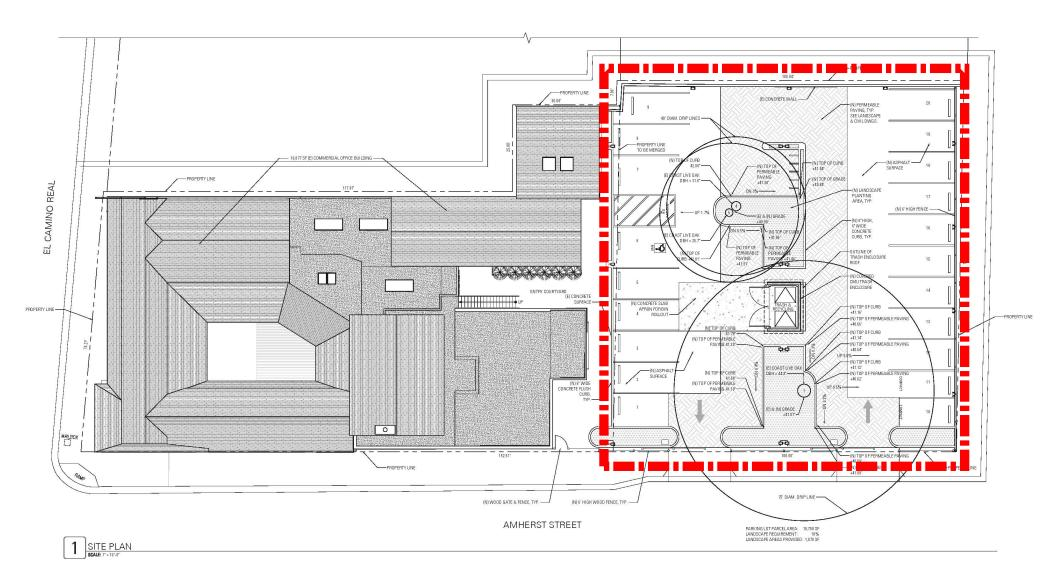
- 31. The applicant shall provide a designated parking space for any combination of low-emitting, fuel-efficient, and carpool/vanpool vehicle with at stall marked as required per CALGreen Section 5.106.5.2.
- 32. The applicant shall provide both long term and short term bicycle parking per CALGreen Section 5.106.4.

BRA:aow – BRABB0222_WAU.DOCX



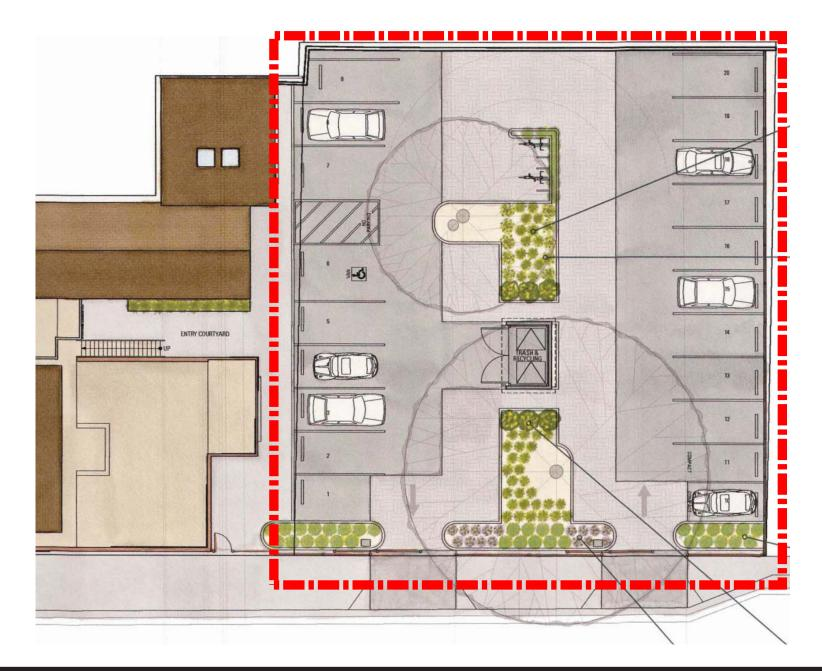
Owner/Applicant:

Attachment:



Owner/Applicant:

Attachment:



Owner/Applicant:

Attachment:

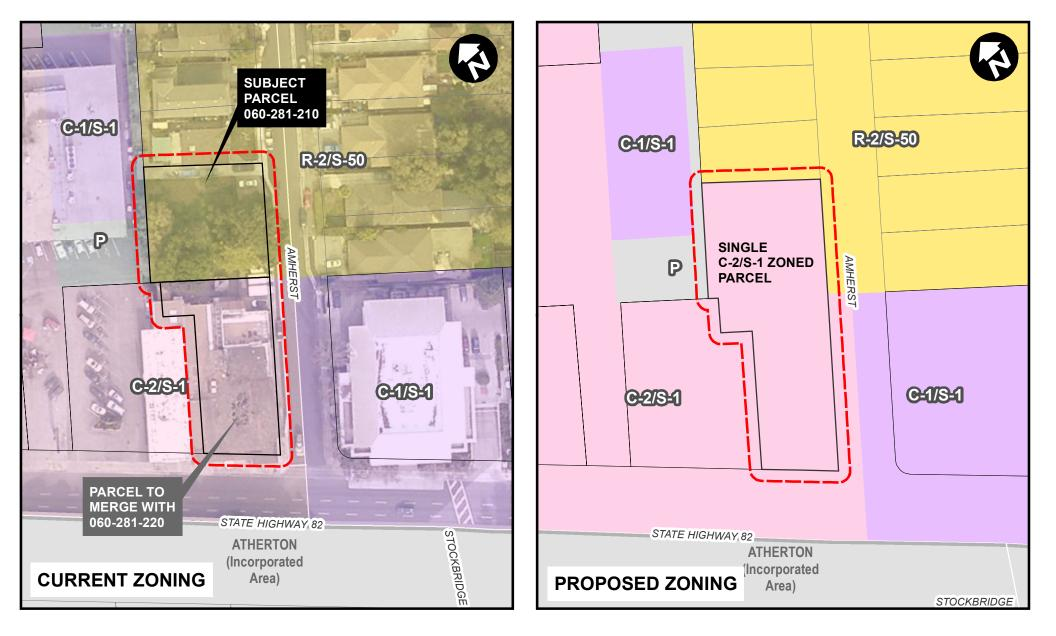


Owner/Applicant:

Attachment:



San Mateo County Planning Commission Meeting		
Attachment:		



San Mateo County Planning Commission Meeting		
Owner/Applicant:	Attachment:	
File Numbers:		

COUNTY OF SAN MATEO, PLANNING AND BUILDING DEPARTMENT

NOTICE OF INTENT TO ADOPT MITIGATED NEGATIVE DECLARATION **ATTACHMENT: E**

6

A notice, pursuant to the California Environmental Quality Act of 1970, as amended (Public Resources Code 21,000, et seq.), that the following project: <u>*Re-Zone, General Plan</u></u> <u><i>Amendment and Lot Merger*</u>, when adopted and implemented, will not have a significant impact on the environment.</u>

FILE NO.: PLN 2015-00512

OWNER: DARCCK PEARL INVESTMENTS LLC 2000 Broadway Street, Suite 150 Redwood City, CA 94063

APPLICANT: KEN BROGNO 101 Montgomery Street, Suite, #65 San Francisco, CA 94104 POSTING ONLY

AUG 16 2016 BESZ DE LA VEGA

ASSESSOR'S PARCEL NOS .: 068-281-220, 068-281-210

LOCATION: 3295 El Camino Real, Redwood City

PROJECT DESCRIPTION

Re-Zone the vacant parcel from Two-Family Residential District to General Commercial District and amend the General Plan designation from Multi-Family Residential to Commercial Mixed-Use for merger with the adjacent developed General Commercial District zoned parcel which is currently developed with an existing 10,877 sq. ft. office building, to allow for the construction of a 20-space surface parking lot. The newly merged lot will allow the development of a parking lot to serve the existing office building, which has insufficient off-street parking spaces for its current use. Removal of two significant trees (30 in. diameter Valley Oak and 28-38 in. diameter Redwood), upon arborist recommendation, and site grading proposed in conformance with county parking design criteria and stormwater detention requirements.

FINDINGS AND BASIS FOR A NEGATIVE DECLARATION

The Current Planning Section has reviewed the initial study for the project and, based upon substantial evidence in the record, finds that:

- 1. The project will not adversely affect water or air quality or increase noise levels substantially.
- 2. The project will not have adverse impacts on the flora or fauna of the area.
- 3. The project will not degrade the aesthetic quality of the area.
- 4. The project will not have adverse impacts on traffic or land use.
- 5. In addition, the project will not:

- a. Create impacts which have the potential to degrade the quality of the environment.
- b. Create impacts which achieve short-term to the disadvantage of long-term environmental goals.
- c. Create impacts for a project which are individually limited, but cumulatively considerable.
- d. Create environmental effects which will cause substantial adverse effects on human beings, either directly or indirectly.

The County of San Mateo has, therefore, determined that the environmental impact of the project is insignificant.

MITIGATION MEASURES included in the project to avoid potentially significant effects:

Mitigation Measure 1: The applicant shall implement the following dust control measures during grading and construction activities:

- (1) Water all active construction and grading areas at least twice daily.
- (2) Cover all truck hauling soil, sand, and other loose materials or require all trucks to maintain at least two feet of freeboard.
- (3) Apply water two times daily, or apply (non-toxic) soil stabilizers on all unpaved access roads, parking areas, and staging areas at the project site.
- (4) Sweep streets daily (with water sweepers) if visible soil material is carried onto adjacent public streets/roads.
- (5) Enclose, cover, water twice daily or apply (non-toxic) soil binders to exposed stockpiles (dirt, sand, etc.).

Mitigation Measure 2: Prior to commencement of the project, the applicant shall submit to the Planning Department for review and approval an erosion and drainage control plan that shows how the transport and discharge of soil and pollutants from and within the project site shall be minimized. The plan shall be designed to minimize potential sources of sediment, control the amount of runoff and its ability to carry sediment by diverting incoming flows and impeding internally generated flows, and retain sediment that is picked up on the project site through the use of sediment-capturing devices. The plan shall also limit application, generation, and migration of toxic substances, ensure the proper storage and disposal of toxic materials, and apply nutrients at rates necessary to establish and maintain vegetation without causing significant nutrient runoff to surface waters. Said plan shall adhere to the San Mateo County Wide Stormwater Pollution Prevention Program "General Construction and Site Supervision Guidelines," including:

(1) Sequence construction to install sediment-capturing devices first, followed by runoff control measures and runoff conveyances. No construction activities shall begin until after all proposed measures are in place.

- (2) Minimize the area of bare soil exposed at one time (phased grading).
- (3) Clear only areas essential for project activities.
- (4) Within five days of clearing or inactivity, stabilize bare soils through either nonvegetative BMPs, such as mulching, or vegetative erosion control methods such as seeding. Vegetative erosion control shall be established within two weeks of seeding/planting.
- (5) Project site entrances shall be stabilized immediately after grading and frequently maintained to prevent erosion and control dust.
- (6) Control wind-born dust through the installation of wind barriers such as hay bales and/or sprinkling.
- (7) Soil and/or other construction-related materials stockpiled on-site shall be placed a minimum of 200 feet from all wetlands and drain courses. Stockpiled soils shall be covered with tarps at all times of the year.
- (8) Intercept runoff above disturbed slopes and convey it to a permanent channel or storm drains by using earth dikes, perimeter dikes or swales, or diversions. Use check dams where appropriate.
- (9) Provide protection for runoff conveyance outlets by reducing flow velocity and dissipating flow energy.
- (10) Install storm drain inlet protection that traps sediment before it enters any adjacent storm sewer systems. This barrier shall consist of filter fabric, straw bales, gravel, or sand bags.
- (11) Install sediment traps/basins at outlets of diversions, channels, slope drains, or other runoff conveyances that discharge sediment-laden water. Sediment traps/basins shall be cleaned out when 50% full (by volume).
- (12) Use silt fence and/or vegetated filter strips to trap sediment contained in sheet flow. The maximum drainage area to the fence should be 0.5 acres or less per 100 feet of fence. Silt fences shall be inspected regularly and sediment removed when it reaches 1/3 the fence height. Vegetated filter strips should have relatively flat slopes and be vegetated with erosion-resistant species.
- (13) Utilize coir fabric/netting on sloped graded areas to provide a reduction in water velocity, erosive areas, habitat protection, and topsoil stabilization.
- (14) Throughout the construction period, the applicant shall conduct regular inspections of the condition and operational status of all structural BMPs required by the approved Erosion Control Plan.

Mitigation Measure 3: The applicant shall implement the following basic construction measures at all times:

- Idling times shall be minimized either by shutting equipment off when not in use or reducing the maximum idling time to 5 minutes (as required by the California Airborne Toxic Control Measure Title13, Section 2485 of California Code of Regulations [CCR]). Clear signage shall be provided for construction workers at all access points.
- (2) All construction equipment shall be maintained and properly tuned in accordance with manufacturer's specifications. All equipment shall be checked by a certified visible emissions evaluator.
- (3) Post a publicly visible sign with the telephone number and person to contact at the lead agency regarding dust complaints. This person, or his/her designee, shall respond and take corrective action within 48 hours. The Air District's phone number shall also be visible to ensure compliance with applicable regulations.

Mitigation Measure 4: All grading and construction activities associated with the proposed project shall be limited to 7:00 a.m. to 6:00 p.m., Monday through Friday, and 9:00 a.m. to 5:00 p.m. on Saturday. Construction activities will be prohibited on Sunday and any nationally observed holiday. Noise levels produced by construction activities shall not exceed the 80-dBA level at any one moment.

RESPONSIBLE AGENCY CONSULTATION

County of San Mateo

INITIAL STUDY

The San Mateo County Current Planning Section has reviewed the Environmental Evaluation of this project and has found that the probable environmental impacts are insignificant. A copy of the initial study is attached.

REVIEW PERIOD: August 15, 2016 to September 6, 2016

All comments regarding the correctness, completeness, or adequacy of this Negative Declaration must be received by the County Planning and Building Department, 455 County Center, Second Floor, Redwood City, no later than **5:00 p.m., September 6, 2016**.

CONTACT PERSON

Bryan Albini Project Planner, 650/363-1807 balbini@smcgov.org

Bryan Albini, Project Planner

BRA:jlh – BRAAA0438_WJH.DOCX FRM00013(click).docx (2/2015)

County of San Mateo Planning and Building Department

INITIAL STUDY ENVIRONMENTAL EVALUATION CHECKLIST

(To Be Completed by Planning Department)

- 1. Project Title: General Plan Amendment, Re-Zoning
- 2. County File Number: PLN 2015-00512
- 3. Lead Agency Name and Address: County of San Mateo Planning and Building Department 455 County Center, 2nd Floor, Redwood City, CA 94063
- 4. Contact Person and Phone Number: Bryan Albini; 650/363-1807
- 5. **Project Location:** 3295 El Camino Real, North Fair Oaks (Redwood City)
- 6. Assessor's Parcel Number and Size of Parcel: 060-281-220; 10,700 square feet (vacant) and 060-281-210; 11,996 square feet (developed)
- Project Sponsor's Name and Address: Ken Brogno 101 Montgomery Street, Suite #650, San Francisco, CA 94104
- 8. General Plan Designation: Multi-Family Residential
- 9. **Zoning:** R-2/S-50 (Two-Family Residential)
- 10. **Description of the Project:** Re-Zone the vacant parcel from Two-Family Residential District to General Commercial District and amend the General Plan designation from Multi-Family Residential to Commercial Mixed-Use for merger with the adjacent General Commercial District zoned parcel which is currently developed with an existing 10,877 sq. ft. office building, to allow for the construction of a 20-space surface parking lot. The newly merged lot will allow the development of a parking lot to serve the existing office building, which has insufficient off-street parking spaces for its current use. Removal of two significant trees (30 in. diameter Valley Oak and 28-38 in. diameter Redwood), upon arborist recommendation, and site grading proposed in conformance with county parking design criteria and stormwater detention requirements.
- 11. **Surrounding Land Uses and Setting:** The project site is accessed directly from Amherst Avenue, a residential feeder street of El Camino Real (Highway 82). The property is located approximately 1.4 miles southwest from Highway 101 and .3 miles east of the intersection of El Camino Real (Highway 82) and 5th Avenue. The project site is bordered by commercial uses to the northwest, southwest, and two-family residential development to the northeast. The vacant parcel is currently partially paved but undeveloped (no buildings) with perimeter fencing.
- 12. Other Public Agencies Whose Approval is Required: None.

ENVIRONMENTAL FACTORS POTENTIALLY AFFECTED

The environmental factors checked below would be potentially affected by this project, involving at least one impact that is a "Potentially Significant Impact" or "Significant Unless Mitigated" as indicated by the checklist on the following pages.

	Aesthetics	X	Climate Change	Population/Housing
	Agricultural and Forest Resources		Hazards and Hazardous Materials	Public Services
Х	Air Quality		Hydrology/Water Quality	Recreation
	Biological Resources		Land Use/Planning	Transportation/Traffic
	Cultural Resources		Mineral Resources	Utilities/Service Systems
Х	Geology/Soils	X	Noise	Mandatory Findings of Significance

EVALUATION OF ENVIRONMENTAL IMPACTS

- 1. A brief explanation is required for all answers except "No Impact" answers that are adequately supported by the information sources a lead agency cites. A "No Impact" answer is adequately supported if the referenced information sources show that the impact simply does not apply to projects like the one involved (e.g., the project falls outside a fault rupture zone). A "No Impact" answer should be explained where it is based on project-specific factors as well as general standards (e.g., the project will not expose sensitive receptors to pollutants, based on a project-specific screening analysis).
- 2. All answers must take account of the whole action involved, including off-site as well as onsite, cumulative as well as project-level, indirect as well as direct, and construction as well as operational impacts.
- 3. Once the lead agency has determined that a particular physical impact may occur, then the checklist answers must indicate whether the impact is potentially significant, less than significant with mitigation, or less than significant. "Potentially Significant Impact" is appropriate if there is substantial evidence that an effect may be significant. If there are one or more "Potentially Significant Impact" entries when the determination is made, an EIR is required.
- 4. "Negative Declaration: Less Than Significant with Mitigation Incorporated" applies where the incorporation of mitigation measures has reduced an effect from "Potentially Significant Impact" to a "Less Than Significant Impact." The lead agency must describe the mitigation measures, and briefly explain how they reduce the effect to a less than significant level (mitigation measures from "Earlier Analyses," as described in 5. below, may be cross-referenced).
- 5. Earlier analyses may be used where, pursuant to the tiering, program EIR, or other CEQA process, an effect has been adequately analyzed in an earlier EIR or negative declaration (Section 15063(c)(3)(D)). In this case, a brief discussion should identify the following:
 - a. Earlier Analysis Used. Identify and state where they are available for review.

- b. Impacts Adequately Addressed. Identify which effects from the above checklist were within the scope of and adequately analyzed in an earlier document pursuant to applicable legal standards, and state whether such effects were addressed by mitigation measures based on the earlier analysis.
- c. Mitigation Measures. For effects that are "Less Than Significant with Mitigation Measures Incorporated," describe the mitigation measures which were incorporated or refined from the earlier document and the extent to which they address site-specific conditions for the project.
- 6. Lead agencies are encouraged to incorporate into the checklist references to information sources for potential impacts (e.g., general plans, zoning ordinances). Reference to a previously prepared or outside document should, where appropriate, include a reference to the page or pages where the statement is substantiated.
- 7. Supporting Information Sources. Sources used or individuals contacted should be cited in the discussion.

1.	AESTHETICS. Would the project:				
		Potentially Significant Impacts	Significant Unless Mitigated	Less Than Significant Impact	No Impact
1.a.	Have a significant adverse effect on a scenic vista, views from existing residential areas, public lands, water bodies, or roads?				Х
site is	ission: The project site is not located within an a highly urbanized and developed with varying levels no adverse impacts on a scenic vista or views fr	els of density.	Given this, the c	development of	this site
Sourd	ce: Project Location.				
1.b.	Significantly damage or destroy scenic resources, including, but not limited to, trees, rock outcroppings, and historic buildings within a state scenic highway?				х
of hist	ssion: The project site is not located within a state torical significance or rock outcroppings located o		vay. In addition	, there are no b	uildings
Sourc	ce: Project Proposal, Project Location.				
1.c.	Significantly degrade the existing visual character or quality of the site and its surroundings, including significant change in topography or ground surface relief features, and/or development on a ridgeline?	2			Х

Discussion: The project and eventual construction on the vacant parcel do not include any significant change to the topography, ground surface relief features, or result in development on a ridge. Source: Project Proposal. 1.d. Create a new source of significant light or Х glare that would adversely affect day or nighttime views in the area? Discussion: Given the urbanized nature of the surrounding area, the project and future development of the vacant parcel are not expected to create a new source of significant light and/or glare that would adversely affect day or nighttime views in the area. Source: Project Proposal. 1.e. Be adjacent to a designated Scenic Highway Х or within a State or County Scenic Corridor? Discussion: The project site is not located in either a Scenic Highway or within a State or County Scenic Corridor. Source: Project Location. 1.f. If within a Design Review District, conflict Х with applicable General Plan or Zoning Ordinance provisions? **Discussion:** The project site is not located within a Design Review District. Source: San Mateo County Zoning Regulations, San Mateo County General Plan. Visually intrude into an area having natural X 1.g. scenic qualities? **Discussion:** Please refer to the discussion under 1a., 1b., and 1c., above. Source: Project Proposal, Project Location.

2. AGRICULTURAL AND FOREST RESOURCES. In determining whether impacts to agricultural resources are significant environmental effects, lead agencies may refer to the California Agricultural Land Evaluation and Site Assessment Model (1997) prepared by the California Department of Conservation as an optional model to use in assessing impacts on agriculture and farmland. In determining whether impacts to forest resources, including timberland, are significant environmental effects, lead agencies may refer to information compiled by the California Department of Forestry and Fire Protection regarding the State's inventory of forestland, including the Forest and Range Assessment Project and the Forest Legacy Assessment Project; and forest carbon measurement methodology provided in Forest Protocols adopted by the California Air Resources Board. Would the project:

 Potentially
 Significant
 Less Than
 No

		Significant Impacts	Unless Mitigated	Significant Impact	No Impact
2.a.	For lands outside the Coastal Zone, convert Prime Farmland, Unique Farmland, or Farmland of Statewide Importance				Х

	(Farmland) as shown on the maps prepared pursuant to the Farmland Mapping and Monitoring Program of the California Resources Agency, to non-agricultural use?				
impor Finde	Ission: The project site is not designated as printance. A review of the State of California Depart r classifies the subject parcel as Urban and Built ng use and the proposed project does not introdu	ment of Conser	vation California vacant parcel is	a Important Fari currently utilize	mland
	ce: United States Department of Agriculture National States Conservation.	ural Resources	Conservation S	ervice, Californ	ia
2.b.	Conflict with existing zoning for agricultural use, an existing Open Space Easement, or a Williamson Act contract?				X
	amson Act contract.	ure, protected by	y an existing Op	pen Space Ease	ement, or
	ce: San Mateo County Zoning Regulations, San mson Act contracts.	Mateo County (General Plan, S	an Mateo Coun	ty
2.c.	Involve other changes in the existing environment which, due to their location or nature, could result in conversion of Farmland to non-agricultural use or conversion of forestland to non-forest use?				X
	ssion: The project site is not located in an area ltural activities. Further, the project site is not co				
Sourc	e: U.S. Department of Agriculture Forest Servic	e Forest Invent	ory Analysis 20	05, Project Prop	osal.
2.d.	For lands within the Coastal Zone, convert or divide lands identified as Class I or Class II Agriculture Soils and Class III Soils rated good or very good for artichokes or Brussels sprouts?				X
Discu	ssion: The project site is not located within the	Coastal Zone.			
Sourc	e: Project Location.				
2.e.	Result in damage to soil capability or loss of agricultural land?				X
classif damaç	ssion: The project site has not been identified a ied as urban land. Given the size of the parcel a ge to soil capability or loss of agricultural land as	and the urbanize sociated with th	ed nature of the is project.	area, there is n	
Sourc	e: United States Department of Agriculture Natu	Iral Resources	Conservation S	ervice.	
2.f.	Conflict with existing zoning for, or cause rezoning of, forestland (as defined in Public Resources Code Section 12220(g)), timberland (as defined by Public Resources Code Section 4526), or timberland zoned				х

Timberland Production (as defined by Government Code Section 51104(g))?		
Note to reader: This question seeks to address the economic impact of converting forestland to a non- timber harvesting use.		
cussion: The project site is not located in an area ident imberland production.	ified as forestland, timberland, or tim	berland zoned

Source: Project Proposal, San Mateo County Zoning Regulations.

3.	AIR QUALITY. Where available, the significan management or air pollution control district ma Would the project:				
		Potentially Significant Impacts	Significant Unless Mitigated	Less Than Significant Impact	No Impact
3.a.	Conflict with or obstruct implementation of the applicable air quality plan?				X
air qu minim	 Ission: The rezoning of the vacant property will raility plan. Emissions occurring during and after cal. Bay Area Air Quality Management District. 				
3.b.	Violate any air quality standard or contribute significantly to an existing or projected air quality violation?				X
source quality	ession: There are two sites within 1,000 feet of the swhich present risks and hazards to the surrour standard or contribute significantly to the existin ee: Project Proposal, Bay Area Air Quality Manage	nding area. The g or project air o	e re-zoning itsel		
3.c.	Result in a cumulatively considerable net increase of any criteria pollutant for which the project region is non-attainment under an applicable Federal or State ambient air quality standard (including releasing emissions which exceed quantitative thresholds for ozone precursors)?			X	
projec constr during Resou	 ssion: As of December 2012, San Mateo County t does not contribute to an increase in emissions. uction trucks/diesel equipment), a temporary PM any future construction. The temporary nature or ces Board vehicle regulations reduce the potent e: Bay Area Air Quality Management District. 	Given that PM increase in the f the proposed	I-2.5 is a typica project area we construction an	l vehicle emission ould be anticipa Id California Air	on (i.e., ted

			· · · · · · · · · · · · · · · · · · ·		
3.d.	Expose sensitive receptors to significant pollutant concentrations, as defined by BAAQMD?				X
const of a b identif of cor	ission: The project is not expected to result in si ruction may result in temporary emissions, the be uilding permit would ensure that impacts are mini- fied sensitive receptors within 1,000 feet of the pr instruction is not expected to significantly increase ce: Project Proposal, Google Maps.	st management imized to a less oject area (e.g.,	t practices requi than significant , nursing homes	ired through the impact. While	e issuance there are
3.e.	Create objectionable odors affecting a significant number of people?				Х
the pa	assion: There are no aspects included as part of arcel's future development be expected to create ce: Project Proposal.			o emit odors no	r would
3.f.	Generate pollutants (hydrocarbon, thermal odor, dust or smoke particulates, radiation, etc.) that will violate existing standards of air quality on-site or in the surrounding area?		X		
expec This to vehicle	ession: While the rezone and merger will not gen ted to generate a temporary increase in dust, mo emporary increase is not expected to violate exist e emission standards required by the State of Ca prary increase in dust, Mitigation Measure 1, below	tor vehicle, and ting standards o lifornia for vehic	diesel particula of on-site air qua cle operations.	ate matter in the	e area. red
	:e: Project Proposal, Bay Area Air Quality Manag Irces Board.	gement, Califorr	nia Environment	tal Protection A	gency Air
	tion Measure 1: The applicant shall implement ruction activities:	the following du	ist control meas	sures during gra	ading and
(1)	Water all active construction and grading areas	at least twice da	aily.		
(2)	Cover all truck hauling soil, sand, and other loos feet of freeboard.	se materials or r	equire all trucks	s to maintain at	least two
(3)	Apply water two times daily, or apply (non-toxic) areas, and staging areas at the project site.	soil stabilizers	on all unpaved	access roads, p	barking
(4)	Sweep streets daily (with water sweepers) if visi streets/roads.	ble soil materia	l is carried onto	adjacent public	2
(5)	Enclose, cover, water twice daily or apply (non-tetc.).	oxic) soil binder	s to exposed st	tockpiles (dirt, s	and,
(e. e.					

Potentially Significant Unless MitigatedSignificant Unless MitigatedLess Than Significant Unless MitigatedNo No<	4.	BIOLOGICAL RESOURCES. Would the proje	ect:			
directly or through habitat modifications, on any species identified as a candidate, sensitive, or special status species in local or regional plans, policies, or regulations, or by the California Department of Fish and Wildlife or U.S. Fish and Wildlife Service? Discussion: There are no State or Federal mapped protected species located within the project area. Source: Project Proposal, California Natural Diversity Database. 4.b. Have a significant adverse effect on any riparian habitat or other sensitive natural community identified in local or regional plans, policies, and regulations or by the California Department of Fish and Wildlife or U.S. Fish and Wildlife Service? Discussion: There are no riparian habitats or other sensitive natural community identified in local or regional plans, policies, and regulations or by the California Department of Fish and Wildlife or U.S. Fish and Wildlife Service? Discussion: There are no riparian habitats or other sensitive natural communities located within the project area. Source: Project Proposal, San Mateo County General Plan. 4.c. Have a significant adverse effect on federally protected wetlands as defined by Section 404 of the Clean Water Act (including, but not limited to, marsh, vernal pool, coastal, etc.) through direct removal, filling, hydrological interruption, or other means? Discussion: There are no wetlands located within the project area. Source: Project Proposal, Project Location. 4.d. Interfere significantly with the movement of any native resident or migratory fish or wildlife species or with established native resident migratory wildlife corridors, or impede the use of native wildlife nursery sites? Discussion: There are no known migratory wildlife corridors or nursery sites in the project area. Given the urbanized nature of the project area, there is no expectations that the project as proposed pose any significant threat to native or migratory wildlife species.			Significant	Unless	Significant	
Source: Project Proposal, California Natural Diversity Database. 4.b. Have a significant adverse effect on any regional plans, policies, and regulations or by the California Department of Fish and Wildlife or U.S. Fish and Wildlife Service? X Discussion: There are no riparian habitats or other sensitive natural communities located within the project area. Source: Project Proposal, San Mateo County General Plan. 4.c. Have a significant adverse effect on federally protected wetlands as defined by Section 404 of the Clean Water Act (including, but not limited to, marsh, vernal pool, coastal, etc.) through direct removal, filling, hydrological interruption, or other means? X Discussion: There are no wetlands located within the project area. Source: Project Proposal, Project Location. X 4.c. Have a significant adverse effect on federally protected wetlands as defined by Section 404 of the Clean Water Act (including, but not limited to, marsh, vernal pool, coastal, etc.) through direct removal, filling, hydrological interruption, or other means? X Discussion: There are no wetlands located within the project area. Source: Project Proposal, Project Location. X 4.d. Interfere significantly with the movement of any native resident or migratory wildlife corridors, or impede the use of native wildlife nursery sites? X X Discussion: There are no known migratory wildlife corridors or nursery sites in the project area. Given the urbanized nature of the project area, there is no expectations that the project as proposed pos	4.a.	directly or through habitat modifications, on any species identified as a candidate, sensitive, or special status species in local or regional plans, policies, or regulations, or by the California Department of Fish and				X
4.b. Have a significant adverse effect on any riparian habitat or other sensitive natural community identified in local or regional plans, policies, and regulations or by the California Department of Fish and Wildlife or U.S. Fish and Wildlife Service? X Discussion: There are no riparian habitats or other sensitive natural communities located within the project area. Source: Project Proposal, San Mateo County General Plan. 4.c. Have a significant adverse effect on federally protected wetlands as defined by Section 404 of the Clean Water Act (including, but not limited to, marsh, vernal pool, coastal, etc.) through direct removal, filling, hydrological interruption, or other means? Discussion: There are no wetlands located within the project area. Source: Project Proposal, Project Location. 4.d. Interfere significantly with the movement of wildlife species or with established native resident migratory wildlife corridors, or impede the use of native wildlife nursery sites? Discussion: There are no known migratory wildlife corridors or nursery sites in the project area. Given the urbanized nature of the project area, there is no expectations that the project as proposed pose any significant threat to native or migratory wildlife species.				s located within	the project are	а.
riparian habitat or other sensitive natural community identified in local or regional plans, policies, and regulations or by the California Department of Fish and Wildlife or U.S. Fish and Wildlife Service? Image: California Department of Fish and Wildlife or U.S. Fish and Wildlife Service? Discussion: There are no riparian habitats or other sensitive natural communities located within the project area. Source: Project Proposal, San Mateo County General Plan. 4.c. Have a significant adverse effect on federally protected wetlands as defined by Section 4004 of the Clean Water Act (including, but not limited to, marsh, vernal pool, coastal, etc.) through direct removal, filling, hydrological interruption, or other means? X Discussion: There are no wetlands located within the project area. Source: Project Proposal, Project Location. X 4.d. Interfere significantly with the movement of any native resident or migratory fish or wildlife species or with established native resident migratory wildlife corridors, or impede the use of native wildlife nursery sites? X Discussion: There are no known migratory wildlife corridors or nursery sites in the project area. Given the urbanized nature of the project area, there is no expectations that the project as proposed pose any significant threat to native or migratory wildlife species.	Sourc	e: Project Proposal, California Natural Diversity	Database.			
area. Source: Project Proposal, San Mateo County General Plan. 4.c. Have a significant adverse effect on federally protected wetlands as defined by Section 404 of the Clean Water Act (including, but not limited to, marsh, vernal pool, coastal, etc.) through direct removal, filling, hydrological interruption, or other means? X Discussion: There are no wetlands located within the project area. Source: Project Proposal, Project Location. 4.d. Interfere significantly with the movement of any native resident or migratory fish or wildlife species or with established native resident migratory wildlife corridors, or impede the use of native wildlife nursery sites? X Discussion: There are no known migratory wildlife corridors or nursery sites in the project area. Given the urbanized nature of the project area, there is no expectations that the project as proposed pose any significant threat to native or migratory wildlife species.	4.b.	riparian habitat or other sensitive natural community identified in local or regional plans, policies, and regulations or by the California Department of Fish and Wildlife or				X
4.c. Have a significant adverse effect on federally protected wetlands as defined by Section 404 of the Clean Water Act (including, but not limited to, marsh, vernal pool, coastal, etc.) through direct removal, filling, hydrological interruption, or other means? X Discussion: There are no wetlands located within the project area. Source: Project Proposal, Project Location. 4.d. Interfere significantly with the movement of any native resident or migratory fish or wildlife species or with established native resident migratory wildlife corridors, or impede the use of native wildlife nursery sites? X Discussion: There are no known migratory wildlife corridors or nursery sites in the project area. Given the urbanized nature of the project area, there is no expectations that the project as proposed pose any significant threat to native or migratory wildlife species.	area.			communities loc	ated within the	project
protected wetlands as defined by Section 404 of the Clean Water Act (including, but not limited to, marsh, vernal pool, coastal, etc.) through direct removal, filling, hydrological interruption, or other means? Discussion: There are no wetlands located within the project area. Source: Project Proposal, Project Location. 4.d. Interfere significantly with the movement of any native resident or migratory fish or wildlife species or with established native resident migratory wildlife corridors, or impede the use of native wildlife nursery sites? Discussion: There are no known migratory wildlife corridors or nursery sites in the project area. Given the urbanized nature of the project area, there is no expectations that the project as proposed pose any significant threat to native or migratory wildlife species.	Sourc	e: Project Proposal, San Mateo County General	Plan.			
Source: Project Proposal, Project Location. 4.d. Interfere significantly with the movement of any native resident or migratory fish or wildlife species or with established native resident migratory wildlife corridors, or impede the use of native wildlife nursery sites? X Discussion: There are no known migratory wildlife corridors or nursery sites in the project area. Given the urbanized nature of the project area, there is no expectations that the project as proposed pose any significant threat to native or migratory wildlife species.	4.c.	protected wetlands as defined by Section 404 of the Clean Water Act (including, but not limited to, marsh, vernal pool, coastal, etc.) through direct removal, filling,				X
4.d. Interfere significantly with the movement of any native resident or migratory fish or wildlife species or with established native resident migratory wildlife corridors, or impede the use of native wildlife nursery sites? X Discussion: There are no known migratory wildlife corridors or nursery sites in the project area. Given the urbanized nature of the project area, there is no expectations that the project as proposed pose any significant threat to native or migratory wildlife species.	Discus	ssion: There are no wetlands located within the	project area.			
any native resident or migratory fish or wildlife species or with established native resident migratory wildlife corridors, or impede the use of native wildlife nursery sites? Discussion: There are no known migratory wildlife corridors or nursery sites in the project area. Given the urbanized nature of the project area, there is no expectations that the project as proposed pose any significant threat to native or migratory wildlife species.	Sourc	e: Project Proposal, Project Location.				
urbanized nature of the project area, there is no expectations that the project as proposed pose any significant threat to native or migratory wildlife species.	4.d.	any native resident or migratory fish or wildlife species or with established native resident migratory wildlife corridors, or impede the use of native wildlife nursery				X
Source: Project Proposal, Project Location.	urbaniz	ed nature of the project area, there is no expect				
	Source	e: Project Proposal, Project Location.				

4.e.	Conflict with any local policies or ordinances protecting biological resources, such as a tree preservation policy or ordinance (including the County Heritage and Significant Tree Ordinances)?				X
biologi signific separa contair protect	ssion: The project itself does not involve conflic cal resources. The future development of the va- cant trees for construction of the parking lot; how ite significant tree removal permit in accordance in any heritage trees. Therefore, the project will r ting biological resources.	acant parcel will ever, that remo with applicable not conflict with	likely involve the val will be subject policies. The v any local policies	ne removal of at ect to the issuan acant parcel do es or ordinance	least two ce of a bes not s
Sourc	e: Project Proposal, Zoning Regulations, Count	y Ordinance Co	de Sections 11,	,000 and 12,000).
4.f.	Conflict with the provisions of an adopted Habitat Conservation Plan, Natural Conservation Community Plan, other approved local, regional, or State habitat conservation plan?				х
approv	ession: There are no Habitat Conservation Plan, ed local, regional, or State habitat conservation e: San Mateo County General Plan.				er
4.g.	Be located inside or within 200 feet of a marine or wildlife reserve?				х
project	ssion: The project site is not located inside or w site is not located in an area mapped for sensiti s of plant or animal.				
Source	e: Project Location, California Natural Diversity	Database.			
4.h.	Result in loss of oak woodlands or other non- timber woodlands?				х
Discus	sion: The project site is not located in an area	defined as such	۱.		
Source	e: Project Proposal, Project Location.				

5.	CULTURAL RESOURCES. Would the project	:			
		Potentially Significant Impacts	Significant Unless Mitigated	Less Than Significant Impact	No Impact
5.a.	Cause a significant adverse change in the significance of a historical resource as defined in CEQA Section 15064.5?				х
Sourc	 ssion: There are no known historical resources e: Project Location, San Mateo County General vation. 			ffice of Historic	
5.b.	Cause a significant adverse change in the significance of an archaeological resource pursuant to CEQA Section 15064.5?				х
Sourc	 ssion: There are no known archaeological reso e: Project Location, San Mateo County General vation. 				
5.c.	Directly or indirectly destroy a unique paleontological resource or site or unique geologic feature?				x
project County		al deposits) whic	ch are common	ly found within I	
Sourc	e: U.S. Geological Survey Geologic Map of the	San Francisco E	Bay Region, 200	06.	
5.d.	Disturb any human remains, including those interred outside of formal cemeteries?				X
	ssion: There are no known human remains with e: Project Location.	in the project ar	ea.		

6.	GEOLOGY AND SOILS. Would the project:						
		Potentially Significant Impacts	Significant Unless Mitigated	Less Than Significant Impact	No Impact		
6.a.	Expose people or structures to potential significant adverse effects, including the risk of loss, injury, or death involving the following, or create a situation that results in:						

i. Rupture of a known earthquake fault, as delineated on the most recent Alquist-Priolo Earthquake Fault Zoning Map issued by the State Geologist for the area or based on other significant evidence of a known fault?			Х	
Note: Refer to Division of Mines and Geology Special Publication 42 and the County Geotechnical Hazards Synthesis Map.				
Discussion: The San Francisco Bay Area generally e tectonic setting. Surface rupture occurs when the grou earthquakes. Such hazards are generally assumed to lines in San Mateo County include the San Andreas an occurs within 3.7 miles of the project area (County of S earthquake along one of these faults, causing potentia upon the location of the earthquake, magnitude, and ar from surface rupture or ground shaking are greatest in construction will be subject to the California Building Co construction take into consideration the proximity of de structural integrity and to minimize loss of life or proper the project's impact with respect to surface fault rupture	and surface is be occur in the vici- d the Seal Cov- an Mateo, 1986 Ily serious haza rea geology. Ri densely develo- ode in effect at velopment to the ty in the event of	roken due to fau nity of an active e-San Gregorio 5). Ground shal rds throughout sks of loss, inju ped, high-popul that time. The r e fault and/or fa of an earthquak	alt movement du fault trace. Act faults. The forr king could result the County, dep ry, or death res ation areas. Fu required method ault traces to ma e. For these rea	aring tive fault ner t from an eending ulting ture ls of eximize asons,
Source: State of California Department of Conservation	on.			
ii. Strong seismic ground shaking?			х	
Discussion: The project site is located within an area earthquake shaking. At the time that construction is pr report and geotechnical investigation as part of the star Any future construction will be reviewed by the County' in accordance with the California Building Code and red ensure health and safety. If the project is approved, it lot will not increase the density on the vacant parcel. A Building Code in effect at that time. The required meth of development to the fault and/or fault traces to maxim property in the event of an earthquake. For these reas rupture and ground shaking would be less than signific Source: San Mateo County Earthquake Shaking Fault	oposed, the app ndard requireme 's Geotechnical commendations is understood th ony future constru- ods of construc- nize structural in ons, the project ant.	blicant will be re- ents for issuance Section and all a made by the a nat eventual con- ruction will be s tion take into co- tegrity and to m 's impact with re-	equired to submi e of a building p work shall be c oplicant's engine istruction of the ubject to the Ca onsideration the inimize loss of espect to surfac	t a soils bermit. ompleted eer to parking lifornia proximit ife or
iii. Seismic-related ground failure, including liquefaction and differential settling?				Х
			hobility to mode	and a fear
Discussion: The project parcel is located in an area in earthquake liquefaction. As stated previously, the proje Building Code and per the recommendations of the app	ect will be comp	leted in accorda	ance with the Ca	alifornia
earthquake liquefaction. As stated previously, the projection	ect will be comp blicant's enginee the San Francis	leted in accorda	ance with the Ca	alifornia

Discussion: The project area consists of areas identified as "Flat Land," with areas of gentle slope at low elevation that have little or no potential for the formation of slumps, translational slides, or earth flows. The project will be subject to the issuance of a building permit and all work shall be completed in accordance with the California Building Code and recommendations made by the applicant's engineer to ensure health and safety.

Source: U.S. Geological Survey Summary Distribution of Slides and Earth Flows in San Mateo County, California, 1997.

۷.	Coastal cliff/bluff instability or erosion?	X
	Note to reader: This question is looking at ability under current conditions. Future, potential ability is looked at in Section 7 (Climate Change).	

Discussion: The project site is not located in such an area.

Source: Project Location.

6.b.	Result in significant soil erosion or the loss of		Х	
	topsoil?			

Discussion: The project itself will not result in significant soil erosion. Given the relatively flat nature of the site, any proposed construction is not expected to result in significant soil erosion or loss of top soil. In addition, any proposed construction is not expected to result in significant amounts of earthwork. However, to ensure that there are no impacts to surrounding properties, staff has included the following mitigation measure to be required for future construction:

Source: Project Proposal.

Mitigation Measure 2: Prior to commencement of the project, the applicant shall submit to the Planning Department for review and approval an erosion and drainage control plan that shows how the transport and discharge of soil and pollutants from and within the project site shall be minimized. The plan shall be designed to minimize potential sources of sediment, control the amount of runoff and its ability to carry sediment by diverting incoming flows and impeding internally generated flows, and retain sediment that is picked up on the project site through the use of sediment-capturing devices. The plan shall also limit application, generation, and migration of toxic substances, ensure the proper storage and disposal of toxic materials, and apply nutrients at rates necessary to establish and maintain vegetation without causing significant nutrient runoff to surface waters. Said plan shall adhere to the San Mateo County Wide Stormwater Pollution Prevention Program "General Construction and Site Supervision Guidelines," including:

- (1) Sequence construction to install sediment-capturing devices first, followed by runoff control measures and runoff conveyances. No construction activities shall begin until after all proposed measures are in place.
- (2) Minimize the area of bare soil exposed at one time (phased grading).
- (3) Clear only areas essential for project activities.
- (4) Within five days of clearing or inactivity, stabilize bare soils through either non-vegetative BMPs, such as mulching, or vegetative erosion control methods such as seeding. Vegetative erosion control shall be established within two weeks of seeding/planting.
- (5) Project site entrances shall be stabilized immediately after grading and frequently maintained to prevent erosion and control dust.
- (6) Control wind-born dust through the installation of wind barriers such as hay bales and/or sprinkling.
- (7) Soil and/or other construction-related materials stockpiled on-site shall be placed a minimum of 200 feet from all wetlands and drain courses. Stockpiled soils shall be covered with tarps at all times of the year.
- (8) Intercept runoff above disturbed slopes and convey it to a permanent channel or storm drains by using

earth dikes, perimeter dikes or swales, or diversions. Use check dams where ap	propriate.				
(9) Provide protection for runoff conveyance outlets by reducing flow velocity and dis	ssipating flow energy.				
(10) Install storm drain inlet protection that traps sediment before it enters any adjace systems. This barrier shall consist of filter fabric, straw bales, gravel, or sand bag					
(11) Install sediment traps/basins at outlets of diversions, channels, slope drains, or o conveyances that discharge sediment-laden water. Sediment traps/basins shall 50% full (by volume).					
drainage area to the fence should be 0.5 acres or less per 100 feet of fence. Silt inspected regularly and sediment removed when it reaches 1/3 the fence height.	Use silt fence and/or vegetated filter strips to trap sediment contained in sheet flow. The maximum drainage area to the fence should be 0.5 acres or less per 100 feet of fence. Silt fences shall be inspected regularly and sediment removed when it reaches 1/3 the fence height. Vegetated filter strips should have relatively flat slopes and be vegetated with erosion-resistant species.				
Utilize coir fabric/netting on sloped graded areas to provide a reduction in water velocity, erosive areas, habitat protection, and topsoil stabilization.					
(14) Throughout the construction period, the applicant shall conduct regular inspections of the condition and operational status of all structural BMPs required by the approved Erosion Control Plan.					
6.c. Be located on a geologic unit or soil that is unstable, or that would become unstable as a result of the project, and potentially result in on- or off-site landslide, lateral spreading, subsidence, severe erosion, liquefaction or collapse?	X				
Discussion: There project site is not identified as containing a geological unit or soil that unstable. Source: Project Proposal.	at is presently				
6.d. Be located on expansive soil, as noted in the	X				
2013 California Building Code, creating significant risks to life or property?	^				
2013 California Building Code, creating	ed, and given a lack of				
2013 California Building Code, creating significant risks to life or property? Discussion: There are no known expansive soils. The project site is currently develop previous failures, there is no expectation of encountering expansive soils which could re and/or property. Source: Project Proposal.	ed, and given a lack of sult in a risk to life				
2013 California Building Code, creating significant risks to life or property? Image: comparison of the project site is currently developed and/or property. Discussion: There are no known expansive soils. The project site is currently developed previous failures, there is no expectation of encountering expansive soils which could read or property.	ed, and given a lack of				
2013 California Building Code, creating significant risks to life or property? Image: Comparison of the project site is currently developed of the project site is currently developed of the property. Discussion: There are no known expansive soils. The project site is currently developed of previous failures, there is no expectation of encountering expansive soils which could read or property. Source: Project Proposal. 6.e. Have soils incapable of adequately supporting the use of septic tanks or alternative wastewater disposal systems where sewers are not available for the	ed, and given a lack of sult in a risk to life X				

		Potentially Significant Impacts	Significant Unless Mitigated	Less Than Significant Impact	No Impact	
7.a.	Generate greenhouse gas (GHG) emissions (including methane), either directly or indirectly, that may have a significant impact on the environment?			X		
gener signif during stand	ussion: Vehicle emissions are a known source or rate additional trips upon completion. Given the li icant increase in emissions is not expected. How g the construction phase may occur. Vehicles are lards. Although the project scope is not likely to s ation measure is recommended:	imitations set by vever, a minor te e subject to Calif	the State regard mporary increation fornia Air Resou	rding vehicle er se in greenhou: urces Board em	nission, a se gasses ission	
Sour	ce: California Air Resources Board, San Mateo C	County Energy E	fficiency Climat	te Action Plan.		
Mitig	ation Measure 3: The applicant shall implement	the following ba	isic construction	n measures at a	all times:	
(1)	Idling times shall be minimized either by shutting equipment off when not in use or reducing the maximum idling time to 5 minutes (as required by the California Airborne Toxic Control Measure Title13, Section 2485 of California Code of Regulations [CCR]). Clear signage shall be provided for construction workers at all access points.					
(2)	All construction equipment shall be maintained and properly tuned in accordance with manufacturer's specifications. All equipment shall be checked by a certified visible emissions evaluator.					
(3)	Post a publicly visible sign with the telephone number and person to contact at the lead agency regarding dust complaints. This person, or his/her designee, shall respond and take corrective action within 48 hours. The Air District's phone number shall also be visible to ensure compliance with applicable regulations.					
7.b.	Conflict with an applicable plan (including a local climate action plan), policy or regulation adopted for the purpose of reducing the emissions of greenhouse gases?			х		
provid	ussion: The project does not conflict with the Sau ded that the mitigation measure outlined in Sectio ce: San Mateo County Energy Efficiency Climate	n 7.a, above, is		icy Climate Act	on Plan	
7.c.	Result in the loss of forestland or conversion of forestland to non-forest use, such that it would release significant amounts of GHG emissions, or significantly reduce GHG sequestering?				X	
Discu	ussion: The project site is not located in an area	defined as fores	stland.			
Sourc	ce: Project Location.					
7.d.	Expose new or existing structures and/or infrastructure (e.g., leach fields) to accelerated coastal cliff/bluff erosion due to rising sea levels?				Х	

7.e.	Expose people or structures to a significant risk of loss, injury or death involving sea				х
	level rise?				
from t	ussion: The project site is located approximately the nearest coastal bluff. Given the distance from n, sea level rise is not expected to impact the proj	n the ocean and			
Sour	ce: Project Location.				
7.f.	Place structures within an anticipated 100- year flood hazard area as mapped on a Federal Flood Hazard Boundary or Flood Insurance Rate Map or other flood hazard delineation map?				х
(Area eleva effect	ussion: The project is not located in such an are s with minimal risk outside the 1-percent and .2-p tions or base flood depths are shown within these ive October 16, 2012. ce: Federal Emergency Management Agency.	ercent-annual-o	chance floodpla	ins. No base flo	bod
7.g.	Place within an anticipated 100-year flood hazard area structures that would impede or redirect flood flows?				х

		Potentially Significant Impacts	Significant Unless Mitigated	Less Than Significant Impact	No Impact
8.a.	Create a significant hazard to the public or the environment through the routine transport, use, or disposal of hazardous materials (e.g., pesticides, herbicides, other toxic substances, or radioactive material)?				Х

8.b. Create a significant hazard to the public or the environment through reasonably foreseeable upset and accident conditions involving the release of hazardous materials into the environment?	x
Discussion: The project would not involve the use or release of hazardous materials.	
Source: Project Proposal.	
8.c. Emit hazardous emissions or handle hazardous or acutely hazardous materials, substances, or waste within one-quarter mile of an existing or proposed school?	x
Discussion: The emission of hazardous materials, substances, or waste are not proposed as part of the project.	
Source: Project Proposal.	
8.d. Be located on a site which is included on a list of hazardous materials sites compiled pursuant to Government Code Section 65962.5 and, as a result, would it create a significant hazard to the public or the environment?	X
Discussion: The project site is not located in an area identified as a hazardous materials site.	
Source: California Department of Toxic Substances Control.	
8.e. For a project located within an airport land use plan or, where such a plan has not been adopted, within 2 miles of a public airport or public use airport, result in a safety hazard for people residing or working in the project area?	X
Discussion: The project site is not located in such an area.	
Source: Project Location.	
8.f. For a project within the vicinity of a private airstrip, result in a safety hazard for people residing or working in the project area?	х
Discussion: The project site is not located in such an area.	
Source: Project Location.	
8.g. Impair implementation of or physically interfere with an adopted emergency response plan or emergency evacuation plan?	X

improvements would be emergency response or	sed project is located complete located within the parcel boun evacuation plan. unty Office of Emergency Serv	daries and there			such
risk of loss, injur fires, including v	or structures to a significant by or death involving wildland where wildlands are adjacent eas or where residences are wildlands?				Х
The project site is urbani	et site is not located in an area zed with no adjacent wildland azard Severity Zones Maps.		ceptibility or ris	k involving wild	and fires.
flood hazard are Flood Hazard Bo	vithin an existing 100-year a as mapped on a Federal oundary or Flood Insurance er flood hazard delineation				X
Discussion: The project	t parcel is not located in such	an area.	-	·	
Source: Federal Emerg October 16, 2012.	ency Management Agency Flo	ood Insurance R	ate Map 06081	C0303E, Effect	ive
	existing 100-year flood ictures that would impede or ws?				х
Discussion: The project	t parcel is not located in such	an area.			
Source: Federal Emerg October 16, 2012.	ency Management Agency Flo	od Insurance R	ate Map 06081	C0304E, Effect	ive
risk of loss, injur	or structures to a significant y or death involving flooding, g as a result of the failure of				X
Discussion: The project	t parcel is not located in a dam	n failure inundat	ion area.		
Source: San Mateo Cou	unty General Plan Hazards Ma	p.			
8.I. Inundation by se	iche, tsunami, or mudflow?				x
Discussion: The projec	t parcel is not located in such a	an area.			
Source: San Mateo Cou	unty General Plan Hazards Ma	p.			

9.	HYDROLOGY AND WATER QUALITY. Would	d the project:			
		Potentially Significant Impacts	Significant Unless Mitigated	Less Than Significant Impact	No Impact
9.a.	Violate any water quality standards or waste discharge requirements (consider water quality parameters such as temperature, dissolved oxygen, turbidity and other typical stormwater pollutants (e.g., heavy metals, pathogens, petroleum derivatives, synthetic organics, sediment, nutrients, oxygen- demanding substances, and trash))?			X	
Storm Develo minim (evapo runoff	 ssion: As mentioned previously, the project, as water Permit, will be required to mitigate stormwater permit (LID) standards to reduce stormwater run izing disturbed areas and impervious cover and to prating stormwater into the air directly or through close to its source. e: Project Proposal, San Mateo Countywide Water Project Proposal, San Mateo Proposal, San Mateo Proposal, San Mateo Proposal, San Mateo Proposal, Proposal,	ater discharge b hoff and mimic t hen infiltrating, plant transpirat	by incorporating he site's predev storing, detainir ion), and/or biot	Low Impact velopment hydro ng, evapotransp treating stormw	ology by viring
9.b.	Significantly deplete groundwater supplies or interfere significantly with groundwater recharge such that there would be a net deficit in aquifer volume or a lowering of the local groundwater table level (e.g., the production rate of pre-existing nearby wells would drop to a level which would not support existing land uses or planned uses for which permits have been granted)?				X
compa activiti	 ssion: The project site will be served by the Fair any. There is no expected impact to local ground es that would interfere with groundwater recharg e: Project Proposal. 	water supplies			
9.c.	Significantly alter the existing drainage pattern of the site or area, including through the alteration of the course of a stream or river, in a manner that would result in significant erosion or siltation on- or off-site?				x
County run-off	ssion: The project site is flat and does not conta requirements, will need to incorporate permane displaced by any new development. Complianc significant impacts to surrounding properties.	nt on-site storm	water treatmen	t measures to c	apture
Sourc	e: Project Proposal.				

9.d.	Significantly alter the existing drainage pattern of the site or area, including through the alteration of the course of a stream or river, or significantly increase the rate or amount of surface runoff in a manner that would result in flooding on- or off-site?			X	
constr (peak County	ssion: While the rezone and merger do not includuction of the parking lot will be required to include flow) and velocity is less than or equal to pre-develop Drainage policy. These measures will be require: Project Plans.	e measures to e velopment level	ensure that post s in accordance	-development r with the San N	
9.e.	Create or contribute runoff water that would exceed the capacity of existing or planned stormwater drainage systems or provide significant additional sources of polluted runoff?				Х
	ssion: See discussion under 9.d. above.e: Project Proposal.	I			
9.f.	Significantly degrade surface or groundwater water quality?				Х
	ssion: No degradation of surface or groundwatee: Project Proposal.	er water quality i	is expected with	the proposed	project.
9.g.	Result in increased impervious surfaces and associated increased runoff?			Х	
	ssion: See discussion under 9.d. above.e: Project Proposal.	1			

		Potentially Significant	Significant Unless	Less Than Significant	No
		Impacts	Mitigated	Impact	Impact
10.a.	Physically divide an established community?				х
	ssion: The proposed re-zoning and merger wound nding area and do not result in development that unity.				the

		1		1	
10.b.	Conflict with any applicable land use plan, policy or regulation of an agency with jurisdiction over the project (including, but not limited to, the general plan, specific plan, local coastal program, or zoning ordinance) adopted for the purpose of avoiding or mitigating an environmental effect?			X	
area. areas Amher proper adjace and ge	ssion: The proposed project is consistent with t The surrounding community contains both comm directly fronting on El Camino Real consist of con est Avenue consist of a mix of single-family and to ty's current zoning and general plan designation ent commercially zoned parcel fronting El Camino eneral plan designation would not result in any ac ing or mitigating an environmental impact.	nercial and two- mmercial retail wo-family reside would not allow Real to which	family residentian development and ential developm of for the uses of it will be merge	al development. Id the areas alo ent. However, to consistent with th d. The change	The ng he in zoning
Sourc	e: Project Proposal, San Mateo County General	Plan, and Zon	ing Regulations		
10.c.	Conflict with any applicable habitat conservation plan or natural community conservation plan?				Х
Discus	ssion: There is no known conservation plan that	t covers the pro	ject site.		
Sourc	e: San Mateo County General Plan.				
10.d.	Result in the congregating of more than 50 people on a regular basis?				х
than 50	ssion: The proposed project does not propose a D people on a regular basis. The parking lot wou I Camino for up to 20 vehicles during business h t open.	Id serve the exi	isting commerci	al office building	g at
Source	e: Project Proposal.				
10.e.	Result in the introduction of activities not currently found within the community?				Х
existing parking complia comme	ssion: The project proposal includes the constru- g commercial building. The current residential zo g as an allowed use. The current informal use of ance with existing zoning regulations for commer ercial uses are found throughout the surrounding e: Project Proposal.	oning designation the vacant particial parcels. B	on for the subject cel as parking w	ct parcel prohibi vill continue albe	ts eit under
10.f.	Serve to encourage off-site development of presently undeveloped areas or increase development intensity of already developed areas (examples include the introduction of new or expanded public utilities, new industry, commercial facilities or recreation activities)?				Х

Discussion: The project proposes the rezone and merger of a vacant parcel with the adjacent office building property. The parking lot will only serve the existing commercial building by providing parking to a use that otherwise has no on-site parking.

Source: Project Proposal.

10.g.	Create a significant new demand for housing?		Х
	nousing:		

Discussion: No. The project does not involve improvements that will create a significant new demand for housing.

Source: Project Proposal.

		Potentially Significant Impacts	Significant Unless Mitigated	Less Than Significant Impact	No Impact
11.a.	Result in the loss of availability of a known mineral resource that would be of value to the region or the residents of the State?				х
	ssion: None proposed. e: Project Proposal.				
11.b.	Result in the loss of availability of a locally important mineral resource recovery site delineated on a local general plan, specific				х

12.	NOISE. Would the project result in:					
		Potentially Significant Impacts	Significant Unless Mitigated	Less Than Significant Impact	No Impact	
12.a.	Exposure of persons to or generation of noise levels in excess of standards established in the local general plan or noise ordinance, or applicable standards of other agencies?		X			

Discussion: While the project will not generate noise, future project construction may do so. Therefore, during future project construction, excessive noise could be generated, particularly during grading and/or excavation activities. Mitigation Measure 4 as described below is proposed to reduce the construction noise impact to a less than significant level.

Once construction is complete, the project is not expected to generate significant amounts of noise.

Source: Project Proposal, San Mateo County Noise Ordinance.

Mitigation Measure 4: All grading and construction activities associated with the proposed project shall be limited to 7:00 a.m. to 6:00 p.m., Monday through Friday, and 9:00 a.m. to 5:00 p.m. on Saturday. Construction activities will be prohibited on Sunday and any nationally observed holiday. Noise levels produced by construction activities shall not exceed the 80-dBA level at any one moment.

12.b.	Exposure of persons to or generation of excessive ground-borne vibration or ground-borne noise levels?				х
Discus	ssion: None proposed.	·	·		
Source	e: Project Proposal, Project Location.			n	
12.c.	A significant permanent increase in ambient noise levels in the project vicinity above levels existing without the project?				х
Discus	ssion: None proposed.				
Source	e: Project Plans.				
12.d.	A significant temporary or periodic increase in ambient noise levels in the project vicinity above levels existing without the project?			х	
Howeve in any a	sion: A temporary increase in ambient noise le er, due to the project scope, this is expected to b additional ambient noise. e: Project Proposal, San Mateo County Noise O	be limited. Post			
12.e.	For a project located within an airport land use plan or, where such a plan has not been adopted, within 2 miles of a public airport or public use airport, exposure to people residing or working in the project area to excessive noise levels?				X
Discus	sion: The project site is not located in such an	area.			
Source	Project Proposal, Project Location.				
12.f.	For a project within the vicinity of a private airstrip, exposure to people residing or working in the project area to excessive noise levels?				х
	sion: The project site is not located within the v Project Location.	icinity of a priva	ate airstrip.		

		Potentially Significant Impacts	Significant Unless Mitigated	Less Than Significant Impact	No Impact
13.a.	Induce significant population growth in an area, either directly (for example, by proposing new homes and businesses) or indirectly (for example, through extension of roads or other infrastructure)?				х
with ar necess	 ssion: The project proposal for a 20 vehicle part n existing commercial building, will not induce sig sary to serve the site will occur within the subject e: Project Proposal. 	nificant populat	ion growth. An	y improvements	5
with ar necess	n existing commercial building, will not induce sig sary to serve the site will occur within the subject	nificant populat	ion growth. An	y improvements	5

14. **PUBLIC SERVICES**. Would the project result in significant adverse physical impacts associated with the provision of new or physically altered government facilities, the need for new or physically altered governmental facilities, the construction of which could cause significant environmental impacts, in order to maintain acceptable service ratios, response times or other performance objectives for any of the public services:

		Potentially Significant Impacts	Significant Unless Mitigated	Less Than Significant Impact	No Impact
14.a.	Fire protection?				х
14.b.	Police protection?				х
14.c.	Schools?				х
14.d.	Parks?				х
14.e.	Other public facilities or utilities (e.g., hospitals, or electrical/natural gas supply systems)?				х

Discussion: The project would not trigger the need for any new or altered government facilities. **Source:** Project Proposal.

		Potentially Significant Impacts	Significant Unless Mitigated	Less Than Significant Impact	No Impact
15.a.	Increase the use of existing neighborhood or regional parks or other recreational facilities such that significant physical deterioration of				Х
	the facility would occur or be accelerated?				
All of th undeve increas		tely on the subjection on the subjection of a small	ect parcel. Give I parking lot, the	en that the proje ere is not a sign	ct site is ificant

16.	TRANSPORTATION/TRAFFIC. Would the project:						
		Potentially Significant Impacts	Significant Unless Mitigated	Less Than Significant Impact	No Impact		
16.a.	Conflict with an applicable plan, ordinance or policy establishing measures of effectiveness for the performance of the circulation system, taking into account all modes of transportation including mass transit and non-motorized travel and relevant components of the circulation system, including, but not limited to, intersections, streets, highways and freeways, pedestrian and bicycle paths, and mass transit?				X		

Discussion: As discussed previously, the project site is located within a highly urbanized area. El Camino Real is part of State Route 82 which is part of the California Freeway and Expressway System and consists of two lanes in both directions. The project would result in an increase of 20 off-street parking spaces. There is no expectation that given the current level of traffic that El Camino Real carries, the addition of this small number of vehicles would result in or significantly impact the roadway. Given the urbanized nature of the area,

all the necessary utilities are existing so that when constru- occur completely on the vacant parcel. The project does adversely impact any plan, ordinance, or policy which esta performance of the circulation system.	s not involve a level of development that would
Source: Project Location.	
16.b. Conflict with an applicable congestion management program, including, but not limited to, level of service standards and travel demand measures, or other standards established by the County congestion management agency for designated roads or highways?	X
Discussion: No. See discussion under 16.a. above.	
Source: Project Location.	
16.c. Result in a change in air traffic patterns, including either an increase in traffic levels or a change in location that results in significant safety risks?	X
Discussion: None proposed.	
Source: Project Proposal, Project Location.	
16.d. Significantly increase hazards to a design feature (e.g., sharp curves or dangerous intersections) or incompatible uses (e.g., farm equipment)?	×
Discussion: None proposed.	
Source: Project Proposal.	
16.e. Result in inadequate emergency access?	X
Discussion: Given the urbanized nature of the parcel and roadway, there is no reason to believe that future develops emergency access. Should future construction be propose and will be required to meet the current fire code for ingres Source: Project Proposal.	opment on the parcel would result in inadequate osed, the plans will be reviewed by the fire department
16.f. Conflict with adopted policies, plans, or programs regarding public transit, bicycle, or pedestrian facilities, or otherwise decrease the performance or safety of such facilities?	X
Discussion: No impacts. See discussion under 16.a. abo Source: Project Location.	bove.

16.g.	Cause noticeable increase in pedestrian traffic or a change in pedestrian patterns?				X
	ssion: The proposed project does not introduc laries. There is no expectation of significant incr				
		ease of chair	ge to pedestria	n patterns in the a	lea.
Sourc	e: Project Proposal.				
16.h.	Result in inadequate parking capacity?				x
curren	Result in inadequate parking capacity? ssion: No impact. The proposed project will in the proposed project will in the proposed providing 20 ercial building.				that

17.	UTILITIES AND SERVICE SYSTEMS. Would	the project:			
		Potentially Significant Impacts	Significant Unless Mitigated	Less Than Significant Impact	No Impact
17.a.	Exceed wastewater treatment requirements of the applicable Regional Water Quality Control Board?				×
propos project	ssion: The property is currently served by a mu ed project was sent to the Fair Oaks Sewer Dist e: Project Proposal, Project Location, San France	rict and a condi	tional approval	was provided to	o the
17.b.	Require or result in the construction of new water or wastewater treatment facilities or expansion of existing facilities, the con- struction of which could cause significant environmental effects?				Х
supply	ssion: The proposed project would not require a is adequate for on-site landscaping for future pae: Project Proposal, Fair Oaks Sewer District, C	arking lot constru	uction.		ig water
17.c.	Require or result in the construction of new stormwater drainage facilities or expansion of existing facilities, the construction of which could cause significant environmental effects?				X
alterati minor ii	sion: Development of the site will require new ons. However, these measures are standard rea n nature. There are no significant environmenta e: Project Proposal.	quirements for a	any developmen	nt and would be	relatively

17.d.	Have sufficient water supplies available to serve the project from existing entitlements and resources, or are new or expanded entitlements needed?				X
Servic	ssion: As mentioned previously, the subject pa e Company was provided the opportunity to revi ninor comments regarding the proposal. There is	ew and cond	tion the propose	ed project and s	
Sourc	e: Project Proposal, California Water Service C	ompany.			
17.e.	Result in a determination by the wastewater treatment provider which serves or may serve the project that it has adequate capacity to serve the project's projected demand in addition to the provider's existing commitments?				x
Discu	ssion: See discussion under 17.b above. No ir	npact.			
Sourc	e: Project Proposal, Project Location.				
17.f.	Be served by a landfill with insufficient permitted capacity to accommodate the project's solid waste disposal needs?				X
the lan	ssion: The property receives municipal trash pindfill utilized has insufficient capacity to continue e: Project Proposal.		and there is no	indication at th	is time tha
17.g.	Comply with Federal, State, and local statutes and regulations related to solid waste?				X
expect and/or	 ssion: Given that the site is served by a municilitation that the use would result in waste productil local statutes and regulations. e: Project Proposal. 				
17.h.	Be sited, oriented, and/or designed to minimize energy consumption, including transportation energy; incorporate water conservation and solid waste reduction measures; and incorporate solar or other alternative energy sources?				X
-	ssion: The project proposes the construction of	a screened t	rash enclosure t	o serve the ad	

17.i.	Generate any demands that will cause a public facility or utility to reach or exceed its capacity?			X
Discu	ssion: No. See discussion of utility usage in 17	.ah. above.		
Sourc	ce: Project Proposal.			

18.	MANDATORY FINDINGS OF SIGNIFICANCE	MANDATORY FINDINGS OF SIGNIFICANCE.							
		Potentially Significant Impacts	Significant Unless Mitigated	Less Than Significant Impact	No Impaci				
18.a.	Does the project have the potential to degrade the quality of the environment, significantly reduce the habitat of a fish or wildlife species, cause a fish or wildlife population to drop below self-sustaining levels, threaten to eliminate a plant or animal community, reduce the number or restrict the range of a rare or endangered plant or animal or eliminate important examples of the major periods of California history or prehistory?				X				
	t site which is within a highly urbanized environm e: Project Proposal. Does the project have impacts that are	ent.		Х					
	individually limited, but cumulatively considerable? ("Cumulatively considerable" means that the incremental effects of a project are considerable when viewed in connection with the effects of past projects, the effects of other current projects, and the effects of probable future projects.)								
develo curren approv consid These	ssion: The project would change the zoning and opment on the site. As discussed previously, a 20 tily vacant subject parcel. The rezoning itself doe val while future construction does have the potential while future construction does have the potential impacts and mitig mitigation measures have been included in the p ture development on the subject property does not unity. With the implementation of these measure) vehicle off-stre s not have sign tial to create imp ation measures roject analysis ot result in signi	eet parking lot is ificant impacts pacts. Howeve s have been inc in order to prov ficant impacts t	s proposed for t associated with r, the preceding luded to addres ide protections o the surroundi	he its analysis s them. to ensure				

18.c.	Does the project have environmental effects which will cause significant adverse effects on human beings, either directly or indirectly?		Х
	ssion: See discussion of 8.a. and 8.b. above. e: Project Proposal.		

RESPONSIBLE AGENCIES. Check what agency has permit authority or other approval for the project.

AGENCY	YES	NO	TYPE OF APPROVAL
U.S. Army Corps of Engineers (CE)		X	
State Water Resources Control Board		X	
Regional Water Quality Control Board		X	
State Department of Public Health		X	
San Francisco Bay Conservation and Development Commission (BCDC)		х	
U.S. Environmental Protection Agency (EPA)		X	
County Airport Land Use Commission (ALUC)		Х	
CalTrans		х	
Bay Area Air Quality Management District		Х	
U.S. Fish and Wildlife Service		х	
Coastal Commission		х	
City		x	
Sewer/Water District:		Х	
Other			

MITIGATION MEASURES				
	Yes	No		
Mitigation measures have been proposed in project application.	X			
Other mitigation measures are needed.		Х		

Mitigation Measure 1: The applicant shall implement the following dust control measures during grading and construction activities:

- (1) Water all active construction and grading areas at least twice daily.
- (2) Cover all truck hauling soil, sand, and other loose materials or require all trucks to maintain at least two feet of freeboard.
- (3) Apply water two times daily, or apply (non-toxic) soil stabilizers on all unpaved access roads, parking areas, and staging areas at the project site.
- (4) Sweep streets daily (with water sweepers) if visible soil material is carried onto adjacent public streets/roads.
- (5) Enclose, cover, water twice daily or apply (non-toxic) soil binders to exposed stockpiles (dirt, sand, etc.).

Mitigation Measure 2: Prior to commencement of the project, the applicant shall submit to the Planning Department for review and approval an erosion and drainage control plan that shows how the transport and discharge of soil and pollutants from and within the project site shall be minimized. The plan shall be designed to minimize potential sources of sediment, control the amount of runoff and its ability to carry sediment by diverting incoming flows and impeding internally generated flows, and retain sediment that is picked up on the project site through the use of sediment-capturing devices. The plan shall also limit application, generation, and migration of toxic substances, ensure the proper storage and disposal of toxic materials, and apply nutrients at rates necessary to establish and maintain vegetation without causing significant nutrient runoff to surface waters. Said plan shall adhere to the San Mateo County Wide Stormwater Pollution Prevention Program "General Construction and Site Supervision Guidelines," including:

- (1) Sequence construction to install sediment-capturing devices first, followed by runoff control measures and runoff conveyances. No construction activities shall begin until after all proposed measures are in place.
- (2) Minimize the area of bare soil exposed at one time (phased grading).
- (3) Clear only areas essential for project activities.
- (4) Within five days of clearing or inactivity, stabilize bare soils through either non-vegetative BMPs, such as mulching, or vegetative erosion control methods such as seeding. Vegetative erosion control shall be established within two weeks of seeding/planting.
- (5) Project site entrances shall be stabilized immediately after grading and frequently maintained to prevent erosion and control dust.
- (6) Control wind-born dust through the installation of wind barriers such as hay bales and/or sprinkling.
- (7) Soil and/or other construction-related materials stockpiled on-site shall be placed a minimum of 200 feet from all wetlands and drain courses. Stockpiled soils shall be covered with tarps at all times of the year.

- (8) Intercept runoff above disturbed slopes and convey it to a permanent channel or storm drains by using earth dikes, perimeter dikes or swales, or diversions. Use check dams where appropriate.
- (9) Provide protection for runoff conveyance outlets by reducing flow velocity and dissipating flow energy.
- (10) Install storm drain inlet protection that traps sediment before it enters any adjacent storm sewer systems. This barrier shall consist of filter fabric, straw bales, gravel, or sand bags.
- (11) Install sediment traps/basins at outlets of diversions, channels, slope drains, or other runoff conveyances that discharge sediment-laden water. Sediment traps/basins shall be cleaned out when 50% full (by volume).
- (12) Use silt fence and/or vegetated filter strips to trap sediment contained in sheet flow. The maximum drainage area to the fence should be 0.5 acres or less per 100 feet of fence. Silt fences shall be inspected regularly and sediment removed when it reaches 1/3 the fence height. Vegetated filter strips should have relatively flat slopes and be vegetated with erosion-resistant species.
- (13) Utilize coir fabric/netting on sloped graded areas to provide a reduction in water velocity, erosive areas, habitat protection, and topsoil stabilization.
- (14) Throughout the construction period, the applicant shall conduct regular inspections of the condition and operational status of all structural BMPs required by the approved Erosion Control Plan.

Mitigation Measure 3: The applicant shall implement the following basic construction measures at all times:

- (1) Idling times shall be minimized either by shutting equipment off when not in use or reducing the maximum idling time to 5 minutes (as required by the California Airborne Toxic Control Measure Title13, Section 2485 of California Code of Regulations [CCR]). Clear signage shall be provided for construction workers at all access points.
- (2) All construction equipment shall be maintained and properly tuned in accordance with manufacturer's specifications. All equipment shall be checked by a certified visible emissions evaluator.
- (3) Post a publicly visible sign with the telephone number and person to contact at the lead agency regarding dust complaints. This person, or his/her designee, shall respond and take corrective action within 48 hours. The Air District's phone number shall also be visible to ensure compliance with applicable regulations.

Mitigation Measure 4: All grading and construction activities associated with the proposed project shall be limited to 7:00 a.m. to 6:00 p.m., Monday through Friday, and 9:00 a.m. to 5:00 p.m. on Saturday. Construction activities will be prohibited on Sunday and any nationally observed holiday. Noise levels produced by construction activities shall not exceed the 80-dBA level at any one moment.

DETERMINATION (to be completed by the Lead Agency).

On the basis of this initial evaluation:

I find the proposed project COULD NOT have a significant effect on the environment, and a NEGATIVE DECLARATION will be prepared by the Planning Department.

I find that although the proposed project could have a significant effect on the environment, there WILL NOT be a significant effect in this case because of the mitigation measures in the discussion have been included as part of the proposed project. A NEGATIVE DECLARATION will be prepared.

Х

I find that the proposed project MAY have a significant effect on the environment, and an ENVIRONMENTAL IMPACT REPORT is required.

08-15-2016


(Signature) anne


Date


(Title)


BRA; jlh - BRAAA0437 WJH.DOCX Initial Study Checklist 10.17.2013.docx












EXISTING BUILDING IMPROVEMENTS 3295 EL CAMINO BUILDING IMPROVEMENTS 249 201 Avenue New York, MY 10016 7 646 741 0340 rentheorichildrich com

tuniter Runut, Sube 530 ten Francisco, CA 54704 7.415 3A6 9890

10






RENDERING 1 3295 EL CAMINO BUILDING IMPROVEMENTS

> MARTINICOVIC MILFORD ARCHITECTS



MARTINKOVIC MILFORD ARCHITECTS

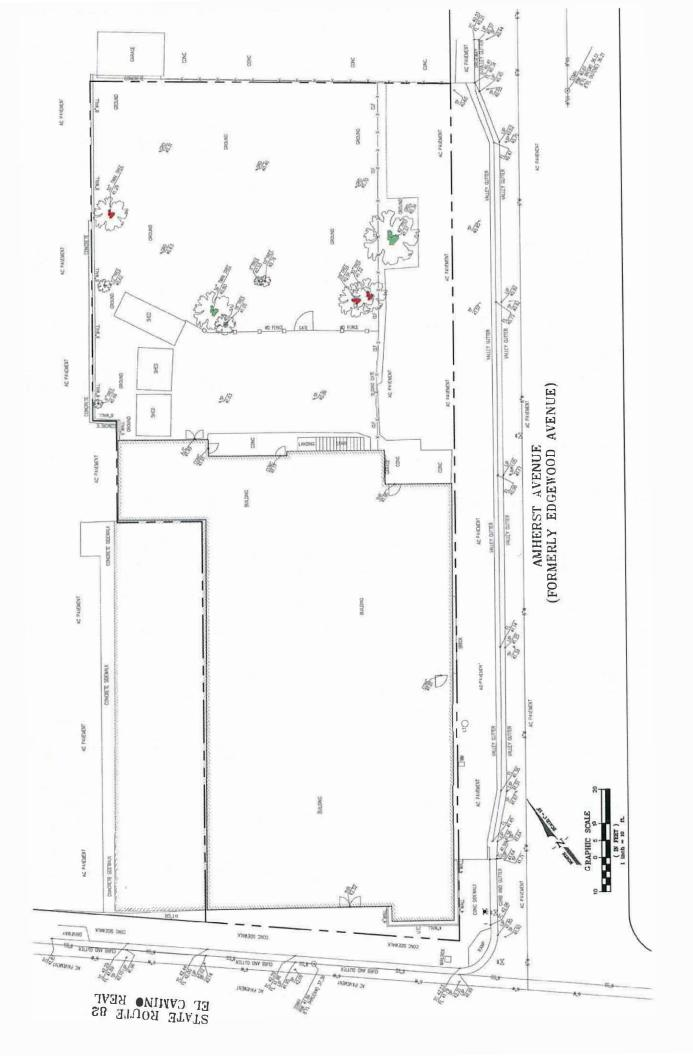


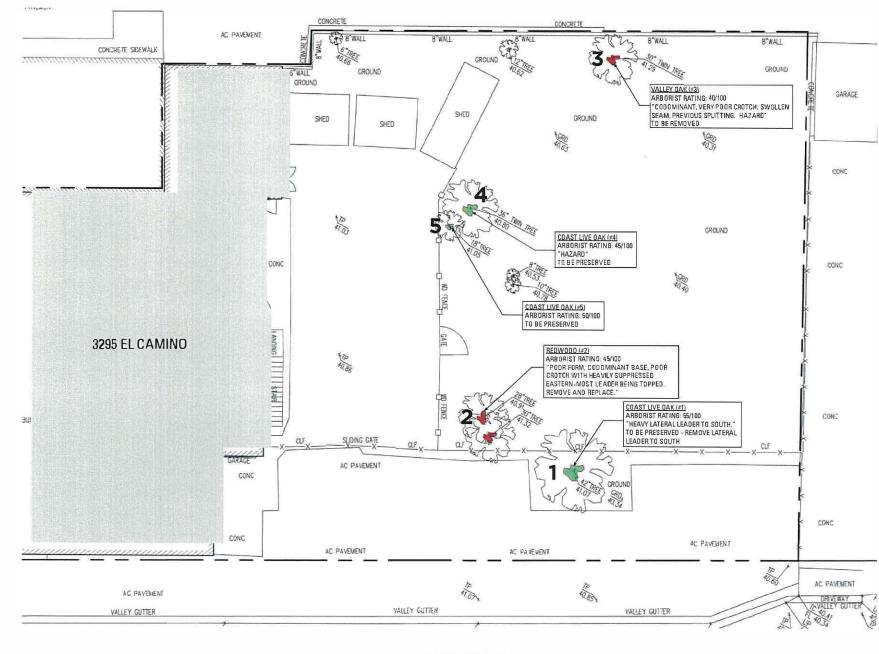


3295 EL CAMINO BUILDING IMPROVEMENTS

Mar Tok, NY 100% New York, NY 100% T 645 741 0541

VOT Montummery Street, Suce 650 San Prandsco. CA 54104 T 415 546 9890





AMHERST AVENUE


101 Mantgomery Street, Suite 650 San Francisco, CA 94104 T 415 346 9990



SITE SURVEY 3295 EL CAMINO BUILDING IMPROVEMENTS









San Mateo County Planning Commission Meeting

Owner/Applicant:

Attachment:

File Numbers:

COUNTY OF **SAN MATEO** PLANNING AND BUILDING

March 7, 2016

County Government Center 455 County Center, 2nd Floor Redwood City, CA 94063 650-363-4161 T 650-363-4849 F www.planning.smcgov.org

ATTACHMENT: G

Ken Brogno Martinkovic Milford Architects 101 Montgomery Street, Suite 650 San Francisco, CA 94104

Dear Mr. Brogno:

SUBJECT: Summary of comments and questions received at a public workshop held during the January 28, 2016, North Fair Oaks Community Council meeting, regarding a proposal to: (1) amend the General Plan Map and land use designation of a 10,700 sq. ft. parcel (APN 060-281-210) from Multi-Family Residential to Commercial Mixed-Use; (2) rezone the parcel, currently zoned Two-Family Residential District/5,000 sq. ft. minimum parcel size (R-2/S-50) to General Commercial District/5,000 sq. ft. minimum parcel size (C-2/S-1); and (3) merge the 10,700 sq. ft. parcel with the adjacent 11,996 sq. ft. parcel (APN 060-281-220) which is zoned C-2/S-1, creating a 22,696 sq. ft. parcel, located in the unincorporated North Fair Oaks area of San Mateo County.

County File Number: PLN 2015-00512

Thank you for your participation in the public workshop. The information and comments exchanged were necessary to understand the concerns from the community as the project application moves forward. The purpose of this letter is to summarize the comments received for the Pre-Application (PRE 2015-00058) at the workshop and to convey comments received from reviewing agencies.

At the meeting, you described a tentative proposal for the general plan amendment and rezoning described in the subject line of this letter. The amendment and rezoning would allow for the 10,700 sq. ft. lot to the east of the property containing an existing commercial building to share the same C-2/S-1 zoning and allow a parcel merger to occur.

You also stated at the meeting that plans for tenant improvements to convert the building use from retail to office use were submitted to the Planning and Building Department and that review of the plans is currently in process. The Current Planning Section has reviewed and approved the tenant improvements in advance of the subject proposal moving forward, as the proposed use is allowed under the current zoning and General Plan land use designation.

The existing, unauthorized parking lot which served the now defunct retail use is not allowed on residentially zoned property. The proposal would allow the parcel to be authorized for use as a



parking lot to serve the proposed office use. Preliminary parking lot plans depict 24, 8.5' x 18' parking spaces.

The parcel has insufficient parking for the proposed office space, which could require up to 65 spaces depending on building configuration; however, the conversion is permissible as per Section 6118(e) of the San Mateo County Zoning Regulations with regard to a Change in Use - Additions and Enlargement, which states:

Whenever in any building there is a change in use, or increase in floor area, or in the number of employees or other unit measurements specified hereinafter to indicate the number of required off-street parking spaces and such change or increase creates a need for an increase of more than ten (10) percent in the number of off-street parking spaces as determined by the tables in this Chapter, additional off-street parking spaces 3.3 shall be ... however, that in case a change in use creates a need for an increase of less than five (5) off-street parking spaces, no additional parking facilities shall be required.

The parking required by the retail use in the C-2 Zoning District is one space for every 160 square feet. The parking required for any office use is one space for every 200 square feet. Currently, there are approximately five parking spaces provided, where one is required for 200 sq. ft. of retail use. The proposed 10,877 sq. ft. of office use requires approximately 65 parking spaces. The proposal does not enlarge the existing structure, therefore, since the parking ratio for the office use is less than the one for commercial uses, there is no increase in the number of required parking spaces; therefore, there is no change required to address the non-conforming situation.

PUBLIC'S KEY COMMENTS AND RESPONSES

There were three major concerns expressed from the public at the workshop: (1) the loss of residentially-zoned property, (2) encroachment of commercial into residential areas, and (3) parking concerns for residents related to delivery trucks. The following is a detailed summary of the issues raised at the community meeting and comments from agencies. The Planning staff response is below each comment.

1. <u>Public Comment</u>: Commercial uses will encroach onto residential lands. The residentiallyzoned parcel is located across the street from two residential parcels (24 Amherst Avenue and 30 Amherst Avenue), and the current alignment of commercial zoning primarily includes properties fronting El Camino and does not include adjacent residentially-zoned areas.

<u>Staff Response</u>: The zoning along El Camino in the unincorporated North Fair Oaks area is primarily zoned C-1 or C-2 with the exception of a parcel zoned "Parking" and a parcel zoned as "Planned Unit Development" (PUD) to allow for a housing complex. In most cases, as with the subject parcel, the parcels to the east of these commercial parcels are zoned R-2 or R-3 for multi-family residential development. However, the subject parcel is unique in that it is directly bordered by residential development on one side and on the other sides by "C-2" and "Parking" zoning districts and Amherst Avenue. There is a large area zoned multiple-residential development (R-2/S-50) to the east of the subject parcel. The adjacent parcel to the east is developed with a single-family residence, but is located within the R-2/S-50 zoning district, for multi-family residential.

One of the subject parcels falls within an area governed by the newly adopted North Fair Oaks Community Plan (Community Plan). The Community Plan designates all parcels fronting El Camino with the exception of the rail corridor and the PUD property as Commercial Mixed-Use (CMU). The CMU land use designation will allow for higher density mixed-used development, with a height limit of 60 feet and a maximum of five stories. It will incentivize the integration of residential use in new projects. The proposed office building will be considered a conforming use as commercial and office uses are allowed under the CMU land use designation. The rezoning process, which implements the Community Plan, is still being refined through community input.

Under the Community Plan, the R-2 parcel is designated for multi-family residential use. One aspect of the proposal that will be evaluated by Planning staff is whether the rezoning and parcel merger is advantageous to the community and the overall implementation of the new North Fair Oaks Community Plan.

2. <u>Public Comment</u>: In the past, there have been numerous parking violations involving large delivery vehicles.

<u>Staff Response</u>: County records indicate past parking violations associated with the retail use (now closed). If the land designation and zoning change for the subject parcel was approved, the commercial area could be used to address the existing parking shortage for the use at 3295 El Camino Real.

3. <u>Public Comment</u>: The trees are a valuable asset to the community and they do not want to see them removed.

<u>Staff Response</u>: No tree removal is proposed under this Pre-Application or the pending building permit. Any future tree removal would be evaluated for consistency with the County's tree removal ordinance in review of any application which is submitted.

4. <u>Public Comment</u>: Public testimony included statements in opposition to residential areas being rezoned to commercial use; opposition to rezoning residential areas to create a parking lot; and concerns about potential negative impacts on the surrounding neighborhood.

<u>Staff Response</u>: The potential impacts of the project will be evaluated in the formal application for this project. As required by the California Environmental Quality Act, an environmental analysis will address potential environmental impacts and recommended mitigation measures. The environmental document will be available for review and comment at least 20 days prior to the public hearing of a planning application.

5. <u>Public Comment</u>: It is hard already to find parking in the area.

<u>Staff Response</u>: If a parking lot for the office building was constructed on the parcel for rezoning, additional off-street parking for the office use would be created. The proposed parking lot would have 24, 8.5' x 18' parking spaces. This number is less than the approximately 65, which would be required for the office use, but is more than the five or so currently afforded by the paved surface on the residentially zoned lot.

Ken Brogno

6. *Public Comment:* What is the parking ratio?

<u>Staff Response</u>: The parking ratio for office uses is one per 200 sq. ft., unless a parking exception is granted. As stated earlier in this letter, the property has a non-conforming parking situation, which may be maintained under the office building proposal.

The project application was reviewed by the Department of Public Works (DPW), the Menlo Park Fire Protection District, and the Planning and Building Department. DPW comments pertained to new areas of impervious surface which would be created by a new parking lot. The Menlo Park Fire Protection District offered only access comments for the proposal. The comments and conditions are listed below.

Planning Department Comments

General Plan Implications

The proposed general plan amendment and rezoning of APN 060-281-210 could support the goals of the North Fair Oaks Community Plan. The proposed amendment and rezoning could create a combined site of 22,696 square feet that would be more conducive to mixed use residential development and could create conditions to ensure protection of on-site trees as part of a future development project. Draft zoning regulations for the Commercial Mixed Use zone contemplate setbacks intended to protect adjacent parcels zoned for lower density multi-family housing. These measures could protect access to light and air for adjacent existing residential development while facilitating construction of much needed housing or compatible commercial use.

C3 Conditions

- 1. The applicant shall prepare a Stormwater Management Plan (SWMP) that includes, at a minimum, exhibit(s) showing drainage areas and location of Low Impact Development (LID) treatment measures; project watershed; total project site area and total area of land disturbed; total new and/or replaced impervious area; treatment measures and hydraulic sizing calculations; a listing of source control and site design measures to be implemented at the site; hydromodification management measures and calculations, if applicable; Natural Resources Conservation Service (NRCS) soil type; saturated hydraulic conductivity rate(s) at relevant locations or hydrologic soil type (A, B, C or D) and source of information; elevation of high seasonal groundwater table; a brief summary of how the project is complying with Provision C.3 of the Municipal Regional Permit (MRP); and detailed Maintenance Plan(s) for each site design, source control and treatment measure requiring maintenance.
- 2. Low Impact Development treatment measures to be shown on final improvement or grading plans shall not differ materially from the LID treatment measures presented on the project's Tentative Map, approved on (to be determined), without written approval from the Planning Department.
- 3. Project shall comply with all requirements of the Municipal Regional Stormwater NPDES Permit Provision C.3. Please refer to the San Mateo Countywide Water Pollution Prevention Program's (SMCWPPP) C.3 Stormwater Technical Guidance Manual for

assistance in implementing LID measures at the site: <u>http://www.flowstobay.org/newdevelopment</u>.

- 4. Treatment controls shall be designed and sized to treat runoff from the entire redevelopment project (including all existing, new, and/or replaced impervious areas) using flow or volume based sizing criteria specified in Provision C.3.d of the Municipal Regional Stormwater Permit.
- 5. Treatment controls shall be designed and sized to treat runoff from new and/or replaced impervious areas only.
- 6. Biotreatment measures (including bioretention areas, flow-through planters and non-proprietary tree well filters) shall be sized to treat runoff from 100% of the applicable drainage area (all impervious areas and applicable landscaped areas) using flow or volume based sizing criteria as described in the Provision C.3.d of the MRP, or using the simplified sizing method (4% rule of thumb), described in the C.3 Technical Guidance and based on the flow-based sizing criteria in Provision C.3.d.i.(2)(c).
- 7. Plant species used within the biotreatment measure area shall be consistent with Appendix A of the C.3 Technical Guidance.
- 8. Biotreatment soil mix for biotreatment measures shall have a minimum percolation rate of 5 inches per hour and a maximum percolation rate of 10 inches per hour, and shall be in conformance with Attachment L of the MRP, which is included in Appendix K of the C.3 Technical Guidance.
- 9. Design of biotreatment measures shall be consistent with technical guidance for the applicable type of biotreatment measure provided in Chapter 6 of the C.3 Technical Guidance.
- 10. Prior to the final of the building permit for the project, the property owner shall coordinate with the Project Planner to enter into an Operation and Maintenance Agreement (O&M Agreement) with the County (executed by the Community Development Director) to ensure long-term maintenance and servicing by the property owner of stormwater site design and treatment control measures according the approved Maintenance Plan(s), for the life of the project. The O&M Agreement shall provide County access to the property for inspection. The Maintenance Agreement(s) shall be recorded for the property.
- 11. Property owner shall be responsible for conducting all servicing and maintenance as described and required by the treatment measure(s) Maintenance Plan(s). Maintenance of all site design and treatment control measures shall be the owner's responsibility.
- 12. The property owner is responsible for submitting an Annual Report accompanied by a review fee to the County by December 31 of each year, as required by the O&M Agreement. The property owner is also responsible for the payment of an inspection fee for County inspections of the stormwater facility, conducted as required by the NPDES Municipal Regional Permit.

- 13. Approved Maintenance Plan(s) shall be kept on-site and made readily available to maintenance crews. Maintenance Plan(s) shall be strictly adhered to. Site access shall be granted to representatives of the County, the San Mateo County Mosquito and Vector Control District, and the Water Board, at any time, for the sole purpose of performing operation and maintenance inspections of the installed stormwater treatment systems. A statement to that effect shall be made a part of the Maintenance Agreement recorded for the property.
- 14. Property owner shall be required to pay for all County inspections of installed stormwater treatment systems as required by the Regional Water Quality Control Board or the County.

Department of Public Works Comments

- 15. Prior to the issuance of the building permit or planning permit (for Provision C3 Regulated Projects), the applicant shall have prepared, by a registered civil engineer, a drainage analysis of the proposed project and submit it to the Department of Public Works for review and approval. The drainage analysis shall consist of a written narrative and a plan. The flow of the stormwater onto, over, and off of the property shall be detailed on the plan and shall include adjacent lands as appropriate to clearly depict the pattern of flow. The analysis shall detail the measures necessary to certify adequate drainage. Post-development flows and velocities shall not exceed those that existed in the pre-developed state. Recommended measures shall be designed and included in the improvement plans and submitted to the Department of Public Works for review and approval.
- 16. Prior to the issuance of the building permit or planning permit (if applicable), the applicant shall submit a driveway "Plan and Profile," to the Department of Public Works, showing the driveway access to the parcel (garage slab) complying with County Standards for driveway slopes (not to exceed 20%) and to County Standards for driveways (at the property line) being the same elevation as the center of the access roadway. When appropriate, as determined by the Department of Public Works, this plan and profile shall be prepared from elevations and alignment shown on the roadway improvement plans. The driveway plan shall also include and show specific provisions and details for both the existing and the proposed drainage patterns and drainage facilities.
- 17. No proposed construction work within the County right-of-way shall begin until County requirements for the issuance of an encroachment permit, including review of the plans, have been met and an encroachment permit issued. Applicant shall contact a Department of Public Works Inspector 48 hours prior to commencing work in the right-ofway.
- 18. Prior to the issuance of the building permit, the applicant will be required to provide payment of "roadway mitigation fees" based on the square footage (assessable space) of the proposed building per Ordinance No. 3277.
- 19. The applicant shall submit to the project planner, for recordation, closure calculations, legal descriptions of the merged parcels. The project planner will review these descriptions and forward them to the County Surveyor for review and approval.

Menlo Park Fire Comments

20. Fire Apparatus Access requirements have been met: Fire Apparatus Access is to be provided through two points of access, on from El Camino Real, the second from Amherst Avenue. Access to the building is acceptable based on proposed design.

PROJECT NEXT STEPS

After the Pre-Application Workshop and consideration of the comments submitted, the applicant may submit a formal application for the general plan amendment and rezone. At the time of formal permit application, the Current Planning Section will require an environmental review process via an Initial Study to determine what impacts may occur due to the proposed development. If there are no impacts or those impacts can be mitigated, a Mitigated Negative Declaration will be written and circulated for public review and comment. The Planning and Building Department will again notify all property owners within 500 feet of the project prior to future hearings before the Planning Commission and Board of Supervisors.

If you have any questions regarding the proposal or the Pre-Application Workshop, please contact me at 650/363-1828, or by email <u>eadams@smcgov.org</u>.

Sincerely. . Érica Adams

Project Planner

EDA:fc - EDAAA0076_WFN.DOCX

cc: Owner North Fair Oaks Community Council Board of Supervisors Planning Commission Steve Monowitz Lisa Aozasa Joe LaClair Isolina Martinez Julian Cervantes Janet Davis Robert Carter Gerri Carter

ATTACHMENT: H

Recorded at the Request of, and When Recorded Return to: Bryan Albini, Project Planner Planning and Building Department 455 County Center, 2nd Floor Mail Drop PLN122 Redwood City, CA 94063 For Clerk Use Only

2017-028747 CONF 2:47 pm 03/31/17 NM Fee: 24.00 Count of pages 4 Recorded in Official Records County of San Mateo Mark Church

Assessor-County Clerk-Recorder

R 0 0 0 2 3 7 5 6 5

County of San Mateo Planning and Building Department

NOTICE OF MERGER

Planning File No. 2017-00131

Notice is hereby given that the real property described below and on Exhibit A attached hereto and made a part hereof has merged pursuant to Section 66499.20 3/4 of the Government Code and Section 7123 of the San Mateo County Subdivision Ordinance.

Property Description

PARCEL ONE and TWO (060-281-220)

Parcel One:

Lot 25 in "Block A", as shown on that certain map entitled "OAK GROVE PARK SAN MATEO COUNTY, CALIF.", filed in the office of the County Recorder of San Mateo County, State of California, on August 9, 1923 in Book 11 of Maps at page 47.

Parcel Two:

Portion of Lot 24 in "Block "A, as shown on that certain map entitled "OAK GROVE PARK SAN MATEO COUNTY, CALIF.", filed in the office of the County Recorder of San Mateo County, State of California, on August 9, 1923 in Book 11 of Maps at page 47, more particularly described as follows:

BEGINNING at the most Easterly corner of said Lot 24; thence running Southwesterly along the Southeasterly line of said Lot 29.50 feet; thence at right angles Northwesterly 25 feet; thence at right angles Northeasterly 29.50 feet to the Northeasterly line of said lot and thence Southeasterly along said line 25 feet to the point of beginning.

PARCEL THREE (060-281-210)

Portion of Lot 20 in "Block A", as shown on that certain map entitled ""OAK GROVE PARK SAN MATEO COUNTY, CALIF.", filed in the office of the County Recorder of San Mateo County, State of California, on August 9, 1923 in Book 11 of Maps at page 47, more particularly described as follows: BEGINNING at the point of intersection of the Northwesterly line of Amherst Avenue (formerly Edgewood) with the southwesterly line of Lot 20 in said Bloc "A", thence along said Southwesterly line Northwesterly 107 feet; thence Northeasterly and parallel line of Amherst Avenue, 100 feet to the Northeasterly line of said Lot 20; thence Southeasterly along said Northeasterly line, 107 feet to the Northwesterly line of Amherst Avenue; thence Southwesterly along said Northwesterly line of Amherst Avenue; 100 feet to the point of beginning.

This property is also identified as Assessor's Parcel Numbers: 060-281-210, 060-281-220

The above-described property now constitutes one (1) lot as shown on Exhibit A, attached.

According to public records, the above-described property is owned by:

DARRCK PEARL INVESTMENTS LLC 2000 Broadway Street, Suite 150 Redwood City, CA 94063

Signed:

Steve Monowitz Acting Community Development Director County of San Mateo

BRA:aow – BRABB0150_WAV.DOCX

Date:

FRM00088.DOCX (3/2/15) CDP FORM A-MRG-10 A notary public or other officer completing this certificate verifies only the identity of the individual who signed the document, to which this certificate is attached, and not the truthfulness, accuracy, or validity of that document.

)

)

State of California

County of San Mateo

On 03 31 2017


_____, before me, ______

a Notary Public, personally appeared STEVE MONOWITZ, who proved to me on the basis of satisfactory evidence to be the person whose name is subscribed to the within instrument and acknowledged to me that he executed the same in his authorized capacity, and that by his signature on the instrument the person, or the entity upon behalf of which the person acted, executed the instrument.

I certify under PENALTY OF PERJURY under the laws of the State of California that the foregoing paragraph is true and correct.

WITNESS my hand and official seal.

Signature



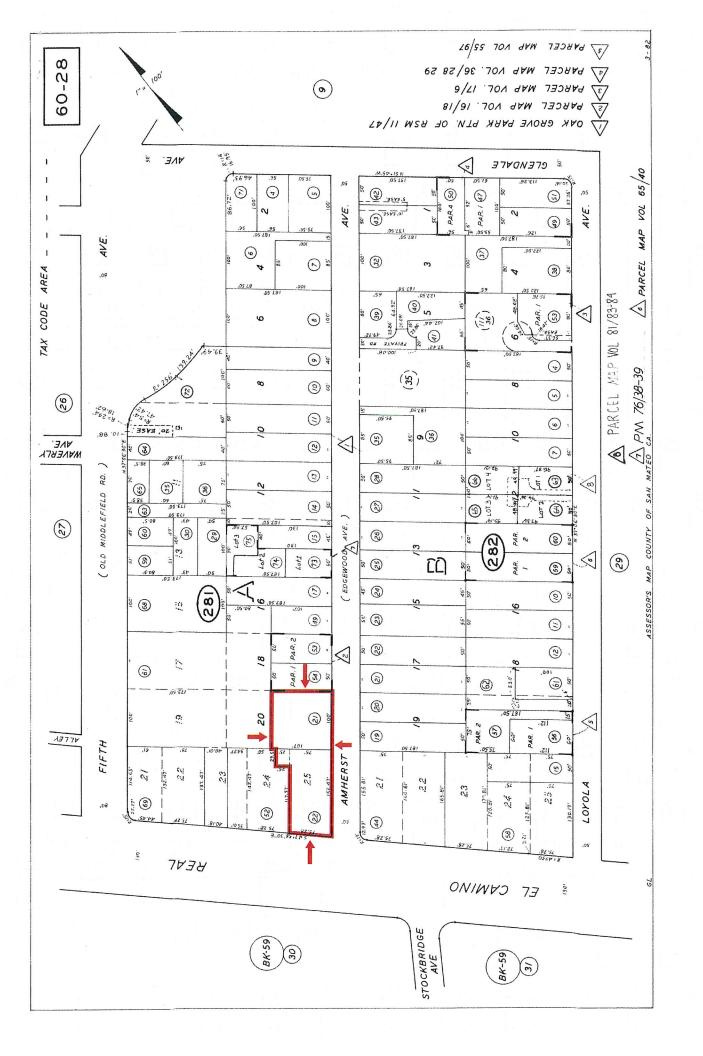


EXHIBIT A

County of San Mateo Assessor-County Clerk-Recorder Mark Church

555 County Center Redwood City, CA, 94063	
Finalization 2017021973 3/31/17 2:47 pm SMC Planning (ESA) 011 42	
Item Title	
1 NM Notice of Merger Document ID DOC# 2017-028747 Time Recorded 2:47 pm	Amount 44.00
Total	44.00
Payment Type	Amount
House Charge	44.00

THANK YOU PLEASE RETAIN THIS RECEIPT FOR YOUR RECORDS

ATTACHMENT: I

RESOLUTION NO. .

BOARD OF SUPERVISORS, COUNTY OF SAN MATEO, STATE OF CALIFORNIA

* * * * * *

RESOLUTION AMENDING THE SAN MATEO COUNTY GENERAL PLAN LAND USE MAP TO CHANGE THE LAND USE OF A PORTION OF ONE PARCEL FROM "MULTI-FAMILY RESIDENTIAL" TO "COMMERCIAL MIXED-USE," IN THE UNINCORPORATED NORTH FAIR OAKS AREA

RESOLVED, by the Board of Supervisors of the County of San Mateo, State of California, that

WHEREAS, on November 9, 2015, one landowner, Darcck Pearl Investments LLC, of two parcels located at 3295 El Camino Real (APNs 060-281-210 & 060-281-220), having been merged, in the unincorporated North Fair Oaks area of San Mateo County, submitted an application to rezone the subject parcel from "Two-Family Residential" to "General Commercial" and to change the County General Plan Land Use Designation from "Multi-Family Residential" to "Commercial Mixed-Use"; and

WHEREAS, on {DATE}, the Board of Supervisors at its public hearing considered whether or not to allow the change in land use of a portion of one parcel from "Multi-Family Residential" to "Commercial Mixed-Use"; and

WHEREAS, on May 24, 2017, the County Planning Commission at its public hearing considered the amendment described above and recommended that the Board adopt the amendment; and

WHEREAS, on {DATE}, the Board at its public hearing considered the

amendment described above and finds that re-designating the parcel is consistent with the applicable General Plan Policies and goals of the adopted North Fair Oaks Community Plan.

NOW, THEREFORE, IT IS HEREBY DETERMINED AND ORDERED by the

Board of Supervisors that the San Mateo County General Plan Land Use Map is amended to change the land use designation of a portion of the parcel located at 3295 El Camino Real (APNs 060-281-210 & 060-281-220) in the unincorporated North Fair Oaks area of San Mateo County from "Multi-Family Residential" to "Commercial Mixed-Use."

* * * * * *

ORDINANCE NO. . BOARD OF SUPERVISORS, COUNTY OF SAN MATEO, STATE OF CALIFORNIA

* * * * * *

AN ORDINANCE AMENDING CHAPTER 2 OF DIVISION VI OF THE SAN MATEO COUNTY ORDINANCE CODE (ZONING ANNEX) TO REVISE THE ZONING MAPS, APPENDIX A, TO CHANGE THE ZONING OF A PORTION OF ONE PARCEL FROM R-2/S-50 TO C-2/S-1, IN THE UNINCORPORATED NORTH FAIR OAKS AREA

The Board of Supervisors of the County of San Mateo, State of California,

ORDAINS as follows

SECTION 1. Section 6115 of Chapter 2 of Part One of Division VI of the San Mateo

County Ordinance Code (Zoning Maps), Appendix A, shall be amended to change the

zoning designation of a portion of one parcel located at 3295 El Camino Real

(Assessor's Parcel Number 060-281-210 and 060-281-220) from R-2/S-50 to C-2/S-1.

SECTION 2. This ordinance shall be effective thirty (30) days from the passage date

thereof.

* * * * * * * *